

# MINUTES ORDINARY COUNCIL MEETING

Wednesday, 11<sup>th</sup> December 2019 2.00 p.m.

Municipal Offices 85 Main Street, Kempton

# INDEX

1.	PRAYERS	4	
2.	ATTENDANCE4		
3.	APOLOGIES	4	
4.	MINUTES	5	
4. 4. 4.	Special Committees of Council Minutes	5 6 4 Act 1993)7	
5.	NOTIFICATION OF COUNCIL WORKSHOPS	8	
6.	COUNCILLORS - QUESTION TIME	9	
6.			
6.			
7.	DECLARATIONS OF PECUNIARY INTEREST	13	
8.	CONSIDERATION OF SUPPLEMENTARY ITEMS TO THE AGENDA	14	
9.	PUBLIC QUESTION TIME (2.30 P.M.)	15	
9.1	PERMISSION TO ADDRESS COUNCIL		
10.	MOTIONS OF WHICH NOTICE HAS BEEN GIVEN UNDER REGULATION	16 (5) OF THE	
	CAL GOVERNMENT (MEETING PROCEDURES) REGULATIONS 2015		
11.	COUNCIL ACTING AS A PLANNING AUTHORITY PURSUANT TO THE L PLANNING AND APPROVALS ACT 1993 AND COUNCIL'S STATUTORY		
	PLANNING SCHEME		
11.1	PLANNING SCHEME	19	
11.2	PLANNING SCHEME  DEVELOPMENT APPLICATIONS	1919	
11.2 11.3	PLANNING SCHEME  DEVELOPMENT APPLICATIONS	19191919	
11.2 11.3 11.4	PLANNING SCHEME  DEVELOPMENT APPLICATIONS  SUBDIVISIONS  MUNICIPAL SEAL (PLANNING AUTHORITY)  PLANNING (OTHER)	1919191919	
11.2 11.3 11.4 <b>12.</b>	PLANNING SCHEME  DEVELOPMENT APPLICATIONS  SUBDIVISIONS  MUNICIPAL SEAL (PLANNING AUTHORITY)  PLANNING (OTHER)  OPERATIONAL MATTERS ARISING (STRATEGIC THEME – INFRASTRI	191919191919 JCTURE)20	
11.2 11.3 11.4 <b>12.</b> 12.1	PLANNING SCHEME  DEVELOPMENT APPLICATIONS  SUBDIVISIONS  MUNICIPAL SEAL (PLANNING AUTHORITY)  PLANNING (OTHER)  OPERATIONAL MATTERS ARISING (STRATEGIC THEME – INFRASTRI  ROADS	191919191919 JCTURE)20	
11.2 11.3 11.4 <b>12.</b>	PLANNING SCHEME  DEVELOPMENT APPLICATIONS  SUBDIVISIONS  MUNICIPAL SEAL (PLANNING AUTHORITY)  PLANNING (OTHER)  OPERATIONAL MATTERS ARISING (STRATEGIC THEME – INFRASTRI  ROADS  BRIDGES	191919191919 JCTURE)2020	
11.2 11.3 11.4 <b>12.</b> 12.1 12.2 12.3 12.4	PLANNING SCHEME  DEVELOPMENT APPLICATIONS  SUBDIVISIONS  MUNICIPAL SEAL (PLANNING AUTHORITY)  PLANNING (OTHER)  OPERATIONAL MATTERS ARISING (STRATEGIC THEME – INFRASTRI  ROADS  BRIDGES  WALKWAYS, CYCLE WAYS AND TRAILS  LIGHTING	19191919191919 JCTURE)20202020	
11.2 11.3 11.4 <b>12.</b> 12.1 12.2 12.3 12.4 12.5	PLANNING SCHEME  DEVELOPMENT APPLICATIONS  SUBDIVISIONS  MUNICIPAL SEAL (PLANNING AUTHORITY)  PLANNING (OTHER)  OPERATIONAL MATTERS ARISING (STRATEGIC THEME – INFRASTRI  ROADS  BRIDGES  WALKWAYS, CYCLE WAYS AND TRAILS  LIGHTING  BUILDINGS	19191919191919 JCTURE)2020202020	
11.2 11.3 11.4 <b>12.</b> 12.1 12.2 12.3 12.4 12.5 12.6	PLANNING SCHEME  DEVELOPMENT APPLICATIONS  SUBDIVISIONS  MUNICIPAL SEAL (PLANNING AUTHORITY)  PLANNING (OTHER)  OPERATIONAL MATTERS ARISING (STRATEGIC THEME – INFRASTRI  ROADS  BRIDGES  WALKWAYS, CYCLE WAYS AND TRAILS  LIGHTING  BUILDINGS  SEWERS / WATER	191919191919 JCTURE)202020202020	
11.2 11.3 11.4 <b>12.</b> 12.1 12.2 12.3 12.4 12.5	PLANNING SCHEME  DEVELOPMENT APPLICATIONS SUBDIVISIONS MUNICIPAL SEAL (PLANNING AUTHORITY) PLANNING (OTHER)  OPERATIONAL MATTERS ARISING (STRATEGIC THEME – INFRASTRI ROADS BRIDGES WALKWAYS, CYCLE WAYS AND TRAILS LIGHTING BUILDINGS SEWERS / WATER DRAINAGE	191919191919 JCTURE)20202020202020	
11.2 11.3 11.4 <b>12.</b> 12.1 12.2 12.3 12.4 12.5 12.6 12.7	PLANNING SCHEME  DEVELOPMENT APPLICATIONS SUBDIVISIONS MUNICIPAL SEAL (PLANNING AUTHORITY) PLANNING (OTHER)  OPERATIONAL MATTERS ARISING (STRATEGIC THEME – INFRASTRI ROADS BRIDGES WALKWAYS, CYCLE WAYS AND TRAILS LIGHTING BUILDINGS SEWERS / WATER DRAINAGE WASTE INFORMATION, COMMUNICATION TECHNOLOGY	191919191919 JCTURE)20202020202020	
11.2 11.3 11.4 <b>12.</b> 12.1 12.2 12.3 12.4 12.5 12.6 12.7 12.8 12.9 12.10	PLANNING SCHEME  DEVELOPMENT APPLICATIONS SUBDIVISIONS MUNICIPAL SEAL (PLANNING AUTHORITY) PLANNING (OTHER)  OPERATIONAL MATTERS ARISING (STRATEGIC THEME – INFRASTRI ROADS BRIDGES WALKWAYS, CYCLE WAYS AND TRAILS LIGHTING BUILDINGS SEWERS / WATER DRAINAGE WASTE INFORMATION, COMMUNICATION TECHNOLOGY  O OFFICER REPORTS – INFRASTRUCTURE & WORKS	19191919191919 JCTURE)202020202020202121	
11.2 11.3 11.4 <b>12.</b> 12.1 12.2 12.3 12.4 12.5 12.6 12.7 12.8 12.9 12.10	PLANNING SCHEME  DEVELOPMENT APPLICATIONS SUBDIVISIONS MUNICIPAL SEAL (PLANNING AUTHORITY) PLANNING (OTHER)  OPERATIONAL MATTERS ARISING (STRATEGIC THEME – INFRASTRI ROADS BRIDGES WALKWAYS, CYCLE WAYS AND TRAILS LIGHTING BUILDINGS SEWERS / WATER DRAINAGE WASTE INFORMATION, COMMUNICATION TECHNOLOGY OFFICER REPORTS – INFRASTRUCTURE & WORKS 2.10.1 Manager – Infrastructure & Works Report	1919191919191919202020202020	
11.2 11.3 11.4 <b>12.</b> 12.1 12.2 12.3 12.4 12.5 12.6 12.7 12.8 12.9 12.10	PLANNING SCHEME  DEVELOPMENT APPLICATIONS SUBDIVISIONS MUNICIPAL SEAL (PLANNING AUTHORITY) PLANNING (OTHER)  OPERATIONAL MATTERS ARISING (STRATEGIC THEME – INFRASTRI ROADS BRIDGES WALKWAYS, CYCLE WAYS AND TRAILS LIGHTING BUILDINGS SEWERS / WATER DRAINAGE WASTE INFORMATION, COMMUNICATION TECHNOLOGY OFFICER REPORTS – INFRASTRUCTURE & WORKS 2.10.1 Manager – Infrastructure & Works Report  OPERATIONAL MATTERS ARISING (STRATEGIC THEME – GROWTH).	1919191919191920202020202021212122	
11.2 11.3 11.4 <b>12.</b> 12.1 12.2 12.3 12.4 12.5 12.6 12.7 12.8 12.9 12.10 <b>12</b>	PLANNING SCHEME  DEVELOPMENT APPLICATIONS SUBDIVISIONS MUNICIPAL SEAL (PLANNING AUTHORITY) PLANNING (OTHER)  OPERATIONAL MATTERS ARISING (STRATEGIC THEME – INFRASTRI ROADS BRIDGES WALKWAYS, CYCLE WAYS AND TRAILS LIGHTING BUILDINGS SEWERS / WATER DRAINAGE WASTE INFORMATION, COMMUNICATION TECHNOLOGY OFFICER REPORTS – INFRASTRUCTURE & WORKS 2.10.1 Manager – Infrastructure & Works Report  OPERATIONAL MATTERS ARISING (STRATEGIC THEME – GROWTH) RESIDENTIAL	19191919191919 JCTURE)20202020202020212121222224	
11.2 11.3 11.4 <b>12.</b> 12.1 12.2 12.3 12.4 12.5 12.6 12.7 12.8 12.9 12.10 12.10 13.	PLANNING SCHEME  DEVELOPMENT APPLICATIONS SUBDIVISIONS MUNICIPAL SEAL (PLANNING AUTHORITY) PLANNING (OTHER)  OPERATIONAL MATTERS ARISING (STRATEGIC THEME – INFRASTRI ROADS BRIDGES WALKWAYS, CYCLE WAYS AND TRAILS LIGHTING BUILDINGS SEWERS / WATER DRAINAGE WASTE INFORMATION, COMMUNICATION TECHNOLOGY OFFICER REPORTS – INFRASTRUCTURE & WORKS 2.10.1 Manager – Infrastructure & Works Report  OPERATIONAL MATTERS ARISING (STRATEGIC THEME – GROWTH) RESIDENTIAL TOURISM BUSINESS	191919191919 JCTURE)202020202020212121222424	
11.2 11.3 11.4 <b>12.</b> 12.1 12.2 12.3 12.4 12.5 12.6 12.7 12.8 12.9 12.10 12.10 12.10 13.1 13.1	PLANNING SCHEME  DEVELOPMENT APPLICATIONS SUBDIVISIONS MUNICIPAL SEAL (PLANNING AUTHORITY) PLANNING (OTHER)  OPERATIONAL MATTERS ARISING (STRATEGIC THEME – INFRASTRI ROADS BRIDGES WALKWAYS, CYCLE WAYS AND TRAILS LIGHTING BUILDINGS SEWERS / WATER DRAINAGE WASTE INFORMATION, COMMUNICATION TECHNOLOGY OFFICER REPORTS – INFRASTRUCTURE & WORKS 2.10.1 Manager – Infrastructure & Works Report.  OPERATIONAL MATTERS ARISING (STRATEGIC THEME – GROWTH) RESIDENTIAL TOURISM BUSINESS	191919191919 JCTURE)202020202020212121222424	
11.2 11.3 11.4 <b>12.</b> 12.1 12.2 12.3 12.4 12.5 12.6 12.7 12.8 12.9 12.1( 13.1 13.2 13.3 13.4 <b>14.</b>	PLANNING SCHEME  DEVELOPMENT APPLICATIONS SUBDIVISIONS MUNICIPAL SEAL (PLANNING AUTHORITY) PLANNING (OTHER)  OPERATIONAL MATTERS ARISING (STRATEGIC THEME – INFRASTRI ROADS BRIDGES WALKWAYS, CYCLE WAYS AND TRAILS LIGHTING BUILDINGS SEWERS / WATER DRAINAGE WASTE INFORMATION, COMMUNICATION TECHNOLOGY OFFICER REPORTS – INFRASTRUCTURE & WORKS 2.10.1 Manager – Infrastructure & Works Report  OPERATIONAL MATTERS ARISING (STRATEGIC THEME – GROWTH) RESIDENTIAL TOURISM BUSINESS. INDUSTRY OPERATIONAL MATTERS ARISING (STRATEGIC THEME –LANDSCAP	191919191919202020202020212121222424242424242425	
11.2 11.3 11.4 <b>12.</b> 12.1 12.2 12.3 12.4 12.5 12.6 12.7 12.8 12.9 12.10 <b>13.</b> 13.1 13.2 13.3 13.4	PLANNING SCHEME  DEVELOPMENT APPLICATIONS SUBDIVISIONS MUNICIPAL SEAL (PLANNING AUTHORITY) PLANNING (OTHER)  OPERATIONAL MATTERS ARISING (STRATEGIC THEME – INFRASTRI ROADS BRIDGES WALKWAYS, CYCLE WAYS AND TRAILS LIGHTING BUILDINGS SEWERS / WATER DRAINAGE WASTE INFORMATION, COMMUNICATION TECHNOLOGY OFFICER REPORTS – INFRASTRUCTURE & WORKS 2.10.1 Manager – Infrastructure & Works Report.  OPERATIONAL MATTERS ARISING (STRATEGIC THEME – GROWTH) RESIDENTIAL TOURISM BUSINESS INDUSTRY OPERATIONAL MATTERS ARISING (STRATEGIC THEME –LANDSCAP HERITAGE		

14.2		
14.3	Strategy CULTURAL	
14.4	REGULATORY (OTHER THAN PLANNING AUTHORITY AGENDA ITEMS)	
14.5	CLIMATE CHANGE	31
15.	OPERATIONAL MATTERS ARISING (STRATEGIC THEME – LIFESTYLE)	32
15.1	COMMUNITY HEALTH AND WELLBEING	32
15.2	Youth	32
15.3	SENIORS	
15.4	CHILDREN AND FAMILIES	-
15.5	VOLUNTEERS	
15.6	ACCESS	
15.7	PUBLIC HEALTH	
15.8	RECREATION	
15.9	ANIMALS	
15.10	EDUCATION	33
16.	OPERATIONAL MATTERS ARISING (STRATEGIC THEME - COMMUNITY)	34
16.1	CAPACITY	
16.1 16.1	2 Tunnack Streetscape Plan – Meeting with Tunnack Community Hall Representa	atives - held
40.0	3rd December 2019	
16.2 16.3	SAFETY CONSULTATION & COMMUNICATION	
17.	OPERATIONAL MATTERS ARISING (STRATEGIC THEME – ORGANISATION)	
17.1	IMPROVEMENT	
17.1 17.2	1 Mobile Food Vendors (Food Vans) – Policy Position – preliminary discussion Sustainability	
17.2		
17.2		
17.2		
17.2	·	
17.2		
17.2		
17.3	FINANCES	
17.3	1 Monthly Financial Statement (period ending 30 November 2019)	105
18.	MUNICIPAL SEAL	106
19.	CONSIDERATION OF SUPPLEMENTARY ITEMS TO THE AGENDA	107
19.1	National Redress Scheme For Instutional Child Sexual Abuse (National Redress S	Scheme) –
	Memorandum Of Understanding With The Tasmanian Government	107
20.	BUSINESS IN "CLOSED SESSION"	124
20.1	Closed Council Minutes - Confirmation	
20.2	Applications for Leave of Absence	
20.3	Property Matter - Kempton	
20.4	Tender – Woodsdale Road Bridge, over the Nutting Garden Rivulet, Bridge B3968	
21.	CLOSURE	126

# **OPEN COUNCIL MINUTES**

MINUTES OF AN ORDINARY MEETING OF THE SOUTHERN MIDLANDS COUNCIL HELD ON WEDNESDAY, 11<sup>TH</sup> DECEMBER 2019 AT THE MUNICIPAL OFFICES, 85 MAIN STREET, KEMPTON COMMENCING AT 2:00 P.M

# 1. PRAYERS

Clr K Dudgeon recited prayers on behalf of Revered Dennis Cousens who was unavailable.

# 2. ATTENDANCE

Mayor A Green, Deputy Mayor E Batt, Clr A Bantick, Clr A Bisdee OAM, Clr K Dudgeon, Clr R McDougall.

Mr T Kirkwood (General Manager), Mr A Benson (Deputy General Manager), Mr D Cundall (Manager, Development and Environmental Services), Mrs J Tyson (Senior Planning Officer), Miss E Lang (Executive Assistant).

# 3. APOLOGIES

Clr Don Fish

# **DECISION**

Moved by Clr R McDougall, seconded by Clr A Bisdee OAM

THAT the apology from Clr D Fish be accepted and leave of absence granted.

Councillor	Vote FOR	Vote AGAINST
Mayor A Green	√	
Deputy Mayor E Batt	√	
Clr A Bantick	√	
Clr A E Bisdee OAM	√	
Clr K Dudgeon	$\sqrt{}$	
Clr R McDougall	$\sqrt{}$	

### 4. MINUTES

### 4.1 ORDINARY COUNCIL MINUTES

The Minutes (Open Council Minutes) of the previous meeting of Council held on the 27<sup>th</sup> November 2019, as circulated, are submitted for confirmation.

### **DECISION**

Moved by Clr A Bisdee OAM, seconded by Clr R McDougall

THAT the Minutes (Open Council Minutes) of the previous meeting of Council held on the 27<sup>th</sup> November 2019, as circulated, be confirmed.

# **CARRIED**

Councillor	Vote FOR	Vote AGAINST
Mayor A Green	$\checkmark$	
Deputy Mayor E Batt	√	
Clr A Bantick	√	
Clr A E Bisdee OAM	√	
Clr K Dudgeon	√	
Clr R McDougall	√	

# 4.2 SPECIAL COMMITTEES OF COUNCIL MINUTES

# 4.2.1 SPECIAL COMMITTEES OF COUNCIL - RECEIPT OF MINUTES

The Minutes of the following Special Committee of Council, as circulated, are submitted for receipt:

- Minutes Lake Dulverton & Callington Park Committee 2<sup>nd</sup> December 2019.
- Minutes Kempton Streetscape Group 2<sup>nd</sup> December 2019.

# RECOMMENDATION

THAT the minutes of the above Special Committees of Council be received.

## **DECISION**

Moved by Clr K Dudgeon, seconded by Clr R McDougall

THAT the minutes of the above Special Committees of Council be received.

Councillor	Vote FOR	Vote AGAINST
Mayor A Green		
Deputy Mayor E Batt	<b>√</b>	
Clr A Bantick	<b>√</b>	
CIr A E Bisdee OAM	V	
Clr K Dudgeon	V	
Clr R McDougall	<b>√</b>	

# 4.2.2 SPECIAL COMMITTEES OF COUNCIL - ENDORSEMENT OF RECOMMENDATIONS

The recommendations contained within the minutes of the following Special Committee of Council are submitted for endorsement.

- Minutes Lake Dulverton & Callington Park Committee 2<sup>nd</sup> December 2019.
- Minutes Kempton Streetscape Group 2<sup>nd</sup> December 2019.

# **RECOMMENDATION**

THAT the recommendations contained within the minutes of the above Special Committees of Council be endorsed.

# **DECISION**

Moved by Deputy Mayor E Batt, seconded by Clr K Dudgeon

THAT the recommendations contained within the minutes of the above Special Committees of Council be endorsed.

Councillor	Vote FOR	Vote AGAINST
Mayor A Green	$\checkmark$	
Deputy Mayor E Batt	$\sqrt{}$	
Clr A Bantick	√	
CIr A E Bisdee OAM	$\sqrt{}$	
Clr K Dudgeon	<b>√</b>	
Clr R McDougall	√	

# 4.3 JOINT AUTHORITIES (ESTABLISHED UNDER DIVISION 4 OF THE LOCAL GOVERNMENT ACT 1993)

# 4.3.1 **JOINT AUTHORITIES - RECEIPT OF MINUTES**

The Minutes of the following Joint Authority Meetings, as circulated, are submitted for receipt:

- Southern Tasmanian Councils Authority Minutes Nil.
- Southern Tasmanian Councils Authority (Waste Strategy South) Nil.

# **DECISION NOT REQUIRED**

# 4.3.2 JOINT AUTHORITIES - RECEIPT OF REPORTS (ANNUAL & QUARTERLY)

Reports prepared by the following Joint Authorities, as circulated, are submitted for receipt:

Southern Tasmanian Councils Authority – Nil.

# **DECISION NOT REQUIRED**

# 5. NOTIFICATION OF COUNCIL WORKSHOPS

In accordance with the requirements of the *Local Government (Meeting Procedures)* Regulations 2015, the Agenda is to include details of any Council workshop held since the last meeting.

No workshops have been held since the last Ordinary Meeting.

# **RECOMMENDATION**

THAT the information be received.

# **DECISION**

Moved by Clr R McDougall, seconded by Clr K Dudgeon

THAT the information be received.

Councillor	Vote FOR	Vote AGAINST
Mayor A Green	$\checkmark$	
Deputy Mayor E Batt	$\checkmark$	
Clr A Bantick	√	
CIr A E Bisdee OAM	$\checkmark$	
Clr K Dudgeon	V	
Clr R McDougall	$\checkmark$	

# 6. COUNCILLORS – QUESTION TIME

# 6.1 QUESTIONS (ON NOTICE)

Regulation 30 of the *Local Government (Meeting Procedures) Regulations 2015* relates to Questions on notice. It states:

- (1) A councillor, at least 7 days before an ordinary council meeting or a council committee meeting, may give written notice to the general manager of a question in respect of which the councillor seeks an answer at that meeting.
- (2) An answer to a question on notice must be in writing.

**CIr Bantick** - At the previous meeting CIr Bantick requested a report detailing the number of rate-exempt properties as a result of being classified as a 'charitable organisation', and the value of rate exemptions provided.

The General Manager circulated a report at the meeting with a full listing of all rate exempted properties (by relevant classification according to the provisions of the Local Government Act 1993). It was indicated that the preparation of this report highlighted the need to review some properties.

### **DECISION**

Moved by CIr R McDougall, seconded by CIr K Dudgeon

### THAT the information be received.

Councillor	Vote FOR	Vote AGAINST
Mayor A Green	$\checkmark$	
Deputy Mayor E Batt	√	
Clr A Bantick	√	
CIr A E Bisdee OAM	√	
Clr K Dudgeon	√	
Clr R McDougall	√	

## 6.2 QUESTIONS WITHOUT NOTICE

Section 29 of the *Local Government (Meeting Procedures) Regulations 2015* relates to Questions without notice.

### It states:

#### "29. Questions without notice

- (1) A councillor at a meeting may ask a question without notice -
- (a) of the chairperson; or
- (b) through the chairperson, of -
- (i) another councillor; or
- (ii) the general manager.
- (2) In putting a question without notice at a meeting, a councillor must not –
- (a) offer an argument or opinion; or
- (b) draw any inferences or make any imputations except so far as may be necessary to explain the question.
- (3) The chairperson of a meeting must not permit any debate of a question without notice or its answer.
- (4) The chairperson, councillor or general manager who is asked a question without notice at a meeting may decline to answer the question.
- (5) The chairperson of a meeting may refuse to accept a question without notice if it does not relate to the activities of the council.
- (6) Questions without notice, and any answers to those questions, are not required to be recorded in the minutes of the meeting.
- (7) The chairperson of a meeting may require a councillor to put a question without notice in writing.

An opportunity was provided for Councillors to ask questions relating to Council business, previous Agenda items or issues of a general nature.

**Cir Dudgeon** – question regarding the 'Welcome to Oatlands' sign which is erected on the side of the Oatlands District Historical Society. Following placement of the Wool Press, representations have been made to have it relocated to a more visible position.

The Deputy General Manager advised that arrangements have already been made to relocate the sign.

**Cir Dudgeon** – question regarding a carpark on the side of the Oatlands District Historical Society on the Esplanade side of the building for volunteer/visitor parking.

The Deputy General Manager advised that he has spoken to the Manager Infrastructure and Works regarding this issue. The additional gravel area has been placed on hold pending completion of the Society's building extensions. The Deputy General Manager and Manager Infrastructure and Works will discuss directly with the Historical Society.

**Cir Dudgeon** – question from the MMPHC Community Advisory Committee meeting relating to the erection of a 40 klm per hour speed limit on Church Street, Oatlands in the vicinity of the hospital.

The General Manager advised that he has contacted the Department of State Growth on numerous occasions to request a road safety assessment. To date this has not been undertaken.

The Mayor requested that further contact be made with the Department to request an urgent assessment prior to erecting signs.

**CIr Dudgeon** – advised that following attendance at the two recent meetings of the MMPHC Community Advisory Community, members of that Committee have raised issues about the lack of Council support for the CAC/MMPHC.

Clr Bisdee disagreed with comments made by the CAC committee and noted that Council have always strongly supported and assisted the MMPHC with any funding endeavours.

**Cir McDougali** – question regarding the Kempton roadside stopover area and any progress on enforcing the 48 hour limit for stays.

Question taken on notice; noting that a member of the public will raise this during Public Question Time.

**Deputy Mayor Batt** – question regarding the number of persons complaining about Valuations following the last municipal revaluation and the number of errors identified?

The General Manager advised that he was aware of a couple of issues but believed they had been resolved. The Manager Corporate Services will be able to provide additional information if required.

**Deputy Mayor Batt** – question regarding angle parking at Oatlands.

The General Manager advised that this issue is one of the key assessments and outcomes of the Oatlands Structure Plan.

**Deputy Mayor Batt** – what line of communication do elected members have if there are any issues to raise with the Local Government Association of Tasmania (LGAT)?

The Mayor advised that elected members can correspond with LGAT directly.

#### **DECISION**

Moved by Clr K Dudgeon, seconded by Clr R McDougall

THAT the information be received.

Councillor	Vote FOR	Vote AGAINST
Mayor A Green	$\sqrt{}$	
Deputy Mayor E Batt	$\sqrt{}$	
Clr A Bantick	V	
CIr A E Bisdee OAM	$\sqrt{}$	
Clr K Dudgeon	V	
Clr R McDougall	V	

# 7. DECLARATIONS OF PECUNIARY INTEREST

In accordance with the requirements of Part 2 Regulation 8 of the *Local Government* (*Meeting Procedures*) Regulations 2015, the chairman of a meeting is to request Councillors to indicate whether they have, or are likely to have, a pecuniary interest in any item on the Agenda.

Accordingly, Councillors are requested to advise of a pecuniary interest they may have in respect to any matter on the agenda, or any supplementary item to the agenda, which Council has resolved to deal with, in accordance with Part 2 Regulation 8 (6) of the *Local Government (Meeting Procedures) Regulations 2015*.

# 8. CONSIDERATION OF SUPPLEMENTARY ITEMS TO THE AGENDA

In accordance with the requirements of Part 2 Regulation 8 (6) of the *Local Government* (Meeting Procedures) Regulations 2015, the Council, by absolute majority may decide at an ordinary meeting to deal with a matter that is not on the agenda if the General Manager has reported –

- (a) the reason it was not possible to include the matter on the agenda; and
- (b) that the matter is urgent; and
- (c) that advice has been provided under section 65 of the Act.

The General Manager reported that the following item needs to be included on the Agenda. The matter is urgent, and the necessary advice is provided where applicable:-

1. NATIONAL REDRESS SCHEME FOR INSTUTIONAL CHILD SEXUAL ABUSE (NATIONAL REDRESS SCHEME) – MEMORANDUM OF UNDERSTANDING WITH THE TASMANIAN GOVERNMENT

### RECOMMENDATION

THAT the Council resolve by absolute majority to deal with any supplementary items not appearing on the agenda, as reported by the General Manager in accordance with the provisions of the *Local Government (Meeting Procedures) Regulations 2015.* 

#### **DECISION**

Moved by Deputy Mayor E Batt, seconded by Clr A Bisdee OAM

THAT the Council resolve by absolute majority to deal with the above listed supplementary items not appearing on the agenda, as reported by the General Manager in accordance with the provisions of the *Local Government (Meeting Procedures) Regulations 2015*.

Councillor	Vote FOR	Vote AGAINST
Mayor A Green		
Deputy Mayor E Batt		
Clr A Bantick		
CIr A E Bisdee OAM		
Clr K Dudgeon		
Clr R McDougall	V	

# 9. PUBLIC QUESTION TIME (2.30 P.M.)

In accordance with the requirements of Part 2 Regulation 8 of the *Local Government* (Meeting Procedures) Regulations 2015, the agenda is to make provision for public question time.

In particular, Regulation 31 of the *Local Government (Meeting Procedures) Regulations* 2015 states:

- (1) Members of the public may give written notice to the General Manager 7 days before an ordinary meeting of Council of a question to be asked at the meeting.
- (2) The chairperson may -
- (a) address questions on notice submitted by members of the public; and
- (b) invite any member of the public present at an ordinary meeting to ask questions relating to the activities of the Council.
- (3) The chairperson at an ordinary meeting of a council must ensure that, if required, at least 15 minutes of that meeting is made available for questions by members of the public.
- (4) A question by any member of the public under this regulation and an answer to that question are not to be debated.
- (5) The chairperson may -
- (a) refuse to accept a question; or
- (b) require a question to be put on notice and in writing to be answered at a later meeting.
- (6) If the chairperson refuses to accept a question, the chairperson is to give reasons for doing so.

Councillors were advised that, at the time of issuing the Agenda, no questions on notice had been received from members of the public.

There were two (2) members of the public in attendance.

Mayor A O Green then invited questions from members of the public in attendance.

# MAREE LUCK - KEMPTON

Question regarding how long someone can stay in the stopover area in Kempton? Plus a request for a sign on the stopover area toilets to advise that public toilets are located elsewhere in Kempton. It was further noted that sometimes the noise can be excessive late at night.

The General Manager advised that a new system has been put in place over the past fortnight. Works staff have been monitoring and a notice has been placed on windscreens for those exceeding 48 hour stopovers and keeping record of vehicles.

It was also suggested that a sign advising no noise after 10 p.m. may be appropriate.

# 9.1 Permission to Address Council

Permission has been granted for the following person(s) to address Council:

# 10. MOTIONS OF WHICH NOTICE HAS BEEN GIVEN UNDER REGULATION 16 (5) OF THE LOCAL GOVERNMENT (MEETING PROCEDURES) REGULATIONS 2015

Deputy Mayor E Batt has submitted the following Notice of Motion:

### THAT:

- a) Council consider the merits of constructing a footpath along the eastern side of Louisa Street, Kempton extending from the corner of Old Huntinground Road and Louisa Street through to Elizabeth Court; and
- b) Assuming that there is 'in-principle' support, Council officers be requested to prepare a construction estimate which can be considered as part of a forward Capital Works Program.

# **Comments provided by Deputy Mayor E Batt:**

It is noted that the development plans for the Kempton Community Health Centre include improved access and the construction of a carpark. It seems to me that it would be a good time to run a footpath from there to link up with the current footpath that finishes at Elizabeth Court along the east side of Louisa St. This would give you a footpath around a block from Main Rd down Elizabeth St to Louisa St and the back of the school, and then up to the Main Road again, finishing opposite the new works on the Town Hall.

There are a number of kids going down that route to the school as it is and I suspect there will be a bit more foot traffic once the health centre gets up and running. I reckon the type of people needing the health centre services (if they are ambulant) would appreciate/need a footpath there. It would be a good spot (along the school oval /Louisa Street boundary) to plant a row of trees too, taking care to plant ones that won't interfere with the footpath in the long term, of course.

### **DECISION**

Moved by Deputy Mayor E Batt, seconded by Clr A Bisdee OAM

# **THAT**

- a) Council consider the merits of constructing a footpath (including tree plantings) along the eastern side of Louisa Street, Kempton – extending from the corner of Old Huntinground Road and Louisa Street through to Elizabeth Court; and
- b) Council officers be requested to prepare a construction estimate which can be considered as part of a forward Capital Works Program in 2020/21.

Councillor	Vote FOR	Vote AGAINST
Mayor A Green		
Deputy Mayor E Batt	√	
Clr A Bantick	√	
CIr A E Bisdee OAM	√	
Clr K Dudgeon	√	
Clr R McDougall	√	

# 11. COUNCIL ACTING AS A PLANNING AUTHORITY PURSUANT TO THE LAND USE PLANNING AND APPROVALS ACT 1993 AND COUNCIL'S STATUTORY LAND USE PLANNING SCHEME

Session of Council sitting as a Planning Authority pursuant to the Land Use Planning and Approvals Act 1993 and Council's statutory land use planning schemes.

11.1	DEVELOPMENT APPLICATIONS
Nil.	
<b>11.2</b> Nil.	SUBDIVISIONS
<b>11.3</b> Nil.	MUNICIPAL SEAL (Planning Authority)
<b>11.4</b> Nii	PLANNING (OTHER)

[THIS CONCLUDES THE SESSION OF COUNCIL ACTING AS A PLANNING AUTHORITY]

# 12. OPERATIONAL MATTERS ARISING (STRATEGIC THEME - INFRASTRUCTURE)

# 12.1 Roads

#### Strategic Plan Reference 1.1.1

Maintenance and improvement of the standard and safety of roads in the municipal area.

Nil.

# 12.2 Bridges

#### Strategic Plan Reference 1.2.1

Maintenance and improvement of the standard and safety of bridges in the municipality.

Nil.

# 12.3 Walkways, Cycle ways and Trails

### Strategic Plan Reference 1.3.1

Maintenance and improvement of the standard and safety of walkways, cycle ways and pedestrian areas to provide consistent accessibility.

Nil.

# 12.4 Lighting

# Strategic Plan Reference 1.4.1a & 1.4.1b

Ensure adequate lighting based on demonstrated need / Contestability of energy supply.

Nil.

# 12.5 Buildings

## Strategic Plan Reference 1.5.1

Maintenance and improvement of the standard and safety of public buildings in the municipality.

Nil.

### 12.6 Sewers / Water

#### Strategic Plan Reference(s) 1.6.1 & 1.6.2

Increase the capacity of access to reticulated sewerage services / Increase the capacity and ability to access water to satisfy development and Community to have access to reticulated water.

Nil.

# 12.7 Drainage

### Strategic Plan Reference 1.7.1

Maintenance and improvement of the town storm-water drainage systems.

#### 12.8 Waste

# Strategic Plan Reference 1.8.1

Maintenance and improvement of the provision of waste management services to the Community.

Nil.

#### Information, Communication Technology 12.9

Strategic Plan Reference 1.9.1
Improve access to modern communications infrastructure.

12.10 Officer Reports – Infrastructure & Works

12.10.1 MANAGER - INFRASTRUCTURE & WORKS REPORT

**Author:** MANAGER INFRASTRUCTURE & WORKS (JACK LYALL)

Date: 4 DECEMBER 2019

# **Roads Program**

Maintenance grading is currently being undertaken in the Colebrook area and other areas as required.

Roadside mowing is occurring in the Broadmarsh/Elderslie area and Glen Morey Road/Tunbridge area. It will then continue in the Bagdad area.

Hardings Road bridge (Brown Mountain area) has had a concrete pad poured in readiness for culvert units.

### **Town and General Maintenance**

Town and general maintenance is continuing in all other areas.

Fire Hazard Abatement Notices are currently being issued.

# **Waste Management Program**

Operating arrangements at the Waste Transfer Stations are working well.

# QUESTIONS WITHOUT NOTICE TO MANAGER, INFRASTRUCTURE & WORKS

Clr McDougall – advised that some sections of seal on Woodsdale Road are breaking away (vicinity of Campbells Road towards Football Ground). *To be inspected.*Clr Dudgeon – reminder regarding Traffic Counter being placed on Buckland Road during the Christmas/New Year period. *To be actioned.* 

#### RECOMMENDATION

THAT the Infrastructure & Works Report be received and the information noted.

### **DECISION**

Moved by Deputy Mayor E Batt, seconded by Clr K Dudgeon

THAT the Infrastructure & Works Report be received and the information noted.

Councillor	Vote FOR	Vote AGAINST
Mayor A Green		
Deputy Mayor E Batt	√	
Clr A Bantick	√	
CIr A E Bisdee OAM	√	
Clr K Dudgeon	√	
Clr R McDougall	√	

# 13. OPERATIONAL MATTERS ARISING (STRATEGIC THEME – GROWTH)

### 13.1 Residential

# Strategic Plan Reference 2.1.1

Increase the resident, rate-paying population in the municipality.

Nil.

# 13.2 Tourism

#### Strategic Plan Reference 2.2.1

Increase the number of tourists visiting and spending money in the municipality.

Nil.

### 13.3 Business

### Strategic Plan Reference 2.3.1a, 2.3.1b & 2.3.1c

Increase the number and diversity of businesses in the Southern Midlands / Increase employment within the municipality / Increase Council revenue to facilitate business and development activities (social enterprise).

Nil.

# 13.4 Industry

# Strategic Plan Reference 2.4.1 & 2.4.2

Retain and enhance the development of the rural sector as a key economic driver in the Southern Midlands / Increase access to irrigation water within the municipality.

# 14. OPERATIONAL MATTERS ARISING (STRATEGIC THEME - LANDSCAPES)

# 14.1 Heritage

# Strategic Plan Reference 3.1.1, 3.1.2 & 3.1.3

Maintenance and restoration of significant public heritage assets / Act as an advocate for heritage and provide support to heritage property owners / Investigate document, understand and promote the heritage values of the Southern Midlands.

### 14.2 Natural

### Strategic Plan Reference 3.2.1 & 3.2.2

Identify and protect areas that are of high conservation value / Encourage the adoption of best practice land care techniques.

## 14.2.1 NRM UNIT – GENERAL REPORT

Author: NRM PROGRAMS MANAGER (MARIA WEEDING)

Date: 3 DECEMBER 2019

### **ISSUE:**

Southern Midlands Landcare Unit Monthly Report.

### **DETAIL**

- A meeting of the Kempton Streetscape Group was held on Monday 2<sup>nd</sup> December 2019. There was no written feedback received as a result of the recent public consultation process regarding the proposed changes to the forecourt area of the Kempton Memorial Hall. The Lonicera hedge plants at the Council Chambers Kempton were planted last week by Helen Geard, Maria Weeding and Matthew Bryant. See minutes for other details.
- The concept plan for the Callington Park playground upgrade has been on display and on the Council website. The Lake Dulverton & Callington Park Management Committee held a meeting on the 2<sup>nd</sup> December 2019 and considered one written response from the public, and noted the facebook contact statistics. See minutes for details.
- The Weeds Officer Jen Milne has been busy updating the Southern Midlands Weeds Management Strategy 2017 and is seeking Council endorsement for the revised strategy 2019 edition. See separate report.

### RECOMMENDATION

THAT the Landcare Unit Report be received and the information noted.

### **DECISION**

Moved by Clr A Bisdee OAM, seconded by Clr R McDougall

# THAT the Landcare Unit Report be received and the information noted.

Councillor	Vote FOR	Vote AGAINST
Mayor A Green	<b>√</b>	
Deputy Mayor E Batt	V	
Clr A Bantick	√	
CIr A E Bisdee OAM	V	
Clr K Dudgeon	V	
Clr R McDougall	V	

# 14.2.2 NATURAL RESOURCE MANAGEMENT UNIT – UPDATED SOUTHERN MIDLANDS WEED MANAGEMENT STRATEGY

**Author:** WEEDS OFFICER (JENNIFER MILNE)

Date: 2 DECEMBER 2019

### Attachment:

Southern Midlands Weed Management Strategy 2020-2025 (DRAFT) (SMWMS Draft)

# **ISSUE**

- 1. To ensure council is working towards achievable, efficient weed control with a strategic and coordinated approach.
- 2. To seek endorsement of Council of the updated SMWMS 2020 2025 (Draft)

# **BACKGROUND**

The Southern Midlands Weed Management Strategy (SMWMS) was originally endorsed in 1999. It has been revised and updated since that time with the current version endorsed by the Southern Midlands Council on 22 November 2017 (agenda item 14.2.1).

Since the employment of a part time Weeds Officer in 2017 there has been a focus on collating existing data on weed distribution and collecting gaps in this data. There has been considerable work undertaken in weed control in the Southern Midlands since the development of the original SMWMS. The 2019 updates have been undertaken to address this progress, as well as make the prioritisation for weed control actions clearer to land managers, council staff and the general public. The updated weed data has been used to develop maps of priority weeds in the Southern Midlands which in turn assists the prioritisation for control of these weeds.

### **DETAIL**

The main changes or additions to the SMWMS are as follows:

- Change of front cover to reflect actions that are taking place in weed management
   instead of a focus on what weeds look like.
- Updated weed background information e.g. New incursions of Chilean needle grass.
- Update of examples or organisation roles and responsibilities (pg. 10).
- Action 4.1.9 Add weed data to the Natural Values Atlas to ensure up to date weed information available.
- Action 4.2.8 Ensure council programs are meeting legislative requirements for weed management - e.g. roadside slashing, spraying programs, fire abatements and information for Development Applications.
- Action 4.3.4 Continue to advocate for local priorities to be incorporated into management actions of land managers in Southern Midlands such as State roadsides, Parks and wildlife and Crown Land Services.
- Action 5.3.4 Encourage collaboration with neighbouring councils to manage priory weeds.

- Action 5.3.5 Work with State Growth and land managers adjacent to roadsides to enhance roadside weed management priorities.
- Appendix 1 Prioritisation of weed control in Southern Midlands. A list of what weeds are priority for control and the reasoning behind their classification
- Appendix 2 Southern Midlands Council Weed Management Actions 2020-2025.
- Appendix 3 rearranged to show Zone A and Zone B declared weeds in or recorded in SMC first, followed by entire list of declared weeds.
- Appendix 4 updated maps and addition of photos to assist with identification of the weed on the map page.
- Appendix 5 Photographs of all known weeds (declared) in SM.

**Human resource & Financial Implications –** No implications for additional funding or staffing for the updated SMWMS. The Weeds Officer position plays an integral role in overseeing progress of the SMWMS. The SMWMS identifies the need to actively look for financial opportunities and partnerships in order to undertake its objectives.

**Community Consultation & Public Relations Implications –** To be considered.

# Policy Implications - N/A

**Priority - Implementation Time Frame -** Having clearer priorities for weed management in the Southern Midlands will be useful for addressing any upcoming grant rounds for the State Governments Weed Action Fund currently being rolled out (2019 - 2021). It is expected to see announcement of grant funding in early 2020.

### RECOMMENDATION

### THAT:

- a) the information be received:
- b) the changes noted; and
- Council endorse the Southern Midlands Weeds Management Strategy 2020 -2025 (Draft).

#### **DECISION**

Moved by Clr R McDougall, seconded by Clr A Bisdee OAM

### **THAT**

- a) the information be received;
- b) the changes noted;
- c) Council endorse the Southern Midlands Weeds Management Strategy 2020 -2025 (Draft); and
- d) Council commend the Weeds Officer for work performed in this area and Council commit to considering additional resources for the program in 2020/2021 budget deliberations.

Councillor	Vote FOR	Vote AGAINST
Mayor A Green	V	
Deputy Mayor E Batt	<b>√</b>	
Clr A Bantick	√	
Clr A E Bisdee OAM	<b>√</b>	
Clr K Dudgeon	<b>√</b>	
Clr R McDougall	V	

# **DECISION**

Moved by Deputy Mayor E Batt, seconded by Clr K Dudgeon

THAT the meeting be adjourned at 3.00 p.m. to hold a Citizenship Ceremony for Mr Joseph Harris.

# **CARRIED**

Councillor	Vote FOR	Vote AGAINST
Mayor A Green		
Deputy Mayor E Batt	√	
Clr A Bantick	√	
Clr A E Bisdee OAM	√	
Clr K Dudgeon	√	
Clr R McDougall	√	

# **DECISION**

Moved by Deputy Mayor E Batt, seconded by Clr K Dudgeon

THAT the meeting be reconvened at 3.35 p.m.

Councillor	Vote FOR	Vote AGAINST
Mayor A Green	$\sqrt{}$	
Deputy Mayor E Batt	$\checkmark$	
Clr A Bantick	√	
CIr A E Bisdee OAM	√	
Clr K Dudgeon	√	
Clr R McDougall	<b>√</b>	

# 14.3 Cultural

# Strategic Plan Reference 3.3.1

Ensure that the cultural diversity of the Southern Midlands is maximised.

Nil.

# 14.4 Regulatory (Other than Planning Authority Agenda Items)

### Strategic Plan Reference 3.4.1

A regulatory environment that is supportive of and enables appropriate development.

Nil.

# 14.5 Climate Change

# Strategic Plan Reference 3.5.1

Implement strategies to address issues of climate change in relation to its impact on Councils corporate functions and on the Community.

# 15. OPERATIONAL MATTERS ARISING (STRATEGIC THEME – LIFESTYLE)

# 15.1 Community Health and Wellbeing

#### Strategic Plan Reference 4.1.1

Support and improve the independence, health and wellbeing of the Community.

Nil.

### 15.2 Youth

#### Strategic Plan Reference 4.2.1

Increase the retention of young people in the municipality.

Nil.

### 15.3 Seniors

### Strategic Plan Reference 4.3.1

Improve the ability of the seniors to stay in their communities.

Nil.

### 15.4 Children and Families

#### Strategic Plan Reference 4.4.1

Ensure that appropriate childcare services as well as other family related services are facilitated within the Community.

Nil.

# 15.5 Volunteers

#### Strategic Plan Reference 4.5.1

Encourage community members to volunteer.

Nil.

# 15.6 Access

# Strategic Plan Reference 4.6.1a & 4.6.1b

Continue to explore transport options for the Southern Midlands Community / Continue to meet the requirements of the Disability Discrimination Act (DDA).

Nil.

# 15.7 Public Health

### Strategic Plan Reference 4.7.1

Monitor and maintain a safe and healthy public environment.

# 15.8 Recreation

# Strategic Plan Reference 4.8.1

Provide a range of recreational activities and services that meet the reasonable needs of the Community.

Nil.

# 15.9 Animals

## Strategic Plan Reference 4.9.1

Create an environment where animals are treated with respect and do not create a nuisance for the Community.

Nil.

# 15.10 Education

# Strategic Plan Reference 4.10.1

Increase the educational and employment opportunities available within the Southern Midlands.

# 16. OPERATIONAL MATTERS ARISING (STRATEGIC THEME - COMMUNITY)

# 16.1 Capacity

#### Strategic Plan Reference 5.1.1 & 5.1.2

Build the capacity of the community to help itself and embrace the framework and strategies articulated through social inclusion to achieve sustainability / Maintain and strengthen communities in the Southern Midlands.

# 16.1.1 MELTON MOWBRAY COMMUNITY SUB COMMITTEE MEETING - 2ND DECEMBER 2019

**Author:** DEPUTY GENERAL MANAGER (ANDREW BENSON)

Date: 4 DECEMBER 2019

### **Enclosure:**

- 1. Meeting Notes Melton Mowbray Community Sub Committee Meeting 2<sup>nd</sup> December 2019
- 'Concept Options and Community Discussion for Proposed Public Open Space & Significant Elements in Melton Mowbray'
- 3. Comments from Barrie Paterson due to his inability to attend the meeting
- 4. Council Report and Notes from the previous meeting 14th January 2019

# **ISSUE**

To report on the outcomes of the Melton Mowbray Community Sub Committee Meeting held 2<sup>nd</sup> December 2019.

#### **BACKGROUND**

This meeting of the Sub Committee was convened on behalf of the Southern Midlands Council to discuss and address issues affecting the township of Melton Mowbray as a follow-up to the previous broader Community meeting.

### **DETAIL**

Refer to the attached Meeting Minutes, along with their attachments which are provided for information and endorsement of the proposed actions.

**Human Resources & Financial Implications –** Plan development stage by Council Officers.

**Community Consultation & Public Relations Implications –** this is progressing the details of the initial stage of consulting with the Melton Mowbray Community.

Policy Implications - N/A

Priority - Implementation Time Frame - N/A

# **RECOMMENDATION**

THAT the information be received and Council endorse the proposed actions to be taken on behalf of the Community.

# **DECISION**

Moved by Deputy Mayor E Batt, seconded by Clr A Bisdee OAM

THAT the information be received and Council endorse the proposed actions to be taken on behalf of the Community.

Councillor	Vote FOR	Vote AGAINST
Mayor A Green		
Deputy Mayor E Batt	√	
Clr A Bantick	√	
Clr A E Bisdee OAM	$\checkmark$	
Clr K Dudgeon	√	
Clr R McDougall	√	

#### **ENCLOSURE**

Agenda Item 16.1.1



# Minutes

# Melton Mowbray Community Sub Committee 2<sup>nd</sup> December 2019, 16.05hrs at the Melton Mowbray Hotel

#### Welcome & Introductions:

Deputy Mayor Edwin Batt welcomed the Sub Committee and asked Andrew Benson to table correspondence from Barrie Paterson, given Barrie is an apology and wished to have his views known prior to discussions being undertaken. The Sub Committee took time to read the document prior to moving on with the meeting.

#### 1. Attendance:

Name	Address	Contact Number
D/Mayor Edwin Batt	3452 Midland Highway	0400 009471
Mandy McKenzie	5 Blackwell Road	0406 340946
Lindsay Seabrook	Melton Mowbray Hotel	0419 334446
Clr Tony Bisdee OAM	3289 Midland Highway	0418 355158
Tim Kirkwood	Southern Midlands Council - GM	
Andrew Benson	Southern Midlands Council - DGM	Scribe
Brad Williams	Southern Midlands Council - MHP	
Sue Bisdee	Observer	

### 2. Apologies:

Barrie Paterson Jocelyn Tatnell

## 3. Previous Meeting Notes:

Consideration was given to the Notes from the previous meeting dated 14<sup>th</sup> January 2019, which were tabled at the meeting

It Was Resolved That the notes from the previous meeting were a true and accurate record of the meeting.

### 4. Discussion Items:

Andrew Benson tabled a series of slides titled 'Concept Options and Community Discussion for Proposed Public Open Space & Significant Elements in Melton Mowbray' seeking to maximise a design for Melton Mowbray (not necessarily only the Public Open Space) that is capable of encapsulating many of the elements that have impacted on the Village since the establishment of Melton Mowbray in the early 1800s. He said that the Concept Plan should be a strategic endeavour that is a 'blue print' of the Community expectations, which could be funded through grants as well as Council budgets in successive years. The slides are presented by way of providing a visual cue to elements of historical significance that can be drawn upon, to a lessor or to a greater extent in thinking through the overall Concept Plans for Melton Mowbray. For example a silhouette of a train could be placed alongside the railway siding shed on Highland Lakes Road.

It Was Resolved That the information be received and noted for future reference.

### 4.1 Park for the Sandstone Trough

Feedback on action required from inaugural meeting:

Revised concept plan to be prepared by a sub-group consisting of Deputy Mayor Edwin Batt, Councillor Tony Bisdee OAM, Mandy McKenzie, Jocelyn Tatnell and Barrie Paterson.

- 4.1a Discussion centred on the sandstone trough and the various locations that had been suggested,
  - I. adjacent of the front entrance of the Hotel
  - II. under the Avenue of Honour pine trees
  - III. on the northern side of Highland Lakes Road, on the McShane property
  - IV. in the location shown on the original Development Application design from early 2010 (as shown in Slide 3 'Concept Options and Community Discussion for Proposed Public Open Space & Significant Elements in Melton Mowbray'

There was considerable discussion in respect of this matter, as well as reference to Barrie Paterson notes that were tabled at the beginning of the meeting.

It Was Resolved That the sandstone horse trough be positioned in the land directly opposite the hotel on the land currently part of 'Woodlands' and to be transferred to Southern Midlands Council as Public Open Space.

4.1b There was considerable discussion concerning whether to have a roofed structure over the trough.

It Was Resolved That the sandstone horse trough would not have a roof structure over it.

4.1c There was discussion of the 'park' in general

It Was Resolved That the a revised design be prepared by Andrew Benson which includes,

### Minutes - Melton Mowbray Community Sub Committee on 2<sup>nd</sup> December 2019

- a building up of the base material to be less inclined as viewed from the road (currently it is 'falling away' towards the creek),
- II. sufficient area around the trough for horses to actually drink from the trough and also horse & carriages to be accommodated
- III. interpretation panel.
- IV. seating
- V. post and rail fencing along with a low hedge
- consideration of reducing the possible conflict between motor vehicles and the trough.

### 4.2 Landscaping / public gardening around the area of the junction

Feedback on action required from inaugural meeting:

Agreed to request the Department of State Growth to remove the sign and paint the 'Give Way' on the road surface at the junction.

The Department have installed the Give Way Sign, which looks rather inappropriate. They have advised that they will not be painting a sign on the road.

It Was Resolved That the information be received.

Landscaping / gardening to be progressed following the determination of elements in the 'park' design.

It Was Resolved That the information be received.

### 4.3 Speed Limit in Melton Mowbray

Feedback on action required from inaugural meeting:

The following proposal is to be submitted to the Department of State Growth for consideration:

- Reduce speed limit to 80 klm per hour on the eastern side of the entrance to 126 Highland Lakes Road 'Tranquillity' property (i.e. Bothwell side);
- further reduce the speed limit to 50 klm per hour commencing from a point prior to the first sharp corner entering the township (i.e. approximately 100 metres Bothwell side of the property at 37 Highland Lakes Road.)
- When exiting the Midland Highway travelling towards Bothwell, the speed limit should be 50 klm per hour.

The Department advised that the Minister will be making a statement in the very near future in respect of the safety matters on the Highway, which includes these aforementioned matters

It Was Resolved That the information be received.

### 4.4 Public Notice board for residents to receive Council Information

It Was Resolved That this matter will be progressed at a future stage of the project.

### 4.5 Placement of Mail Box at junction / park area

Feedback on action required from inaugural meeting: Request to be submitted to Australia Post for relocation.

It Was Resolved That Tim Kirkwood to follow this matter up with Australia Post

### 4.6 Bus Stop

Feedback on action required from inaugural meeting:

Deputy Mayor Batt to consult with the school bus driver to determine what process may need to be undertaken to seek approval for the relocation.

No further action in relation to this matter

It Was Resolved That the information be received

### 4.7 Parking restrictions on Highland Lakes Road / Footpath and road formation

Feedback on action required from inaugural meeting:

Request the Department of State Growth to install a rope barrier (similar to the centre barriers being installed on the Midland Highway) in order to prevent parking and create a separation between vehicles and pedestrians.

The Department of State Growth have advised that there will not be a wire rope barrier installed. No Standing signs have been installed.

### Feedback on action required from inaugural meeting:

Onsite meeting to be arranged to enable the property owner Veronica Foale to explain the drainage problems being experienced.

This action is yet to be progressed

#### Feedback on action required from inaugural meeting:

In relation to the Midland Highway, it was also noted that there is still an issue relating to the 'acceleration lane' (i.e. length of the lane) when turning north from Highland Lakes Road onto the Midland Highway. This should also be raised with the Department, including the possibility of extending the lane when the next stage of works is undertaken on the Highway.

The Minister's statement referred to in Item 4.3 above will cover this matter

It Was Resolved That the information be received

### Minutes - Melton Mowbray Community Sub Committee on 2<sup>nd</sup> December 2019

### 4.8 Old Stone Bridge Repair and Presentation

Feedback on action required from inaugural meeting: Sandstone and stabilisation works to be undertaken by Council in the short-term.

> It Was Resolved That Tim Kirkwood will ask Heritage Building Solutions Pty Ltd to undertake an assessment of the structure and also to provide a cost for the required rectification works.

### 4.9 School and Church Building(s) - Future

Tony Bisdee advised that the Church is to be sold, with the buildings and the cemetery on separate titles.

It Was Resolved That the information be received

### 5. Other Business

Nil

### 6. Next Meeting

To be advised at a date just after the Kempton Festival in February 2020.

### 7. Close

In closing the meeting at 17.02hrs the Chairman extended appreciation to Lindsay for making the Melton Mowbray Hotel available for the meeting.

### Appendices

- 1. Barrie Paterson's notes for the Sub Committee's consideration
- 2. Meeting Notes from the previous meeting
- Concept Options and Community Discussion for Proposed Public Open Space & Significant Elements in Melton Mowbray – some thoughts by Andrew Benson

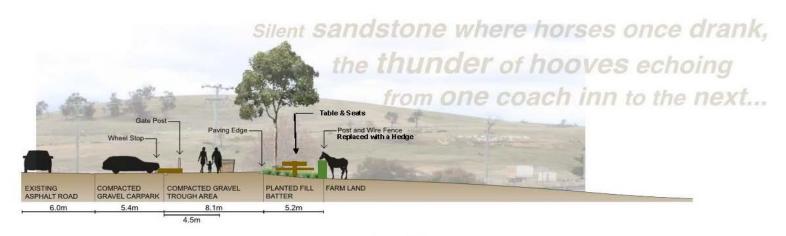
### Distribution of the Minutes.

To Sub Committee Members

Council for the next Council Meeting - December 2019.



# Concept Options and Community Discussion for Proposed Public Open Space & Significant Elements in Melton Mowbray



Prepared by

Andrew Benson

Deputy General Manager, Southern Midlands Council

November 2019



#### KEY

### 1 Trough Area

Open compacted gravel area for trough (Fig. 1) with 300x500mm Thunderstone paving edge. Frame trough with steel gate posts as per the Church and Church Hall (Fig. 2). Between gate posts lay Thunderstone inscribed with 'Silent sandstone where horses once drank, the thunder of hooves echoing from one coach inn to the next...', Adjacent bench with history 'book'.

#### 2 Picnic Area

Compacted gravel area for picnic table and bench with 300x500mm Thunderstone paving edge. Link to trough area with compacted gravel pedestrian path also with paving edge. Option for future expansion (within dotted line) including picnic table, planting and possible shelter structure.

#### 3 Planted Batter

Eucalyptus viminalis - white gum Lomandra longifolia - sagg Poa labillardierei - tussock grass Plant at 1m centres into 200mm of imported topsoil over a ripped subgrade. Gum mulch to 75mm over weed mat. Two 2m high Eucalypts with 4 x treated pine stakes. Randomly place five large sandstone boulders. Fence area from farm land with post and wire. Timber edge to outside of fence posts to prevent invasion of pasture grasses.

#### 4 Car Park

Compacted gravel car park with flush access to trough area. Edge with 300x500mm Thunderstone pavers. Concrete wheel stops to prevent vehicular access beyond car park. No fence infront of carparking areas to allow clear access and views for pedestrians.

### 5 Bollards

Positioned to prevent vehicles from cutting the corner. Bollards ~ 150x150x1000mm treated pine, match to posts of post and wire fencing. Install at 1.5m centres into concrete footings.

#### 6 Existing Farm Land

### 7 Macrocarpa Avenue

Restore avenue of Cupressus macrocarpa along length of road.

#### 8 Melton Mowbray Hotel


Future option to define gravel car parking at front of hotel. Secure wheel stops to ground.

#### 9 New Garden Bed

Future option for raised Thunderstone edged garden bed to improve outlook from the hotel outdoor seating area across to trough area. Planting to be designed in conjunction with hotel owner.

## Original Concept Plan

The Trough in the Park



Page 3



# The Installation of the Trough - 2009



# Installation of the Trough

Development Application Approved by SMC & Heritage Tasmania



Page 5



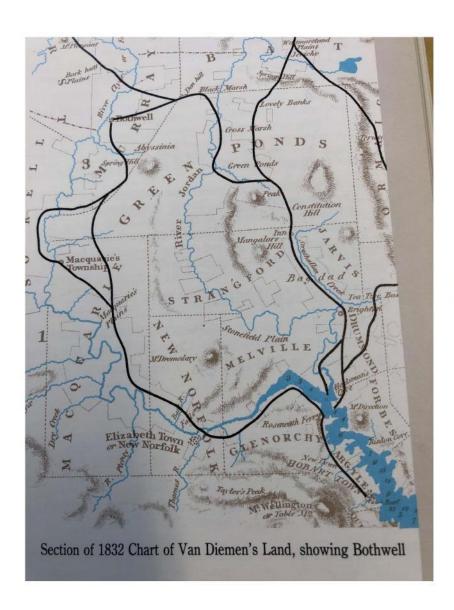
# Life at the Melton Mowbray Hotel



# Melton Mowbray Hunt Club



Page 7



# Coaching Road



Page 8

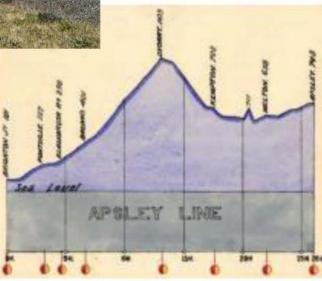
# Ecclesiastical & Scholarly Heritage



# Apsley Railway









# Interpretation / Art

Relevant to Melton Mowbray History or Folklore





Page 11

# Avenue of Honour

World War 1 Recognition - Victoria Cross Recipients



Page 12

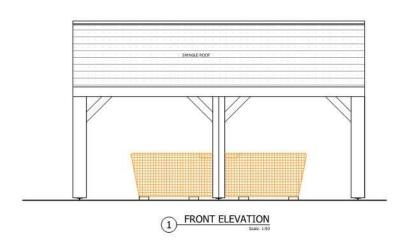


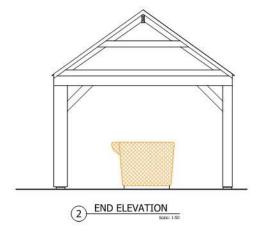
Shelter over the Trough similar to this one in Campbell Town

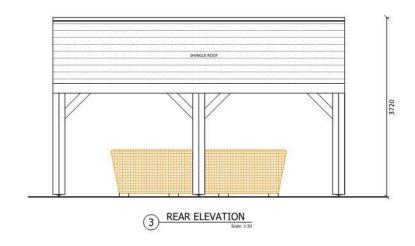


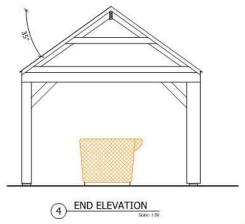
Page 14

### Shelter over the Trough



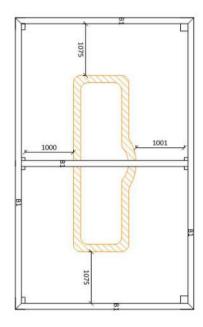


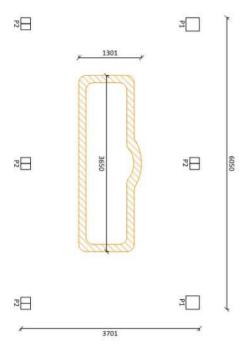




Page 15

### Shelter over the Trough






Page 16

Hedge to surround the Park to replace the existing fence



Interpretation Panel – similar to the Memorial Ave panel



Park seating – similar style to Campania District School table & seats



Page 19

Front fence facing Blackwell Road



Page 20









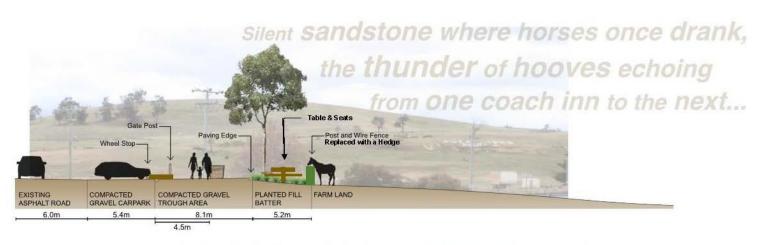








# Concept Options and Community Discussion for Proposed Public Open Space & Significant Elements in Melton Mowbray



A chance for the Community to plan a meaningful integrated environment for Melton Mowbray that will showcase its wonderful heritage attributes.

Carpe Diem – Seize the Day

### Notes and suggestions regarding the memorial park proposed for opposite the Melton Mowbray Hotel:

The main point I wish to convey to the meeting is that the sandstone horse trough and the proposed park should not be merged. They are quite distinct in character and it is a disservice to either to place them together.

The trauma associated with the theft of the trough by Bruce Townsend has been shared amongst the community, and the councillors that have been involved in its rescue. The trauma extends to my family as we were also savaged by Mr Townsend as part of the purchase of the hotel and in the lead up to the theft of the trough. All of which makes returning the trough to its place of theft singularly inappropriate. It is, at least as far as the trough is concerned, a wounded place.

Mingling memorial, community and car parking duties in a park is already a delicate balance. Neither the trough nor the park is well served by co-locating them.

The trough is [self-evidently] a piece of moveable heritage and as such is poorly protected under the current Tasmanian Heritage legislation. The legislation has at its core a location based register which could be fit for purpose but clearly failed when put in the line of fire. The Heritage office was both unable and unwilling to provide the leadership in enforcing its own legislation when the trough was stolen from a recognised and listed heritage place – the site of the proposed memorial park, no less. I suggest that serious consideration needs to focus on a solution that properly protects the trough, especially in light of the lack of courage exhibited by the Heritage Office. Placing the trough in the proposed park and then erecting a defensive structure about it is fraught. It interferes with the sight lines of the highway to the hotel, has cars around it and is simply a large object that interferes with the story lines and community purposes proposed for the park.

An obvious solution is to place the trough elsewhere. This is additionally appropriate as the trough has never been documented in the proposed park location. The most common known location is to the south of the hotel and on the hotel side of Blackwell Road. I advocate this as an appropriate place for it on the basis that;

It properly associates the trough with the hotel, the Blackwell's and its coaching history.

A location amongst the Cyprus pines at some distance south from the hotel and in the road easement provide some degree of protection from theft and collision by cars.

The trough has always been a feature of the road easement. The trough was placed in the road easement for ease of use by coaching teams and other privately owned horses. [Blackwell owned "The Bothwell Conveyance" which met Pages coaches from Hobart.] The road provides the long form structure necessary to water tethered horses; something that is lost in the confines of the proposed memorial park.

Should there be the opportunity to revive the coaches and coaching at either Kempton or Melton Mowbray the trough would make for a mighty centre piece. It has two obvious functional requirements – that it can be filled with clean water and has water and drainage to flush it out and that horses, tethered as part of a team or otherwise, are able to access it. Both can be achieved if the trough is located amongst the pines.

For your collective consideration

Barrie Paterson 2/12/2019

### Melton Mowbray Community Meeting Melton Mowbray Hotel

## Notes of the Community Meeting held 14<sup>th</sup> January 2019 commencing at approximately 6.00 p.m.

### 1. Welcome & Introductions:

Deputy Mayor Edwin Batt opened the meeting and detailed the intent and purpose of convening the community meeting. Self-introductions followed.

### 2. Attendance:

Name:	Address:	Contact Number:
Edwin Batt	3452 Midland Highway	0400 009471
Mandy McKenzie	5 Blackwell Road	0406 340946
Jocelyn Tatnell	7 Blackwell Road	0488 310505
Lorraine Grace	18 Highland Lakes Road	
Jim Grace	18 Highland Lakes Road	
Barrie Paterson	Mt Vernon	0418 579164
Lindsay Seabrook	Melton Mowbray Hotel	0419 334446
Hector Bryant	37 Highland Lakes Road	
Greg Bryant	37 Highland Lakes	
Veronica Foale	33 Highland Lakes Road	62 591259
Nathan Turner	33 Highland Lakes Road	0423 815712
Tony Bisdee	3289 Midland Highway	0418 355158
Sue Bisdee	3289 Midland Highway	
Chris White	Highland Lakes Road	
Tim Kirkwood	Southern Midlands Council	_

### 3. Apologies:

Adam Jones; Athol Blackwell

### 4. Discussion Items:

### a) Park for the Stone Trough and Community Committee to oversee it

The meeting considered the draft Landscape Plan prepared by Inspiring Place in 2009. The following points were noted during discussion:

- 'Trough' is mobile and final design needs to ensure that the Trough is secure;
- Proposed location of the trough in a car park setting was not supported (i.e. cars directly facing the proposed siting of the Trough) there needs to be separation between the park area and the car parking
- Discussion around 'cultural heritage landscapes' and whether broader consideration needs to be given to this element
- Park space needs to allow for an 'interpretation panel'
- Protection of the Trough requires a roofed structure to be at a height sufficient to enable horses to access the trough (allows for historical use)
- Trough needs to be placed in a more prominent position closer to the road

Proposed naming of the Park area as C L Batt Park (to acknowledge the late Charles Leo Batt OAM and his service to the Melton Mowbray community as a member of the Green Ponds Council plus numerous other organisations; the broader Tasmanian community as a member of the Tasmanian House of Assembly from 1974 to 1976, then a member of the Legislative Council from 1979 to 1995).

Action: Revised concept plan to be prepared by a sub-group consisting of Deputy Mayor Edwin Batt, Councillor Tony Bisdee OAM, Mandy McKenzie, Jocelyn Tatnell and Barrie Paterson.

Group to report back to the community at a follow-up meeting.

### b) Landscaping / public gardening around the area of the junction

Sub-group to factor these considerations into the revised concept plan.

Issue raised: "Give Way" sign at the junction of Blackwell Road and Highland Lakes Road (directly outside Hotel) – has been damaged numerous time due to its location. Evidenced by the leaning state of the sign at the time of the meeting.

Agreed to request the Department of State Growth to remove the sign and paint the 'Give Way' on the road surface at the junction.

### c) Speed Limit in Melton Mowbray

Current situation – 100 klm per hour speed limit through Melton Mowbray.

Following discussion, the following proposal is to be submitted to the Department of State Growth for consideration:

- Reduce speed limit to 80 klm per hour on the eastern side of the entrance to 126 Highland Lakes Road 'Tranquillity' property (i.e. Bothwell side);
- further reduce the speed limit to 50 klm per hour commencing from a point prior to the first sharp corner entering the township (i.e. approximately 100 metres Bothwell side of the property at 37 Highland Lakes Road.)
- When exiting the Midland Highway travelling towards Bothwell, the speed limit should be 50 klm per hour.

### d) Public Notice board for residents to receive Council Information

Meeting fully supported the installation of a public notice board. This is to be incorporated in the concept plan for the Park area.

The meeting agreed that the Melton Mowbray township should adopt a theme of "THE HUNT" to reflect the history and past activities within the immediate area.

Design for the Public Notice Board should aim to reflect this theme.

### e) Placement of Mail Box at junction / park area

The proposal to relocate the Mail Box to the junction of Blackwell Road & Highland Lakes Road (vicinity of planned park) was fully supported.

Action: Request to be submitted to Australia Post.

### f) Bus Stop

Bus Stop issue relates to the School Bus.

It was acknowledged that there are safety issues associated with the current collection point (i.e. entrance to 'Woodlands' property). The meeting was fully supportive of seeking to move the School Bus collection point to the junction of Blackwell Road and Highlands Lakes Road.

Action: Deputy Mayor Batt to consult with the school bus driver to determine what process may need to be undertaken to seek approval for the relocation.

### g) Parking restrictions on Highland Lakes Road

### h) Footpath and road formation on Highland Lakes Road

The above two items were considered together. It was agreed that there was a need to erect some form of barrier to prevent parking on the road verge in the vicinity of 18 Highland Lakes Road.

It was also recognise that there is a need to protect pedestrians that are walking along Highland Lakes Road (southern side) from the Hotel to the corner (vicinity of 33 & 37 Highland Lakes Road).

Action: Request the Department of State Growth to install a rope barrier (similar to the centre barriers being installed on the Midland Highway) in order to prevent parking and create a separation between vehicles and pedestrians.

Note: It was recognised that there would need to be breaks in the barrier to allow for property entrances.

Drainage improvements could also be undertaken at the same time to address an existing problem whereby water is being directed into the property at 33 Highland Lakes Road.

Action: Onsite meeting to be arranged to enable the property owner Veronica Foale to explain the problems being experienced.

In relation to the Midland Highway, it was also noted that there is still an issue relating to the 'acceleration lane' (i.e. length of the lane) when turning north from Highland Lakes Road onto the Midland Highway. This should also be raised with the Department, including the possibility of extending the lane when the next stage of works is undertaken on the Highway.

### i) Old Stone Bridge Repair and Presentation

Sandstone and stabilisation works to be undertaken by Council in the short-term.

The presentation of the Bridge should also reflect 'THE HUNT' theme adopted at this meeting.

### j) School and Church Building(s) - Future

Update provided in relation to the planned sale of the Melton Mowbray Church; Old School Building; and Cemetery. It was indicated that separate Titles would be created for each to enable sale.

The issue of seeking ownership of the Old School Building in particular was raised. Whilst there was general support for the proposal, it was acknowledged that a desired (and sustainable) use would need to be identified prior to considering fundraising or financing options.

The meeting concluded at approximately 7.20 p.m.

## 16.1.2 TUNNACK STREETSCAPE PLAN – MEETING WITH TUNNACK COMMUNITY HALL REPRESENTATIVES - HELD 3RD DECEMBER 2019

**Author:** GENERAL MANAGER (TIM KIRKWOOD)

Date: 6 DECEMBER 2019

**Enclosures:** 

Meeting Notes – Held 3<sup>rd</sup> December 2019

#### **ISSUE**

To report on the outcomes of the meeting held with representatives of the Tunnack Community Hall Management Committee held 3<sup>rd</sup> December 2019.

#### **BACKGROUND**

This meeting followed an allocation of \$5,000 in the 2019/20 Capital Works Program.

In the first instance, the Community Hall Management Committee was seen as an ideal representative group to commence the discussion in terms of identifying the issues and priorities. It should be noted that a number of the Hall Committee representatives are also members of the Tunnack Community Club Inc.

#### **DETAIL**

Refer attached meeting Notes.

**Human Resources & Financial Implications –** to be determined.

Community Consultation & Public Relations Implications – refer Meeting Notes.

Policy Implications - N/A

Priority - Implementation Time Frame - N/A

#### RECOMMENDATION

THAT the information be received and Council endorse the proposed actions recorded in the Meeting Notes.

#### **DECISION**

Moved by Clr R McDougall, seconded by Clr K Dudgeon

THAT the information be received and Council endorse the proposed actions recorded in the Meeting Notes.

#### **CARRIED**

Councillor	Vote FOR	Vote AGAINST
Mayor A Green	$\sqrt{}$	
Deputy Mayor E Batt	$\checkmark$	
Clr A Bantick	$\sqrt{}$	
Clr A E Bisdee OAM	$\checkmark$	
Clr K Dudgeon	<b>√</b>	
Clr R McDougall	<b>√</b>	

#### **ENCLOSURE**

Agenda Item 16.1.2

# Tunnack – Community Representatives Meeting Tunnack Community Hall Notes of the Meeting held 4<sup>th</sup> December 2019 commencing at approximately 2.30 p.m.

#### 1. Attendance:

Name:	Address:	Contact Number:
Janine Scott	216 Black Post Road	
Robyn Bourke	125 Scotts Road	
Helen Clarke	1976 Tunnack Road	
	Email:	
	HelenClark26@bigpond.com	
Gaylene Barry	1362 Tunnack Road	
Dave Northey		
Carol Byers	6 Pound Road	62 547232
Jack Lyall	Southern Midlands Council	
Tim Kirkwood	Southern Midlands Council	

#### 2. Apologies:

Clr Rowena McDougall, Sue Scott.

#### 3. Discussion Items:

#### a) Tunnack General Cemetery

Noting that Mrs Susan Scott was an apology for the meeting, the Group did consider the attached document prepared by Sue. This followed a brief site visit prior to discussion at the Community Hall.

In reference to the document there were eight suggestions, including comments prepared by Sue.

In the first instance, the Group determined:

- 1. Resurrect the headstones decision deferred pending confirmation of what information exists and/or on-site assessment
- 2. Erect a noticeboard, listing names, dates and family connections agreed with suggestion following confirmation of available information
- 3. Erect a boundary fence between the cemetery and the adjoining farmland to be considered following confirmation of an overall plan for the Cemetery property (it was noted that some means of managing vegetation was necessary)
- 4. Build a shelter hut (noticeboard would then be sheltered from the weather) to be further considered
- 5. Create a picnic ground to be further considered
- 6. A track would need to be created from the road gate to the area where the graves are located agreed with suggestion but this would follow identification and confirmation of the location of the graves.

- 7. A bigger sign at the road gate to be further considered. As an interim measure, additional gravel will be placed at the entry to expand the 'pull-off' area.
- 8. Advertise widely about this idea agreed with suggestion but promotion of the proposal would follow the initial research to determine what information and detail is currently available. This advertising process could also provide an opportunity to invite the broader community to submit any additional information / history that may e available.

In conclusion, Brad Williams and Alan Townsend will work with Sue Scott to commence an information gathering exercise.

#### b) Tunnack Township Improvements

By way of introduction, Tim Kirkwood informed the meeting that Council had allocated an amount of \$5,000 in the 2019/20 Budget – referred to as 'Tunnack Streetscape Concept Plan'.

This was a general allocation, with no specific projects or activities in mind.

Council is eager to consult the community to identify the relevant issues and identify projects that could be undertaken as part of an on-going improvement plan.

The following is a dot point list of issues raised, together with proposed actions (in no particular order):

- Roadside Verge / Footpath improvements (primarily weed spraying) to be actioned immediately.
- Planting of street trees (including tree guards similar to Colebrook) the plantings would extend through the township in designated locations (i.e. from boundary sign to boundary sign. Frost resistant trees. Plan to be prepared for further discussion and consultation.
- Roadside verge (opposite Hall) can the drain be filled in which would allow for additional parking opposite the Hall and enhance overall appearance. Approval to be sought from Department of State Growth noting that this is a State maintained Road.
- Tunnack Community Hall Painting of front Fence agreed that Council would supply the paint and the community would undertake the work voluntarily (10 litres of white paint to be supplied).
- Tunnack Community Hall supply of solar light to be erected on the front of the Hall to provide additional lighting to the electrical switchboard area – to be actioned immediately.
- Streetlight relocation update provided awaiting confirmation of timeframe from Tas Networks.
- Directional Sign(s) traditional wooden type 'Finger-post' type of sign to be erected in the vicinity of the Tunnack Community Club.

To conclude, an invitation was extended to those present to consult with other members of the community and provide additional input and/or suggestions as these proposals are progressed.

### 16.2 Safety

#### Strategic Plan Reference 5.2.1

Increase the level of safety of the community and those visiting or passing through the municipality.

Nil.

#### 16.3 Consultation & Communication

#### Strategic Plan Reference 5.3.1

Improve the effectiveness of consultation and communication with the community.

Nil.

# 17. OPERATIONAL MATTERS ARISING (STRATEGIC THEME - ORGANISATION)

#### 17.1 Improvement

#### Strategic Plan Reference(s) 6.1.1, 6.1.2, 6.1.3, 6.1.4 & 6.1.5

Improve the level of responsiveness to Community needs / Improve communication within Council / Improve the accuracy, comprehensiveness and user friendliness of the Council asset management system / Increase the effectiveness, efficiency and use-ability of Council IT systems / Develop an overall Continuous Improvement Strategy and framework.

# 17.1.1 MOBILE FOOD VENDORS (FOOD VANS) - POLICY POSITION - PRELIMINARY DISCUSSION

**Author:** GENERAL MANAGER (TIM KIRKWOOD)

Date: 6 DECEMBER 2019

#### **ISSUE**

Council to give preliminary consideration to the 'principles' that could be incorporated in the development of Policy relating to Mobile food Vendors (Food Vans) servicing the municipal area on a casual basis.

#### **BACKGROUND**

In recent months Council has been approached by multiple Food Van operators seeking approval to temporarily occupy Council owned/controlled land for the purpose of setting up a Mobile Food Van, generally for a period ranging from approximately 3 to 5 hours.

It is apparent that this is going to be an ongoing issue, and being a relatively new concept for Oatlands and the Southern Midlands, warrants a formal Council policy position.

As part of determining a Council policy, Council must consider the land use planning implications; the commercial considerations; and whether from a Council perspective, they are permitted to operate on a temporary basis on Council owned/controlled land (and under what terms and conditions).

Relevant to this discussion is the need to note that there is no longer a need for Food Vans to be licensed within each municipal area where they operate. Food Vans are generally licensed by the Council where the Van is based or where it primarily operates from.

#### **DETAIL**

Permission has been granted on two previous occasions for a Food Van to operate in Oatlands on a temporary basis; the 25<sup>th</sup> August 2019 (Lake Dulverton foreshore area) & the 18<sup>th</sup> October 2019 (Pink Up Oatlands event). Monday, 16<sup>th</sup> December 2019 has also been flagged as another date for a food van to visit Oatlands.

Whilst approval was given on these occasions, the operators were informed that a Policy position would be developed by Council in the short-term that would provide direction going forward.

It was planned to submit a draft Policy to Council for consideration at the January 2020 meeting, however the issue has been listed on the Agenda for preliminary discussion in terms of the key principles.

**Human Resources and Financial Implications** – To be considered as part of the discussion.

**Community Consultation and Public Relations Implications** – This matter has been brought forward for preliminary discussion due to correspondence received from a local business operator which raises concerns about the impact on local businesses.

**Policy Implications** – Policy position.

**Priority - Implementation Time Frame** – Is there a need to take any interim measures pending the adoption of a final policy.

#### RECOMMENDATION

Submitted for discussion and direction in terms of the key principles which can be factored into the drafting of a Council Policy.

#### Following considerable discussion, it was RESOLVED:

- a) That Council proceed to develop a policy position;
- b) That a process of public consultation be undertaken to seek input from the community and businesses;
- c) With the exception of the consent given for 16<sup>th</sup> December 2019, no further approvals be granted pending the adoption of a policy; and
- d) For the purpose of public consultation, a draft 'information flier' be prepared which will identify the issues to be considered. To be referred to Councillors 'out-of-session' for endorsement prior to circulation.

#### 17.2 Sustainability

#### Strategic Plan Reference(s) 6.2.1, 6.2.2, 6.2.3, 6.2.4, 6.2.5, 6.2.6, 6.2.7 & 6.2.8

Retain corporate and operational knowledge within Council / Provide a safe and healthy working environment / Ensure that staff and elected members have the training and skills they need to undertake their roles / Increase the cost effectiveness of Council operations through resource sharing with other organisations / Continue to manage and improve the level of statutory compliance of Council operations / Ensure that suitably qualified and sufficient staff are available to meet the Communities need / Work co-operatively with State and Regional organisations / Minimise Councils exposure to risk.

# 17.2.1 LOCAL GOVERNMENT SHARED SERVICES UPDATE (STANDING ITEM – INFORMATION ONLY)

**Author:** GENERAL MANAGER (TIM KIRKWOOD)

Date: 6 DECEMBER 2019

Local Government Shared Services update reports for the month of November 2019 were unavailable.

#### 17.2.2 ORDINARY COUNCIL MEETING – JULY 2020 – CHANGE OF DATE

**Author:** GENERAL MANAGER (TIM KIRKWOOD)

Date: 5 DECEMBER 2019

#### **ISSUE**

Council to change the scheduled date of the July 2020 Council Meeting to avoid a clash with the Local Government Association of Tasmania Annual General Meeting and Conference.

#### **BACKGROUND**

The 2020 Meeting Schedule was adopted at the Council Meeting held 27<sup>th</sup> November 2019.

#### **DETAIL**

The Local Government Association of Tasmania has released its 2020 Calendar of Events and the Association's Annual General Meeting and Annual Conference has been scheduled for 22<sup>nd</sup> to 24<sup>th</sup> July 2019 inclusive.

The Ordinary Council Meeting was scheduled for 22<sup>nd</sup> July 2020.

**Human Resources and Financial Implications** – N/A

**Community Consultation and Public Relations Implications** – The forward meeting Schedule will be circulated following confirmation.

Policy Implications – N/A

**Priority - Implementation Time Frame** – N/A

#### RECOMMENDATION

THAT the Ordinary Council Meeting for July 2020 be held:

- a) Wednesday 15<sup>th</sup> July 2020; or alternatively
- b) Tuesday 21st July 2020.

#### **DECISION**

Moved by Deputy Mayor E Batt, seconded by Clr R McDougall

THAT the Ordinary Council Meeting for July 2020 be held on Wednesday, 15<sup>th</sup> July 2020.

#### **CARRIED**

Councillor	Vote FOR	Vote AGAINST
Mayor A Green	V	
Deputy Mayor E Batt	V	
Clr A Bantick		
Clr A E Bisdee OAM	V	
Clr K Dudgeon	V	
Clr R McDougall	V	

#### 17.2.3 OATLANDS AQUATIC CENTRE - DEED OF VARIATION OF GRANT DEED

**Author:** DEPUTY GENERAL MANAGER (ANDREW BENSON)

Date: 4 DECEMBER 2019

**Enclosure:** 

Deed of Variation to the Grant Deed

#### ISSUE

Signing and Sealing the Deed of Variation to the Grant Deed for the Oatlands Aquatic Centre.

#### **BACKGROUND**

This document is the second variation to the Grant Deed from the Tasmanian Government in respect of the Grant Deed obligations for the Oatlands Aquatic Centre for the two million dollar grant for the development of the Aquatic Centre at Oatlands.

Council are aware of the delays in the project and this Deed of Variation formalises the revised reporting timelines and associated arrangements as well as the subsequent dispersal of the funding to Council under the Grant Deed.

#### RECOMMENDATION

That Council Sign and Seal the Deed of Variation of the Grant Deed for the funding agreement between the Tasmanian Government and the Southern Midlands Council for the Oatlands Aquatic Centre.

#### **DECISION**

Moved by Clr A Bisdee OAM, seconded by Deputy Mayor E Batt

THAT Council Sign and Seal the Deed of Variation of the Grant Deed for the funding agreement between the Tasmanian Government and the Southern Midlands Council for the Oatlands Aquatic Centre.

#### **CARRIED**

Councillor	Vote FOR	Vote AGAINST
Mayor A Green	V	
Deputy Mayor E Batt	V	
Clr A Bantick	V	
Clr A E Bisdee OAM	V	
Clr K Dudgeon	V	
Clr R McDougall	V	

#### **ENCLOSURE**

Agenda Item 17.2.3



# Deed of Variation of Grant Deed Specific Purpose Funding 2017-18

The Crown in the Right of Tasmania (represented by the Department of Communities Tasmania)
(Grantor)

and

Southern Midlands Council (Recipient)

REFERENCE AND CONTACT DETAILS
Department: Communities Tasmania
Contact Officer: Manager, Grants, Sport and Recreation Infrastructure
Telephone: 1800 204 224
Email: csrgrants@communities.tas.gov.au

Doc Ref: Deed of Variation of Grant Deed | DOC/19/8668 | Deed of Variation — Southern Midlands Council Grant Deed

### Contents

Deta	ails and recitals	1
Information Table		2
1	Definitions and interpretation	5
1.1	Definitions	5
1.2	Interpretation	5 5
1.3	Headings	
1.4	No rule of construction applies to disadvantage party	6
1.5	Information Table	6
2	Variation	6
3	Confidentiality	7
4	Miscellaneous	7
4.1	Governing law	7
4.2	Severance	7 7 7 7 7
4.3	Counterparts	7
4.4	Further assurance	7
4.5	Legal costs	7
4.6	Amendment	
4.7	No interference with executive duties or powers	7
Sign	ning	8

### Deed of Variation of Grant Deed

### Details and recitals

Date:

Parties:

Name Crown in the Right of Tasmania

(represented by the Department of Communities Tasmania)

Short form name Grantor

Notice details C/- Department of Communities

GPO Box 65, Hobart, Tasmania, 7001

Telephone: 1800 204 224

Email: csrgrants@communities.tas.gov.au

Attention: Manager, Grants, Sport and Recreation Infrastructure

Name As described in Item 3

Short form name Recipient

Notice details As set out in Item 3

#### Recitals:

The parties have entered into the Grant Deed.

B. The parties have agreed to vary the terms and conditions of the Grant Deed as set out in this Deed.

#### Information Table

#### Item 1 (clause 1.1): Commencement Date

The date of this Deed of Variation.

#### Item 2 (clause 1.1): Grant Deed

The grant deed between the Grantor and the recipient dated 6 October 2017.

#### Item 3 (clause 1.1): Recipient

Southern Midlands Council 68 653 595 894

71 High Street, Oatlands TAS 7120

Email: mail@southernmidlands.tas.gov.au

Attention: Mr Tim Kirkwood, General Manager

#### Item 4 (clause 2): Variation

- 1. The second dot point titled 'Instalment 2' referred to in Item 3 of the Grant Deed is deleted (as varied under the first Deed of Variation) and replaced with:
  - 'Instalment 2: \$800,000 payable not earlier than 1 July 2019 and not later than 10 Business Days following receipt of the Recipient's Progress Report 1 in accordance with Item 11 and a provision of an approved Tax Invoice.'
- The third dot point titled 'Instalment 3' referred to in Item 3 of the Grant Deed is deleted and replaced with:
  - 'Instalment 3: \$400,000 payable not earlier than 1 January 2020 and not later than 10 Business Days following receipt of the Recipient's duly executed Building Contract and the Project Plan, in accordance with Special terms and conditions (3) in Item 13 (clause 12).
- 3. Item 6 (clause 4.1 (d)) of the Grant Deed is deleted and replaced with:
  - 'The Agreed Plan for the carrying out of the Approved Purpose is the Project Plan, in accordance with Special terms and conditions (3) in Item 13 (clause 12), the plan set out in the Project Plan.'
- 4. The date for completion referred to in Item 9 (clause 4.5) of the Grant Deed is deleted and replaced with:
  - '30 June 2022'
- 5. The reporting requirements referred to in Item 11 of the Grant Deed is deleted and replaced with:
  - 'The Recipient must give to the Grantor:
  - (a) Progress Report 1: a report due no later than 31 December 2019 including:
    - · a report detailing progress towards the Approved Purpose; and
    - financial statement detailing income and expenditure, including how the grant funds have been expended to date.
  - (b) Progress Report 2: a report due no later than 31 March 2020 including:
    - a report detailing progress towards the Approved Purpose; and
    - financial statement detailing income and expenditure, including how the

grant funds have been expended to date.

- (c) Progress Report 3: a report due no later than 30 September 2020 including:
  - a report detailing progress towards the Approved Purpose, including an update as against the Agreed Plan described in Item 6; and
  - financial statement detailing income and expenditure, including how the grant funds have been expended to date.
- (d) Progress Report 4: a report due no later than 31 March 2021 including:
  - a report detailing progress towards the Approved Purpose, including an update as against the Agreed Plan described in Item 6; and
  - financial statement detailing income and expenditure, including how the grant funds have been expended to date.
- (e) Progress Report 5: a report due no later than 30 September 2021 including:
  - a report detailing progress towards the Approved Purpose, including an update as against the Agreed Plan described in Item 6; and
  - financial statement detailing income and expenditure, including how the grant funds have been expended to date.
- (f) Progress Report 6: a report due no later than 31 March 2022 including:
  - a report detailing progress towards the Approved Purpose, including an update as against the Agreed Plan described in Item 6; and
  - financial statement detailing income and expenditure, including how the grant funds have been expended to date.
- (g) Final report: a report due no later than 30 September 2022 including:
  - a final report that details completion of the Approved Purpose;
  - an income and expenditure statement with respect to the Approved Purpose;
  - a signed acquittal declaration; and
  - a copy of the organisation's audited financials including an audited statement against the grant funds.

All other reports and documents that the Grantor requires under clause 7.2(b) must be provided by the Recipient within 20 Business Days of the requirement being notified to the Recipient.

The form and substance of each report or other document (including each documents submitted with, or as part of, a report) provided by the Recipient to the Grantor under this Deed must be satisfactory to the Grantor, acting reasonably.

 Additional points are added in Item 13 (clause 12) Special terms and conditions as follows:

#### 2. Additional definition:

In this Deed, Project Plan has the meaning given in Special terms and conditions (3) in Item 13.

#### 3. Project Plan

- (a) On or before 31 March 2020, the Recipient must submit to the Grantor:
  - (i) a comprehensive plan for carrying out the Approved Purpose, including detailed milestones (with dates for completion of those milestones); and
  - (ii) a comprehensive budget for carrying out the Approved Purpose, showing

how funding from all sources is to be used.

- (b) Following receipt of the plan and the budget the Grantor (acting reasonably and without delay) will notify the Recipient in writing of those aspects (if any) of the plan and budget that the Grantor deems deficient. The Recipient must, in consultation with the Grantor, promptly rectify any such deficiencies and resubmit the plan and/or budget (as applicable) to the Grantor.
- (c) Once the Grantor is in receipt of a plan and a budget that are each satisfactory to the Grantor (acting reasonably) with respect to both form and content, the Grantor will notify the Recipient in writing of the Grantor's approval of that plan and that budget (collectively the **Project Plan**).
- (d) The Project Plan may be amended from time to time but only by written agreement between the parties, each acting reasonably.

#### 4. Permissions and approvals to undertake work

The Recipient must, prior to undertaking any works, obtain all necessary approvals and permits required to lawfully undertake the works to be carried out as part of the Approved Purpose.

#### 5. Recipient responsible for further funds

Without affecting clause 2.2 of the Grant Deed as originally signed, the Recipient acknowledges and agrees that the Grant provided is only a contribution towards carrying out the Approved Purpose and the Recipient must provide, or secure from one or more other sources, all remaining funds required for the completion of the Approved Purpose.

### Operative provisions

The parties agree as follows:

#### 1 Definitions and interpretation

#### 1.1 Definitions

In this Deed, unless the context otherwise requires:

Commencement Date means the date set out in Item 1.

this Deed means this deed and includes all its annexures, appendices, attachments and schedules (if any).

Grant Deed means the grant deed described in Item 2.

Information Table means the table titled 'Information Table' set out above.

Item means an item in the Information Table.

Recipient means the recipient described in Item 3.

#### 1.2 Interpretation

In this Deed, unless the context otherwise requires:

- (a) the singular includes the plural and vice versa;
- (b) words importing a gender include all genders;
- other parts of speech and grammatical forms of a word or phrase defined in this Deed have a corresponding meaning;
- (d) a reference to a thing (including property or an amount) is a reference to the whole and each part of that thing;
- (e) a reference to a group of persons includes a reference to any one or more of those persons;
- (f) a reference to an annexure, an appendix, an attachment, a schedule, a party, a clause or a part is a reference to an annexure, an appendix, an attachment, a schedule or a party to, or a clause or a part of, this Deed;
- (g) a reference to any legislation or legislative provision includes subordinate legislation made under it and any amendment to, or replacement for, any of them;
- (h) writing includes marks, figures, symbols, images or perforations having a meaning for persons qualified to interpret them;
- (i) a reference to a document includes:
  - (i) any thing on which there is writing;
  - (ii) any thing from which sounds, images or writings can be reproduced with or without the aid of any thing else;
  - (iii) an amendment or supplement to, or replacement or novation of, that document; or
  - (iv) a map, plan, drawing or photograph;

- (j) a reference to an agreement includes an undertaking, deed, agreement or legally enforceable arrangement or understanding, whether or not in writing;
- (k) a reference to a 'person' includes a natural person, a partnership, a body corporate, a corporation sole, an association, a Government Body, or any other entity;
- a reference to a party includes that party's executors, administrators, successors and permitted assigns and substitutes;
- (m) a reference to a Minister includes, as applicable, that Minister's predecessors and successors in office;
- (n) a reference to a Government Body or other body or organisation that has ceased to exist, or that has been renamed, reconstituted or replaced, or the powers or functions of which have been substantially transferred, is taken to refer respectively to the Government Body or other body or organisation as renamed or reconstituted, or established or formed in its place, or to which its powers or functions have been substantially transferred;
- (o) a reference to an office in a Government Body or other body or organisation includes any person acting in that office, and if the office is vacant, the person who for the time being is substantially responsible for the exercise of the duties, functions or powers of that office;
- (p) mentioning any thing after the words 'includes', 'included' or 'including' does not limit the meaning of any thing mentioned before those words;
- (q) a reference to a day is to be interpreted as the period of time in Tasmania commencing at midnight and ending 24 hours later;
- (r) reference to a time or date in connection with the performance of an obligation by a party is a reference to the time or date in Hobart, Tasmania, even if the obligation is to be performed elsewhere; and
- (s) references to '\$' and 'dollars' are to Australian dollars.

#### 1.3 Headings

Headings are included for convenience only and do not affect the interpretation of this Deed.

#### 1.4 No rule of construction applies to disadvantage party

In relation to the interpretation of this Deed, no rule of construction is to apply to the disadvantage of a party because that party was responsible for the preparation of this Deed or any part of it.

#### 1.5 Information Table

If there is an Information Table:

- (a) an Item that has not been completed will be taken to be 'not applicable'; and
- (b) unless the context otherwise requires, expressions defined in that table have the same meanings when used in other parts of this Deed.

#### 2 Variation

- (a) The Grant Deed is amended and varied with effect on and from the Commencement Date in the manner set out in Item 4.
- (b) In all other respects the parties confirm the provisions of the Grant Deed.

### 3 Confidentiality

Despite any confidentiality subsisting in this Deed, any party may publish without reference to the other party all or any part of this Deed.

#### 4 Miscellaneous

#### 4.1 Governing law

This Deed is governed by the laws of Tasmania.

#### 4.2 Severance

If a provision of this Deed is or at any time becomes illegal, prohibited, void or unenforceable for any reason, that provision is severed from this Deed and the remaining provisions of this Deed:

- (a) continue to be enforceable; and
- (b) are to be construed with such additions, deletions and modifications of language as are necessary to give effect to the remaining provisions of this Deed.

#### 4.3 Counterparts

This Deed may be entered into in any number of counterparts. A party may execute this Deed by signing any counterpart. All counterparts, taken together, constitute one agreement.

#### 4.4 Further assurance

The parties agree to do or cause to be done all such acts, matters and things (including, as applicable, passing resolutions and executing documents) as are necessary or reasonably required to give full force and effect to this Deed.

#### 4.5 Legal costs

Each party must bear their own costs in preparing and negotiating this Deed.

#### 4.6 Amendment

This Deed may only be amended or supplemented in writing signed by the parties.

#### 4.7 No interference with executive duties or powers

Nothing in this Deed is intended to prevent, is to be taken to prevent, or prevents, the free exercise by the Governor, by any member of the Executive Council, or by any Minister of the Crown, of any duties or authorities of his or her office. Any provision of this Deed that is inconsistent with this clause is of no legal effect to the extent of the inconsistency.

#### Executed as a deed

-			
C.	10	nı	no
O	IL J	111	I IU
_	. ၁		ng

igning by		- Di-b4 -6 T		
xecuted a ne presen	as a deed on behalf of the <b>Crown ir</b> ce of the witness named below:	n Right of Tasm	iania by the p	erson named below in
Signature:				
$\rightarrow$				
	Being a person who has authority to significant this Deed on behalf of the Crown.	n 		
*Print name and		Witness		
position:		signature: →		
		- **	g	
		*Witness print		
		name and position:		
		position.	(c)	
'Use BLOC	CK LETTERS	*Witness		
		print address:		
igning by	Recipient			
	Recipient on seal of Southern Midlands Cou	uncil was hereu	nto affixed in	the presence of:
		uncil was hereu	nto affixed in	the presence of:
		<b>uncil</b> was hereu	nto affixed in	the presence of:
			nto affixed in	the presence of:
				the presence of:
			Common seal:	the presence of:
			Common seal:	the presence of:
			Common seal:	the presence of:
			Common seal:	the presence of:
he comm			Common seal:	the presence of:
he comm Signature: →	on seal of <b>Southern Midlands Cou</b>	Signature: →	Common seal:	the presence of:
Signature:  *Print name and	on seal of <b>Southern Midlands Cou</b>	Signature: →  *Print name and	Common seal:	the presence of:
he comm Signature: → *Print	on seal of <b>Southern Midlands Cou</b>	Signature: →	Common seal:	the presence of:
Signature:  *Print name and position held:	on seal of <b>Southern Midlands Cou</b>	Signature: →  *Print name and position	Common seal:	the presence of:
Signature:  *Print name and position held:	on seal of Southern Midlands Cou	Signature: →  *Print name and position	Common seal:	the presence of:

Doc Ref: Deed of Variation of Grant Deed | DOC/19/8668 | Deed of Variation - Southern Midlands Council Grant Deed

page 8

#### 17.2.4 TABLING OF DOCUMENTS

# 17.2.4.1 CRAIGBOURNE ROAD, COLEBROOK – TABLING OF CORRESPONDENCE (INFORMATION ONLY)

**Author:** GENERAL MANAGER (TIM KIRKWOOD)

Date: 6 DECEMBER 2019

#### Attachment:

F Miller - Email dated 1<sup>st</sup> December 2019 Simmons Wolfhagen – Letter dated 4<sup>th</sup> December 2019 F Miller – Email dated 11<sup>th</sup> December 2019

#### **ISSUE**

Tabling of correspondence relevant to the closure of Craigbourne Road, Colebrook.

#### **DETAIL**

The following correspondence is tabled for information only at this meeting:

- 1. F Miller Email dated 1st December 2019.
- 2. Simmons Wolfhagen Letter dated 4<sup>th</sup> December 2019.
- 3. F Miller Email dated 11th December 2019.

Recognising that the submission made by Simmons Wolfhagen (acting on behalf of Mr F Miller) was only received by Abetz Curtis on 4<sup>th</sup> December 2019, it is not practical to provide a detailed report to Council to enable full consideration of the issues raised and options that may be available to Council.

Simmons Wolfhagen (Karen Abey) has been informed that the correspondence will only be tabled at this meeting with the intent of formally considering the matter at the January 2020 meeting.

**Human Resources and Financial Implications** – Nil comment.

**Community Consultation and Public Relations Implications** – Nil comment.

**Policy Implications** – Policy position.

**Priority - Implementation Time Frame** – Nil comment.

#### **RECOMMENDATION**

THAT the information be received, noting that this matter will be formally considered at the meeting scheduled for 22<sup>nd</sup> January 2020.

#### **DECISION**

Moved by Clr A Bisdee OAM, seconded by Clr R McDougall

THAT the information be received, noting that this matter will be formally considered at the meeting scheduled for 22<sup>nd</sup> January 2020.

#### **CARRIED**

Councillor	Vote FOR	Vote AGAINST
Mayor A Green	$\sqrt{}$	
Deputy Mayor E Batt	√	
Clr A Bantick	√	
Clr A E Bisdee OAM	√	
Clr K Dudgeon	V	
Clr R McDougall	√	

#### **ENCLOSURE**

Agenda Item 17.2.4.1

From: Fraser Miller < > Date: 1 December 2019 at 6:10:27 pm AEDT

To: Alexander Green <a href="mailto:agreen@southernmidlands.tas.gov.au">agreen@southernmidlands.tas.gov.au</a>

Subject: Trespass and Vandalism 1 Dec 2019

Alex,

Further to our conversation this afternoon about ongoing and continual vandalism to our property as afforded by the access of Craigbourne Road I wish to draw yours and Councils attention to the issues we have faced this weekend alone. I have reported these issues to the police.

- Trespassers who were riding their dirt bikes amongst my cattle who have new born calves and still in calf. This caused one of them to break their leg and had to be put down at a cost of \$3,000.
- In addition there was significant damage to pasture which as you and the Council will be aware is in short supply given the lack of rain
- There have been at least 2 groups of fisherman driving through my property to launch boats, leaving gates open and allowing cattle to escape.
- There have been illegal shooters on the property last night at 2:45am

Obviously these issues are just related to this weekend but are by no means the only instances of trespass over the preceding months to which Council seeks to ignore and deflect onto the Tasmanian Police to resolve.

The overly simplistic approach of fencing the road reserve is not something that will work as both you and Council have acknowledged previously and I would request that Council revisit its decision to close this road as it is the only practical solution to these ongoing issues.

It is simply unacceptable that I as a private citizen should have to bear these costs particularly when Council has within its power to resolve this issue once and for all.

I would welcome you and Council to attend the property on the weekend so you can see first hand these issues of trespass so you can gain a better understanding of these issues.

Cheers,

Fraser



Contact: Karen Abey Our Ref: KMA:NAB:192490

4 December 2019

Nathan Street Abetz Curtis

By email: nstreet@abetzcurtis.com.au

Dear Mr Street.

Closure of Craigbourne Road

We refer to your letter dated 1 October 2019, which provided some information and documentation on behalf of the Council regarding Craigbourne Road.

As discussed, on the weekend, there was a further trespass on our clients' land. Some members of the public passed onto our clients' land on dirt bikes. They drove through cattle owned by our clients, one of whom suffered a broken leg and had to be euthanised. The value of that stock was \$3,000. The matter has been reported to Tasmania Police.

In addition, there was damage to pasture, destroying valuable and scarce feed, two groups of fisherman who let themselves into our clients' property, well beyond the obvious roadway end to launch boats (leaving gates open and destroying pasture) and illegal hunters on the property at 2:45am.

While there is not a weekend which passes without incident, the loss of valuable stock over the past weekend has prompted our clients to again request the Council to consider closing the part of Craigbourne Road which passes over their land. The background to this matter and the impact of having the Road on their land is detailed below, so that the Council has a proper understanding of the impact on our clients.

We note the Council's concerns about funding an application to the Magistrates Court if the Council decides to close Craigbourne Road. Our client is prepared to pay the Council's reasonable legal fees of any such application.

**Hobart Office** 

Address Level 4, 99 Bathurst Street

Hobart TAS 7000 CDD Box 146

Launceston Office

Address 45 Cameron Street Launceston TAS 7250 ABN 31635248976

Email info@simeolf.com au

Lawyers specialising in

> Business Agguisitions, Partnerships, Company & Con-

Conveyancing, Property Development, Easements & Subdivis
 Conveyancing, Property Development, Easements & Subdivis
 Family & De Facto Relationship Law

#### Background

Historically, Craigbourne Road allowed for travel between Hungry Flats Road to Colebrook Road. This changed in 1986, with the creation of the Craigbourne Dam which flooded some land which had been part of Craigbourne Road. You have indicated that it is assumed the relevant parts of Craigbourne Road were closed at the time, but we have not seen any documentation to support this assumption. We would be grateful if further efforts were made to locate this documentation so that there is a clear understanding of what has occurred.

A public access point for Craigbourne Dam has been created to allow for fishing and other leisure activities, accessible from Colebrook Road. This area has proper facilities, including parking, public toilets, a boat ramp and rubbish collection points and we understand it is well used.

Craigbourne Road passes through our clients' land and abruptly stops at the Dam. The Road is in poor condition, particularly where it meets the Dam.

No works have been undertaken to create a public access point for Craigbourne Dam where it meets our clients' land, yet it continues to be accessed by some members of the public. These works have been proposed by the Mayor to the Minister for Primary Industries. Our clients are disappointed that this step was taken without consultation with them, and despite having already indicated to the Council that this would exacerbate the instances of trespass by directing more people to the area.

#### Impacts

The impacts on our clients having Craigbourne Road on their land are as follows:

- 1. members of the public trespass onto their land on a regular basis;
- illegal logging for firewood is often carried out on our clients' land, including up a treacherous track which is very dangerous when wet, posing serious risks to those who do so;
- illegal hunting is also carried out on our clients' land, which poses a serious risk to the public and our clients, who face the risk that they could potentially be shot at;
- damage is caused to pasture with vehicles driving across the property in particular dirt bikes which cause significant damage;

- rubbish and waste is regularly dumped on the property, with trespasser's regularly defecating on my land and in my buildings;
- damage is caused to fencing and other infrastructure, again on a regular basis; and
- costs are incurred and time is spent by our clients to repair fencing and other infrastructure, and to recover stock which has escaped due to this damage.

A significant part of our clients' land – approximately 20% – is rendered unusable because of the public incursions, which prevent our clients from planting new pasture which is necessary to feed livestock. This impacts on the overall carrying capacity of the property, the ability to rotate stock across the property and exposes our clients' livestock to theft, escape and being killed either by shooting or being run over as has happened in the past.

Unfortunately, for practical reasons (limited staffing and travel times) the Tasmania Police are of no assistance to our clients to resolve these issues. Tasmania Police are supportive of the Road being closed, which is an acknowledgement that there is nothing the Police can do to prevent the activities on our clients' land.

#### Council Response

The position of the Council as we understand it is, in summary:

- members of the public have the right to travel on the section of Craigbourne Road which is on our clients' land;
- 2. the Council has no obligation to fence the Road; and
- the Council has no obligation to take any other steps to inform members of the public as to the extent of our clients' land or to prevent trespasses onto our clients' land

Your letter states that "your clients fencing their boundary is an obvious and simple solution to their concerns".

Aside from this, the Council has acknowledged that the Road is outside the road reservation, as shown on the survey which was provided to us. If the Road is not closed then our clients will request the Council to realign the Road so that it is within the road reservation.

#### **Ongoing Concerns**

Unfortunately, this response fails to take into account the fact that existing fencing which has been erected has been damaged, over and over again. Vehicles have travelled well inside our clients' land – clearly outside the road reservation – to destroy fencing, camping and lighting fires, carry out illegal shooting activities and to remove firewood without permission.

Attempts to lock gates on our clients' land have resulted in the gates being driven through and destroyed, which impacts on the efficiency with which they can farm their land.

The damage is clearly caused deliberately and most likely by vehicles being driven at the fencing. The destruction of fencing seems to be carried out for reasons which can only be explained through boredom or vindictiveness, or trying to gain access further into the property to shoot, camp, log, dump rubbish etc; the damage to the fencing makes no practical difference to the ability to access the Dam.

Given these circumstances, it is impossible to create fencing which is resistant to this type of interference.

You have suggested some sort of physical barrier such as large boulders so that the public cannot pass onto our clients' land, yet this would also effectively prevent our clients from using their own land.

Our clients have already incurred significant expense to repair existing fencing and it seems utterly pointless to spend tens of thousands of dollars to erect further fencing which it is assumed will be damaged or destroyed for similar reasons.

We acknowledge that the *Boundary Fences Act 1908* does not apply to roads, pursuant to s.7. There is no other statutory power to require the Council to erect or contribute to the cost of erecting fences on either side of a road such as this. Even if there were and the Council erected fencing, this would be of no value to our clients unless there was an undertaking or requirement to continually repair the damage which is expected to be caused to the fences.

In essence, the legislation does not respond to the current scenario and provides no protection to our clients from members of the public who are prepared to trespass onto their land.

There are no physical measures, no assistance from Police, no assistance from the Council and no legislative framework upon which our clients can rely to balance their interests against the people who use this Road.

#### Closure of part of Craigbourne Road

On 24 October 2018, the Council considered whether to close the part of Craigbourne Road on our clients' land and passed a resolution pursuant to the Local Government (Highways) Act 1982 to do so for reasons of public benefit and in the interests of public safety.

Rather than follow the statutory processes to close the relevant part of the Road, the Council sought further public input on the closure. The Council also sought legal advice on the ability to close the Road pursuant to s.14, from your firm. That advice concluded, in summary, that the requirements of s.14 were met and the Road could be closed, but that the Council could take into account matters such as the number of complaints made to the Police and the costs of closing the Road if there was opposition (which was very likely) as a basis not to close the Road.

Having acknowledged the extensive issues faced by our clients if the Road remains open, the Council was advised that it had two options:

- proceed to close the road in accordance with the Local Government (Highways) Act 1982; or
- resolve not to close the road and continue to consult with the property owner(s) (and other stakeholders) to implement measures that will address the issues being experienced.

The decision to close the Road was rescinded on 23 January 2019.

Despite the acknowledgement that the Council should consult with the property owners to implement measures that will address the issues being experienced, it is our clients' position that there are no measures to implement that will address the issues they are experiencing, other than for them to abandon 20% of their land.

We understand that the Council has appointed a consultant to try and achieve a solution to the ongoing issues. This consultant has yet to contact our clients and it is unclear what his role and remit is in this matter, but our clients are concerned that there are discussions being had without their input as the main stakeholder in this matter.

The Council has suggested the "simple solution" for our clients to fence the Road, which is completely at odds with the practical reality of what has happened on the land and is likely to continue if further fencing is erected. The Council's decision on

23 January 2019 without proper regard to the ongoing impact of the Road staying open and the risks that this poses to both members of the public and our clients.

#### Outcome Sought

Ultimately, our clients' position is that the part of Craigbourne Road which is on their land should be closed. It is our view that the requirements of s.14 of the Local Government (Highways) Act 1982 (the Act) are met and that the Council should reconsider this matter again, taking into account the matters raised in this letter.

For convenience, s.14(1) is as follows:

If, in the opinion of the corporation, a local highway or part of a local highway should be diverted or closed for the public benefit, in the interests of public safety or because of lack of use...

The most thorough analysis of the meaning of this section is by then Chief Magistrate Shott in Listers Land and Golconda Road.1

With respect to the Chief Magistrate, it is our opinion that the parts of this decision dealing with whether this is a two limbed test or a three limbed test, would not be followed today. As you would know, there has been a substantial shift in the authorities from the High Court regarding statutory interpretation subsequent to the Listers Land and Golconda Road decision.<sup>2</sup> The focus is now on the text, context and purpose of legislation.<sup>3</sup> An historical review of past legislation is no longer encouraged as an approach to the interpretation of current legislation.

It follows, in our firm view, that only one of the three matters listed in s.14 must be satisfied in order to close a highway.4 Regardless, we say that there are two of the

Reference pursuant to the Local Government (Highways) Act 1982 section 14: Listers Lane and Golconda Road, Scottsdale, Tasmania [2006] TASMC 4

<sup>&</sup>lt;sup>2</sup> Including Alcan (NT) Alumina Pty Ltd v Commissioner of Territory Revenue (2009) 239 CLR 27; Zheng v Cai (2009) 239 CLR 446; Lacey v Attorney-General (Qld) (2011) 242 CLR 573; Certain Lloyd's Underwriters Subscribing to Contract No IH00AAQS v Cross (2012) 248 CLR 378

<sup>&</sup>lt;sup>3</sup> Sultan Holdings Pty Ltd v John Fuglsang Developments Pty Ltd [2017] TASFC 14 at [49]

<sup>&</sup>lt;sup>4</sup> We have successfully made an application for a road to be closed for the Break O'Day Council based only on the public benefit limb. (Magistrates Court of Tasmania, Administrative Appeals Div, file no. M/2018/1371). An order was made in those proceedings on 27 June 2018, providing the Court's authorisation to close part of Parkside Avenue. The justification provided was that closure of that road would allow a development to take place on that land, which would encourage tourism and provide a boost to the community.

matters in s.14 which are satisfied: public benefit and public safety. Your firm has already acknowledged in the advice provided by your firm to the Council on 6 November 2018, at [5.4], that there is a sufficient basis to close the road on these grounds.

Clearly, the "public benefit" element in s.14 is broad. In every other respect, the Council (as "the corporation") under the Act has broad powers to open, maintain and regulate "highways" as it sees fit. It follows that the phrase "public benefit" should be interpreted in that context. The Council is the entity which is best suited to assess the needs and requirements of the public, and to assess the costs and benefits of keeping the relevant part of Craigbourne Road open.

It should, in our view, take into account the fact that:

- keeping the Road open has a significant financial impact on our clients which they are powerless to prevent in a practical way;
- our clients are not able to be supported in any meaningful way by Tasmania Police, and the law of trespass provides no effective control for the actions which have taken place on their land;
- the legislative regime provides our clients with no power to require the Council to take steps to fence and maintain that fencing – it is their burden alone;
- our clients will not gain anything, as such, by the closure of the Road –
  other than to be able to enjoy the rights to use their land as any landowner
  should be able to do. To this extent, there is no private benefit to them by
  the Road being closed, merely removing the negative impacts of the Road
  remaining open;
- the closure of the Road could be carried out by our clients by placing a physical barrier which could not be crossed, at the point of entry;
- while there was a substantial resistance to the closure of the Road presented to the Council,<sup>5</sup> it is understood that this level of interest is not reflected in the number of people who actually use the Road;<sup>6</sup>

Our clients are concerned about the impact of some incorrect information which was circulating, including that the road closure would prevent access to the Dam entirely – we can address this further, if required

For example, there were people who reside in Canada who signed the petition

members of the public have not respected our clients' private land rights and it is unreasonable for them to push for the Road to remain open while having the intention to continue to abuse that right.

We note the Council's concerns about funding an application to the Magistrates Court if the Council decides to close Craigbourne Road. Our client is prepared to pay the Council's reasonable legal fees.

Could you please pass on this request to the Council. We understand that this matter is already on the agenda to be discussed on 11 December 2019.

If you would like to discuss this matter further, please contact us.

Yours faithfully Simmons Wolfhagen

Karen Abey

Managing Associate | Local Government, Planning & Development Law karen.abey@simwolf.com.au

#### 17.2.5 ELECTED MEMBER STATEMENTS

An opportunity was provided for elected members to brief fellow Councillors on issues not requiring a decision.

#### **Deputy Mayor E Batt**

• Midland Highway Safety Review - Advice that the Mayor and Deputy Mayor received a briefing from the Minister for Infrastructure and Transport (Hon M Ferguson MHA) on 10<sup>th</sup> December 2019 regarding the outcome(s) of the safety review of the Midland Highway/Highland Lakes Road intersection. A report is to be released this week outlining the findings. It was indicated that there were no major changes anticipated or resulting from the review.

#### **DECISION**

Moved by Clr K Dudgeon, seconded by Clr A Bisdee OAM

THAT the information be received.

#### **CARRIED**

Councillor	Vote FOR	Vote AGAINST
Mayor A Green	$\sqrt{}$	
Deputy Mayor E Batt	$\checkmark$	
Clr A Bantick	√	
Clr A E Bisdee OAM	$\sqrt{}$	
Clr K Dudgeon	√	
Clr R McDougall	<b>√</b>	

#### 17.3 Finances

#### Strategic Plan Reference(s) 6.3.1, 6.3.2 & 6.3.3

Community's finances will be managed responsibly to enhance the wellbeing of residents / Council will maintain community wealth to ensure that the wealth enjoyed by today's generation may also be enjoyed by tomorrow's generation / Council's financial position will be robust enough to recover from unanticipated events, and absorb the volatility inherent in revenues and expenses.

### 17.3.1 MONTHLY FINANCIAL STATEMENT (PERIOD ENDING 30 NOVEMBER 2019)

Nil.

### 18. MUNICIPAL SEAL

Nil.

# 19. CONSIDERATION OF SUPPLEMENTARY ITEMS TO THE AGENDA

# 19.1 NATIONAL REDRESS SCHEME FOR INSTUTIONAL CHILD SEXUAL ABUSE (NATIONAL REDRESS SCHEME) – MEMORANDUM OF UNDERSTANDING WITH THE TASMANIAN GOVERNMENT

**Author:** GENERAL MANAGER (TIM KIRKWOOD)

Date: 11 DECEMBER 2019

#### Enclosure(s):

Memorandum of Understanding on the participation of local councils in the National Redress Scheme for Institutional Child Sexual Abuse.

#### **ISSUE**

Council to endorse participation in the National Redress Scheme and formally sign the Memorandum of Understanding with the Tasmanian Government.

#### **BACKGROUND**

This issue was initially discussed by Council at its meeting held in July 2019. The Agenda included the following extract from a joint letter written by the Minister for Local Government and the Minister for Justice:

"Dear Mayor

As you would be aware, since I November 2018 the Tasmanian Government has been participating in the National Redress Scheme for Institutional Child Sexual Abuse (National Redress Scheme).

The National Redress Scheme is underpinned by an intergovernmental agreement and provides an opportunity for victims of child sexual abuse in an institutional setting to make an application to the National Redress Scheme for redress instead of pursuing onerous civil litigation.

The National Redress Scheme involves three key components:

- I. A monetary payment of up to \$150 000;
- 2. Access to counselling and psychological care services; and
- 3. The opportunity for a direct personal response (such as an apology or meeting with a senior official of the responsible organisation).

All state and territory governments have now commenced participation in the National Redress Scheme and progressively non-government institutions are coming on board. Participation in the National Redress Scheme is voluntary and all organisations have been urged to consider their potential liability for child sexual abuse.

The Australian Government has called on states and territories to engage with local government and encourage their participation in the National Redress Scheme. All states and territories have undertaken, or are currently undertaking, engagement

with their respective local government sector. The Victorian local councils are now participating in the National Redress Scheme.

In Tasmania, local government has undertaken a variety of child-related activities such as delivery of child care services, youth programs, holiday programs and child recreational services (e.g. pools and sports centres). Many of these services have since been divested to the private and non-government sector but a number continue to be delivered directly by local government. Local government employs staff to run facilities and/or deliver services to children and young people, and their employees interact with children and young people in a variety of contexts.

As with all institutions involved with child-related services, local government is exposed to potential liability (in particular for the actions of its employees) and may be the subject of some claims of institutional child sexual abuse through the National Redress Scheme.

The Tasmanian Government is considering allowing local councils to participate under the auspice of the Tasmanian Government without the need to undertake individual steps to join the Scheme. This requires the Tasmanian Government declaring Tasmanian local councils 'State Institutions' specifically for the purposes of the National Redress Scheme for Institutional Child Sexual Abuse Act 2018 (Cth).

In practice, local government claims will be received like claims against a Tasmanian Government Agency and processing will be coordinated by the Department of Justice.

Under this proposal, local councils will have a clear mechanism to redress any sexual abuse that has occurred within their institutions in the past.

A draft Memorandum of Understanding has been prepared for your consideration. Two of the key features of this arrangement would be that the Tasmanian Government will not seek contribution to the Department of Justice's administrative costs arising from the coordination and management of local council's claims, and the Tasmanian Government will underwrite the redress liability for local government as calculated by the Scheme Operator for individual claims and seek payment in arrears consistent with the Scheme's arrangements."

In terms of local government's involvement in the National Redress Scheme, it should be acknowledged that local government has (and continues) to undertake a variety of child related activities. In the case of the Southern Midlands Council, this includes youth-related programs; holiday programs; and child recreational services (e.g. pool etc.).

#### **DETAIL**

Council, at its meeting held in July 2019, resolved as follows:

"THAT

- a) the information be received:
- b) Council endorse 'in-principle' participation in the National Redress Scheme; and
- c) Council further consider the draft Memorandum of Understanding (MOU) once finalised by the Local Government Association of Tasmania, noting that the MOU will be entered into at the Association level (as opposed to be signed by individual Councils)."

Councillors will note from the above decision that it was envisaged that the Memorandum of Understanding would be between the Local Government Association of Tasmania and the Tasmanian Government, as opposed to being signed by individual Councils.

Advice has since been received that each participating Council will be a signatory to the MOU and arrangements are now being made to endorse and sign accordingly.

**Human Resources & Financial Implications –** The National Redress Scheme involves three key components:

- 1. A monetary payment of up to \$150,000 (per claim)
- 2. Access to counselling and psychological care services; and
- 3. The opportunity for a direct personal response (such as an apology or meeting with a senior official of the responsible organisation).

The draft Memorandum of Understanding states that the Tasmanian Government will not seek contribution to the Department of Justice's administrative costs arising from the coordination and management of local council's claims, and the Tasmanian Government will underwrite the redress liability for local government as calculated by the Scheme Operator for individual claims and seek payment in arrears consistent with the Scheme's arrangements.

Community Consultation & Public Relations Implications – positive implications.

**Policy Implications – Policy position.** 

**Priority - Implementation Time Frame –** Ongoing.

#### **RECOMMENDATION**

THAT:

- a) the information be received; and
- b) Council formally consent to participating in the National Redress Scheme as a 'state institution' which will be underpinned by a Memorandum of Understanding between the State of Tasmanian and individual Tasmanian Councils; and
- c) Council endorse signing the Memorandum of Understanding.

#### DECISION

Moved by Clr R McDougall, seconded by Clr K Dudgeon

#### **THAT**

- a) the information be received; and
- b) Council formally consent to participating in the National Redress Scheme as a 'state institution' which will be underpinned by a Memorandum of Understanding between the State of Tasmanian and individual Tasmanian Councils; and
- c) Council endorse signing the Memorandum of Understanding.

#### **CARRIED**

Councillor	Vote FOR	Vote AGAINST
Mayor A Green	$\checkmark$	
Deputy Mayor E Batt	$\checkmark$	
Clr A Bantick	√	
Clr A E Bisdee OAM	$\checkmark$	
Clr K Dudgeon	<b>√</b>	
Clr R McDougall	$\checkmark$	

Clr A Bisdee OAM left the meeting at 4.19 p.m.

#### **ENCLOSURE**

Agenda Item 19.1



Memorandum of Understanding on the participation of local councils in the National Redress Scheme for Institutional Child Sexual Abuse

Page 1 of 12 Ver 0.b

#### Recitals

- The Parties enter into this Memorandum of Understanding (MoU) in recognition of the importance of the National Redress Scheme for Institutional Child Sexual Abuse. This Agreement is an acknowledgment that sexual abuse suffered by children in institutional settings is wrong and should not have happened.
- The Parties agree the objective of providing redress for survivors of child sexual abuse
  is to recognise and alleviate the impact of past institutional child sexual abuse and
  related abuse, and to respond to the recommendations contained in the Redress ad
  Civil Litigation Report of the Royal Commission into Institutional Responses to Child
  Sexual Abuse.
- This MoU represents the cooperation between Parties on the participation in the National Redress Scheme and sets out the roles and responsibilities of the Parties under the National Redress Scheme.
- 4. This MoU is to be read in conjunction with the National Redress Scheme for Institutional Child Sexual Abuse Act 2018 (Cth) and other related legislation.
- The Minister for Justice or the Minister with portfolio responsibility for the National Redress Scheme and Lord Mayors are authorised to agree to amendments to this MoU in accordance with Part 5 – Governance Arrangements.

## **PART I – Operative Provisions**

#### **Parties**

- 6. This MoU is between:
  - a) the State of Tasmanian (the "State"); and
  - b) the local councils, being:

Break O'Day Council

**Brighton Council** 

**Burnie City Council** 

Central Coast Council

Central Highlands Council

Circular Head Council

Clarence City Council

Derwent Valley Council

Devonport City Council

Dorset Council

Flinders Council

George Town Council

Page 2 of 12 Ver 0.b Glamorgan - Spring Bay Council

Glenorchy City Council

Hobart City Council

Huon Valley Council

Kentish Council

Kingborough Council

King Island Council

Latrobe Council

Launceston City Council

Meander Valley Council

Northern Midlands Council

Sorell Council

Southern Midlands Council

Tasman Council

Waratah-Wynyard Council

West Coast Council

West Tamar Council

(Together, "the Parties")

#### Term of this MoU

- This MoU will commence for each Party as soon as it is signed by them. This may
  occur after the commencement date of the National Redress Scheme. This MoU will
  expire on 30 June 2028, unless terminated earlier or extended as agreed in writing by
  the Parties.
- Commitments under this MoU which refer to participating government institutions, only apply to Parties that have participating government institutions declared.

#### **Enforceability**

The Parties do not intend any of the provisions of this MoU to be legally enforceable.
 However, that does not lessen the Parties' commitment to this MoU.

#### Delegations

- 11. The Minister for Justice or the relevant Minister with portfolio responsibility for the National Redress Scheme is authorised to agree to amendments to this MoU and schedules to this MoU in accordance with Part 5 – Governance Arrangements.
- Respective Mayors are authorised to agree to amendments to this MoU and schedules to this MoU in accordance with Part 5 – Governance Arrangements.

Page 3 of 12

#### **Definitions**

- 13. In this MoU, unless the contrary appears:
  - where a word or phrase has a defined meaning, any grammatical form of that word has a corresponding meaning,
  - a reference to legislation or a legislative provision includes a reference to any amendment, substitution or re-enactment of that legislation or provision, and
  - c) the singular includes the plural and vice versa.
- Terms in this MoU will have the same meaning as in Scheme legislation.
- 15. In this MoU, unless the contrary appears:

#### Confidential Information means information that:

- i. The Parties know, or ought to know is confidential, or
- The Parties agree in writing after the commencement of this MoU is confidential information for the purpose of this MoU.

For the avoidance of doubt, Confidential Information does not include Protected Information as defined in the National Redress Scheme for Institutional Child Sexual Abuse Bill 2018. An example of Confidential Information would be a policy position shared by a Party on an issue that has arisen in the course of the Scheme.

The assessment framework policy guidelines for the monetary redress payment is Confidential Information.

#### Scheme legislation means:

- the National Redress Scheme for Institutional Child Sexual Abuse Act 2018
   (Cth) (the National Redress Scheme Act)
- the National Redress Scheme for Institutional Child Sexual Abuse Rules 2018 (the Rules), and
- iii. the National Redress Scheme for Institutional Child Sexual Abuse (Commonwealth Powers) Act 2018 (Tas).

#### PART 2 - Objectives

#### Role and purpose of this MoU

- 16. This MoU provides the foundation for governments to work together to implement the Scheme. This MoU will be signed by any local council that seeks to become a participating state institution for the purposes of the Scheme.
- 17. In addition, this MoU provides Parties with the framework for delivering the Scheme by setting out:
  - a) roles and responsibilities of the State and participating local councils;
  - b) governance arrangements;
  - c) financial arrangements;

Page 4 of 12 Ver 0.b

- d) implementation arrangements; and
- e) Scheme operational arrangements.

#### Objects of the Redress Scheme

- 18. The National Redress Scheme Act set out the objects of the Scheme.
- 19. The main objects of the Scheme are to recognise and alleviate the impact of past institutional child sexual abuse and related abuse, and provide justice for the survivors of that abuse.

### PART 3 - Roles and Responsibilities

#### Shared roles and responsibilities

- The State and local councils which have had participating government institutions declared will:
  - work collaboratively to deliver redress from participating institutions to eligible survivors;
  - share information and data, subject to this MoU and privacy requirements, to promote a best practice and survivor-focused Scheme; and
  - identify and seek to resolve issues in a timely manner where Scheme arrangements are having unintended impacts.

#### Roles and responsibilities of the State

- 21. The State will:
  - a) introduce legislation to refer to the Commonwealth Parliament the text reference and the amendment reference, or adopt the relevant version of the National Redress Scheme Act once enacted and refer the amendment reference, in accordance with s 51 (xxxvii) of the Constitution;
  - administer the participation of the Parties to the Scheme through the State
     Department of Justice;
  - deliver direct personal responses to its survivors in accordance with the Direct Personal Response Framework;
  - d) deliver access to counselling and psychological care to survivors residing in Tasmania;
  - e) fulfil reporting obligations to the Scheme; and
  - f) fulfil agreed financial obligations in accordance with Part 6 Financial Arrangements.

#### Roles and responsibilities of the local councils

- 22. The local councils will:
  - deliver direct personal responses to its survivors in accordance with the Direct Personal Response Framework;

Page 5 of 12

- fulfil information sharing and reporting obligations required under the National Redress Scheme to the State; and
- fulfil agreed financial obligations in accordance with Part 6 Financial Arrangements.

# PART 4 – IMPLEMENTATION ARRANGEMENTS Reporting

- 23. The State will provide local councils which have had claims made under the Scheme with an individual quarterly report on applications made under the Scheme that relate to their participating institutions, including information on:
  - a) the number of completed applications,
  - b) the number of completed internal reviews of decisions,
  - c) the proportion of affirmed decisions,
  - d) the proportion of accepted offers,
  - the number of applicants that have been determined not entitled to redress under the criminal convictions policy, and
  - f) the number of applications to be processed.

#### **Confidential Information**

- Subject to clause 25, a Party must not disclose Confidential Information to anyone, without the prior written consent of the Party that provided them with the information.
- 25. A Party can disclose Confidential Information to the extent that it:
  - is disclosed to its internal management personnel, solely to enable effective management and/or auditing of the Scheme;
  - is shared within a Party, or with another agency, where this serves the State's or local council's legitimate interests;
  - is authorised or required by law to be disclosed, or
  - d) is in the public domain otherwise than due to a breach of this MoU.
- 26. Where a Party discloses Confidential Information to another person under clause 25 they must:
  - a) notify the receiving person that the information is confidential; and
  - not provide the information unless the receiving person agrees to keep the information confidential.
- 27. A Party receiving Confidential Information will take all reasonable steps to ensure that the Confidential Information of the other Party is protected at all times from any unauthorised use or access and to immediately notify the other Party if the receiving Party becomes aware of any unauthorised access to, or use or disclosure of Confidential Information.

Page 6 of 12

#### **Privacy**

 In exchanging information under this MoU, officials need to be aware of their obligations under privacy legislation.

#### PART 5 - GOVERNANCE

#### Variation of this MoU

 This MoU, and schedules to this MoU, may be amended at any time by agreement in writing by all the Parties.

#### Review of this MoU

The Parties may review the operation and objectives of this MoU following the review
of the Scheme outlined in the Scheme legislation, or as otherwise agreed by the
Parties.

#### Withdrawal and Termination of this MoU

- 31. The Parties agree that withdrawal from this MoU will be a measure of last resort.
- A Party that ceases to be a declared participating state institution under the Scheme legislation immediately ceases to be a Party to this MoU.
- 33. A Party to the MoU may indicate its intent to withdraw from this MoU at any time by notifying all other Parties in writing of its intention to do so. A Party that proposes to withdraw will give at least three months' notice of its intention to withdraw.
- 34. Following notification of a Party's intention to withdraw from this MoU under clause 33, the terms of withdrawal, including the date on which the Party will cease to be a Party, and arrangements necessary because of the withdrawal, will be negotiated in good faith and agreed between the State and the Party intending to withdraw from this MoU.
- 35. If a Party withdraws, this MoU will continue between all remaining Parties.

#### Counterparts

 This MoU may be executed in any number of counterparts. All counterparts, taken together, constitute this MoU. A Party may execute this MoU by signing any counterpart.

#### **Dispute Resolution**

- 37. Any Party may give notice in writing to other Parties of a dispute under this MoU.
- 38. Officials of relevant Parties will attempt to resolve any dispute in the first instance.
- If a dispute is unable to be resolved by officials, it may be escalated to the Minister for Justice or relevant Minister with responsibility for redress and Lord Mayors.

#### **Ministerial Declarations**

 Local councils will declare the participating local council institutions as participating State institutions.

Page 7 of 12

- Local councils are required to specify which local government institutions they agree to being declared under the Scheme, in accordance with the Scheme Legislation, and may do this by specifying a list of institutions by class.
- 42. The State will arrange the Commonwealth Minister responsible for redress to declare the specified local government institutions as participating institutions where the relevant requirements are met. The Minister's declaration will be in the form of a notifiable instrument (which is not disallowable).

#### PART 6 - FINANCIAL ARRANGEMENTS

- 43. The Scheme operates on a 'responsible entity pays' basis, as recommended by the Royal Commission into Institutional Responses to Child Sexual Abuse. Parties will fund the cost of providing redress to each eligible survivor for whom one of their participating government institutions is responsible. This includes the monetary payment, access to CPC and costs associated with delivering direct personal responses.
- 44. Participating local government institutions that are determined to be responsible for abuse will pay the Commonwealth Government administrative charge, set at 7.5 per cent of the total value of the institution's gross liability for redress payments made in relation to that abuse in each quarter.
- 45. Participating local government institutions, will also be required to pay a per-claim contribution towards legal support costs, delivered by the Scheme's legal support services. This amount will be \$1,000 for each claim for which the institution is the only liable participating institution, or a portion of the \$1,000 contribution proportionate to the institution's share of the redress payment where it is jointly responsible for providing redress with another institution or institutions. This amount does not include any GST, and no GST will be charged. These costs are directly attributable to supporting eligible applicants to access legal support.
- 46. The State will not seek a contribution from participating local government institutions to the State's administrative costs arising from the coordination and management of local government institution claims.
- The State will underwrite participating local government institutions as assessed by the Scheme Operator and levy participating local government institutions accordingly.
- 48. Parties will be invoiced in arrears on a quarterly basis. The quarterly invoice will include the total amount owed and the total number of applicants who have been paid in the quarter broken down by CPC contribution, redress payment, legal support contribution and administrative charge along with details for payment.
- 49. The Parties note that the per-claim administrative charge will be reviewed by the Commonwealth Government in accordance with the requirements under the Scheme legislation to ensure it accurately reflects the costs being recovered.

#### PART 7 – THE SCHEME

 The National Redress Scheme Act establishes the National Redress Scheme for Institutional Child Sexual Abuse. It provides the legislative basis for entitlement.

> Page 8 of 12 Ver 0.b

participation, how to obtain redress, offers and acceptance of redress, provision of redress, funding, funder of last resort and other administrative matters.

#### Responsibility for redress

51. A participating institution will be responsible for redress if the abuse occurred in circumstances where the institution is, or should be treated as being, primarily or equally responsible for the abuse.

#### Release from civil liability

- 52. Survivors receiving redress under the Scheme will be required to release the responsible participating institution(s), their associates and the officials of these institutions (other than the abuser) from all civil liability in relation to all instances of child sexual abuse, and related non-sexual abuse within scope of the Scheme. This will be a condition of accepting any components of redress under the Scheme.
- 53. Where a participating institution has been released from civil liability either at common law or under another payment scheme in relation to the abuse they have been found liable for under the Scheme, then that release and any confidentiality provisions, cannot be relied upon for the limited purpose of determining the payment amount that a survivor may be entitled to under the Scheme.
- 54. Parties agree that their participating government institutions will waive their rights under prior releases to the extent necessary, and will not take action against survivors for failing to comply with the prior release simply on the basis that the survivor has applied for redress and notified the Scheme of information relevant to their application including a prior payment received. All other conditions under existing releases with survivors will remain.

#### Counselling and psychological care (CPC)

- 55. Parties agree that survivors found eligible under the Scheme, and who have signed the release from civil liability, will have the opportunity to access CPC to address the impact of their experience.
- 56. The State will provide access to CPC by delivering CPC services directly to survivors residing in Tasmania and receiving a tiered payment of \$1,250, \$2,500 or \$5,000 from responsible institutions for the provision of their services.

#### Direct personal response

- 57. Parties agree that survivors who are entitled to redress under the Scheme, and who have signed the release from civil liability, should have the opportunity to receive a direct personal response from the responsible participating institution(s), if they choose it.
- Parties that have had participating institutions declared agree to adhere to the National Redress Scheme for Institutional Child Sexual Abuse Direct Personal Response Framework 2018.

Page 9 of 12

Signed for and on behalf of the State of Tasmania by The Honourable Elise Archer MP Attorney-General and Minister for Justice Date 5 August 2019 Signed for and on behalf Signed for the and behalf the Break O'Day Council by Brighton Council by Cr Mick Tucker **Cr Tony Foster** Mayor of the Break O'Day Council Mayor of the Brighton Council Date Date Signed for and Signed for behalf the and on behalf Burnie City Council by Central Coast Council by **Ald Steven Kons** Cr Jan Bonde Mayor of the Burnie City Council Mayor of Central Coast Council Date Date Signed for and on behalf Signed for and behalf on the Central Highlands Council by Circular Head Council by **Cr Loueen Triffitt** Cr Daryl Quilliam Mayor of the Central Highlands Council Mayor of the Circular Head Council Date Date Signed for and on behalf of the Clarence City Signed for and on behalf of the Derwent Valley Council by Council by **Ald Doug Chipman** Cr Ben Shaw Mayor of the Clarence City Council Mayor of the Derwent Valley Council Date Date

> Page 10 of 12 Ver 0.b

<b>Signed</b> for and on behalf of the Devonport City Council by	<b>Signed</b> for and on behalf of the Dorset Coun by	
Ald Annette Rockliff Acting Mayor of the Devonport City Council	Cr Greg Howard Mayor of the Dorset Council	
Date	Date	
<b>Signed</b> for and on behalf of the Flinders Council by	<b>Signed</b> for and on behalf of the George To Council by	
Cr Annie Revie Mayor of the Flinders Council	Cr Bridget Archer Mayor of the George Town Council	
Date	Date	
Signed for and on behalf of the Glamorgan – Spring Bay Council by	Signed for and on behalf of the Glenorchy Council by	
<b>Cr Debbie Wisby</b> Mayor of the Glamorgan – Spring Bay Council	Ald Kristie Johnston Mayor of the Glenorchy City Council	
Date	Date	
Signed for and on behalf of the Hobart City Council by	Signed for and on behalf of the Huon Valle Council by	
Ald Anna Reynolds  Lord Mayor of the Hobart City Council	Cr Bec Enders Mayor of the Huon Valley Council	
Date	Date	
Signed for and on behalf of the Kentish Council by	Signed for and on behalf of the Kingboroug City Council by	
Cr Tim Wilson Mayor of the Kentish Council	Cr Dean Winter Mayor of the Kingborough City Council	
Date	Date	
Signed for and on behalf of the King Island		
Council by	<b>Signed</b> for and on behalf of the Latrobe Counc by	
Cr Julie Arnold Mayor of the King Island Council	Cr Peter Freshney Mayor of the Latrobe Council	
Date	Date	
	Page 11 of 12 Ver 0.b	

<b>Signed</b> for and on behalf of the Launceston City Council by	Signed for and on behalf of the Meander Vall Council by	
Ald Albert van Zetten Mayor of the Launceston City Council	Cr Wayne Johnston Mayor of the Meander Valley Council	
Date	Date	
<b>Signed</b> for and on behalf of the Northern Midlands Council by	Signed for and on behalf of the Sorell City Council by	
Cr Mary Knowles Mayor of the Northern Midlands Council	Cr Kerry Vincent Mayor of the Sorell Council	
Date	Date	
<b>Signed</b> for and on behalf of the Southern Midlands Council by	<b>Signed</b> for and on behalf of the Tasman Council by	
Cr Alex Green Mayor of the Southern Midlands Council	Cr Kelly Spaulding Mayor of the Tasman Council	
Date	Date	
Signed for and on behalf of the Waratah Wynyard Council by	Signed for and on behalf of the West Coast Council by	
Cr Robert Walsh Mayor of the Waratah Wynyard Council	Cr Phil Vickers Mayor of the West Coast Council	
Date	Date	
Signed for and on behalf of the West Tamar Council by		
Cr Christina Holmdahl Mayor of the West Tamar Council		
Date		

Page 12 of 12 Ver 0.b

#### **DECISION**

Moved by Deputy Mayor E Batt, seconded by Clr K Dudgeon

THAT in accordance with Regulation 15 of the *Local Government (Meeting Procedures) Regulations 2015*, the following items are to be dealt with in Closed Session.

Matter	Local Government (Meeting Procedures) Regulations 2015 Reference
Closed Council Minutes - Confirmation	15(2)
Applications for Leave of Absence	15(2)(h)
Property Matter – Kempton	15(2)
Tender - Woodsdale Road Bridge, over the Nutting Garden Rivulet	15(2)(d)

#### **CARRIED**

Councillor	Vote FOR	Vote AGAINST
Mayor A Green	√	
Deputy Mayor E Batt	$\checkmark$	
Clr A Bantick	√	
Clr K Dudgeon	√	
Clr R McDougall	V	

#### **DECISION**

Moved by Clr R McDougall, seconded by Clr A Bantick

THAT in accordance with Regulation 15(2) of the *Local Government (Meeting Procedures) Regulations 2015*, Council move into Closed Session and the meeting be closed to members of the public.

Councillor	Vote FOR	Vote AGAINST
Mayor A Green	$\checkmark$	
Deputy Mayor E Batt	V	
Clr A Bantick	V	
Clr K Dudgeon	V	
Clr R McDougall	V	

## **CLOSED COUNCIL MINUTES**

#### 20. BUSINESS IN "CLOSED SESSION"

In accordance with the Local Government (Meeting Procedures) Regulations 2015, the details of the decision in respect to this item are to be kept confidential and are not to be communicated, reproduced or published unless authorised by Council.

#### 20.1 CLOSED COUNCIL MINUTES - CONFIRMATION

Item considered in Closed Session in accordance with Regulation 15 (2) of the Local Government (Meeting Procedures) Regulations 2015.

#### 20.2 APPLICATIONS FOR LEAVE OF ABSENCE

Item considered in Closed Session in accordance with Regulation 15 (2)(h) of the Local Government (Meeting Procedures) Regulations 2015.

#### 20.3 PROPERTY MATTER - KEMPTON

Item considered in Closed Session in accordance with Regulation 15 (2) of the Local Government (Meeting Procedures) Regulations 2015.

## 20.4 TENDER – WOODSDALE ROAD BRIDGE, OVER THE NUTTING GARDEN RIVULET, BRIDGE B3968

#### **DECISION**

Moved by Clr A Bantick, seconded by Clr R McDougall

#### **THAT Council**

- 1. Receive and note the report
- 2. Endorse the processes undertaken;
- 3. Accept the Tender received from TasSpan Pty Ltd for the sum of \$142,936.00 excl. GST; and
- 4. Sign and seal the Formal Instrument of Agreement with TasSpan Pty Ltd for the contractual requirements detailed in the Request For Tender 04/2019 and provided in their Tender submission, for the total sum of \$142,936.00 excl. GST; and
- 5. In accordance with the *Local Government (Meeting Procedures) Regulations* 2015 Regulation 15 (8), Council resolve that the decision made in respect to this matter be released to the public.

#### **CARRIED**

Councillor	Vote FOR	Vote AGAINST
Mayor A Green	√	
Deputy Mayor E Batt	√	
Clr A Bantick	√	
Clr K Dudgeon	V	
Clr R McDougall	V	

### **DECISION**

Moved by Clr K Dudgeon, seconded by Clr A Bantick

THAT Council move out of "Closed Session".

## **CARRIED**

Councillor	Vote FOR	Vote AGAINST
Mayor A Green	$\checkmark$	
Deputy Mayor E Batt	$\checkmark$	
Clr A Bantick	√	
Clr K Dudgeon	$\checkmark$	
Clr R McDougall	<b>√</b>	

## **OPEN COUNCIL MINUTES**

## 21. CLOSURE

The meeting closed at 4.35 p.m.