PUBLIC COPY



AGENDA ORDINARY COUNCIL MEETING

Wednesday, 27th March 2019 10.00 a.m.

Levendale Hall 1325 Woodsdale Road, Levendale

INDEX

1.	PRAY	ERS	6
2.	ATTE	NDANCE	6
3.	APOL	OGIES	6
4.	MINU	TES	6
4. 4. 4.	2 S 2.1 S 2.2 S 3 J 3.1 J	Ordinary Council Minutes Special Committees of Council Minutes Special Committees of Council - Receipt of Minutes Special Committees of Council - Endorsement of Recommendations Ioint Authorities (Established Under Division 4 Of The Local Government Act 1993). Ioint authorities - Receipt of Minutes Ioint Authorities - Receipt of Reports (Annual & Quarterly)	7 7 7 8 8
5.	NOTIF	FICATION OF COUNCIL WORKSHOPS	9
6.	COUN	ICILLORS – QUESTION TIME	10
6. 6.	1 (2 (QUESTIONS (ON NOTICE) QUESTIONS WITHOUT NOTICE	10 11
7.	DECL	ARATIONS OF PECUNIARY INTEREST	12
8.	CONS	IDERATION OF SUPPLEMENTARY ITEMS TO THE AGENDA	13
9.	PUBL	IC QUESTION TIME (SCHEDULED FOR 12.30 PM)	14
9.1	PER	RMISSION TO ADDRESS COUNCIL	14
10. LOC		TIONS OF WHICH NOTICE HAS BEEN GIVEN UNDER REGULATION 16 (5) OF VERNMENT (MEETING PROCEDURES) REGULATIONS 2015	
11.	PL/	UNCIL ACTING AS A PLANNING AUTHORITY PURSUANT TO THE LAND USE ANNING AND APPROVALS ACT 1993 AND COUNCIL'S STATUTORY LAND US ANNING SCHEME	
11.1 1 11.2 11.3 11.4	1.1.1 SUI MU	VELOPMENT APPLICATIONS Development Application (DA 2019/07) for Domestic animal breeding, boarding of training (15 Greyhounds) at 23B Blackbrush Road, Mangalore, owned by A & G Townsend and M & M Collis BDIVISIONS NICIPAL SEAL (PLANNING AUTHORITY) ANNING (OTHER)	r 24 39 39
12 .		ERATIONAL MATTERS ARISING (STRATEGIC THEME – INFRASTRUCTURE)	
12.1			
	2.1.1	Broadmarsh Community Meeting plus reduction of the speed limit through the villa	age of
12.2 12.3 12.4 12.5 12.6 12.7 12.8 12.9 12.1 12.1	WAI LIGH BUII SEV DRA WAS INFO	Broadmarsh DGES LKWAYS, CYCLE WAYS AND TRAILS HTING LDINGS VERS / WATER AINAGE STE DRMATION, COMMUNICATION TECHNOLOGY DFFICER REPORTS – INFRASTRUCTURE & WORKS Manager – Infrastructure & Works Report	54 54 54 54 54 54 54 54 54 55
13.	OP	ERATIONAL MATTERS ARISING (STRATEGIC THEME – GROWTH)	56
13.3 1 .	Res Tol 3.<i>2.1</i>	SIDENTIAL URISM Updating Of The Oatlands Tourism Brochures SINESS Economic Development & Tourism Strategy (Workshop Outcomes) Proposed Development Of An Oatlands Structure Plan	56 57 57 69 69

Southern Midlands Council Agenda – 27 March 2019

13.4	INDUSTRY	77
14.	OPERATIONAL MATTERS ARISING (STRATEGIC THEME –LANDSCAPES)	78
14.1 <i>14.2</i> <i>14.2</i> <i>14.3</i> 14.4 14.5	NATURAL	78 80 80 81 81
15.	OPERATIONAL MATTERS ARISING (STRATEGIC THEME – LIFESTYLE)	82
15.1 15.2 15.3 15.4 15.5 15.6 15.7 15.8 15.9 15.10	COMMUNITY HEALTH AND WELLBEING	82 82 82 82 82 82 82 83 83
16.	OPERATIONAL MATTERS ARISING (STRATEGIC THEME – COMMUNITY)	84
16.1 16.2	CAPACITY	84
16.3	CONSULTATION & COMMUNICATION	84
-		
16.3 17. 17.1 17.2 17.2. 17.2. 17.2. 17.2. 17.2. 17.2. 17.2. 17.2. 17.2. 17.3 17.3.	 CONSULTATION & COMMUNICATION. OPERATIONAL MATTERS ARISING (STRATEGIC THEME – ORGANISATION) IMPROVEMENT. SUSTAINABILITY	85 86 92 92 .102 .101 .102 .111 .121 .122 .122
16.3 17. 17.1 17.2 17.2. 17.3. 17.3. 18.	 CONSULTATION & COMMUNICATION OPERATIONAL MATTERS ARISING (STRATEGIC THEME – ORGANISATION) IMPROVEMENT	85 86 92 99 .102 .111 .121 .121 .122 .122 .130
16.3 17. 17.1 17.2 17.2. 17.2. 17.2. 17.2. 17.2. 17.2. 17.2. 17.2. 17.2. 17.3 17.3.	 CONSULTATION & COMMUNICATION OPERATIONAL MATTERS ARISING (STRATEGIC THEME – ORGANISATION) IMPROVEMENT	85 86 92 99 .102 .102 .111 .122 .121 .122 .122 .130 walore
16.3 17. 17.1 17.2 17.2. 17.3. 17.3. 18.	 CONSULTATION & COMMUNICATION OPERATIONAL MATTERS ARISING (STRATEGIC THEME – ORGANISATION) IMPROVEMENT	85 86 92 92 99 .102 .111 .116 .121 .122 .122 .122 .130 malore .130
16.3 17.1 17.2 17.2 17.2 17.2 17.2 17.2 17.2 17.2 17.2 17.2 17.3 17.3 17.3 18. 18.1	 CONSULTATION & COMMUNICATION. OPERATIONAL MATTERS ARISING (STRATEGIC THEME – ORGANISATION) IMPROVEMENT	85 86 92 99 .102 .111 .121 .121 .122 .122 .122 .130 .130 .134
16.3 17.1 17.2 17.2 17.2 17.2 17.2 17.2 17.2 17.2 17.2 17.3 17.3 17.3 17.3 18. 18. 19.	CONSULTATION & COMMUNICATION OPERATIONAL MATTERS ARISING (STRATEGIC THEME – ORGANISATION) IMPROVEMENT. SUSTAINABILITY. 1 Local Government Shared Services update (Standing Item – Information Only). 2 Ordinary Council Meetings – Meeting Commencement Times 3 Local Government Association Of Tasmania - General Management Committee Elections 4 Southern Midlands Council - Customer Service Charter (Review) 5 Request For Fee Review – Broadmarsh & Elderslie Progress Association Inc 6 'The Southern Midlands - A History' Book 7 Tabling of Documents. FINANCES 1 Monthly Financial Statement (period ending 28 February 2019) MUNICIPAL SEAL Formal Signing/Sealing Of The Deed Of Agreement – Twin Arenas Project – Mang Recreation Ground. CONSIDERATION OF SUPPLEMENTARY ITEMS TO THE AGENDA. BUSINESS IN "CLOSED SESSION" Closed Council Minutes - Confirmation Applications for Leave of Absence Property Matter - Tunnack	85 86 92 99 .102 .102 .111 .121 .122 .122 .122 .130 .130 .136 .136 .136 .136



Dear Sir/Madam

NOTICE OF MEETING

Notice is hereby given that the next ordinary meeting of Council will be held on

Date:	Wednesday, 27 th March 2019
Time:	10.00 a.m.
Venue:	Levendale Hall, 1325 Woodsdale Road, Levendale

The Local Government Act 1993 section 65 provides the following:

- (1) A general manager must ensure that any advice, information or recommendation given to the council or a council committee is given by a person who has the qualifications or experience necessary to give such advice, information or recommendation.
- (2) A council or council committee is not to decide on any matter which requires the advice of a qualified person without considering such advice unless –
- (a) the general manager certifies, in writing
 - (i) that such advice was obtained; and
 - (ii) that the general manager took the advice into account in providing general advice to the council or council committee; and
- (b) a copy of that advice or, if the advice was given orally, a written transcript or summary of that advice is provided to the council or council committee with the general manager's certificate.

I therefore certify that with respect to all advice, information or recommendation provided to the Council in or with this Agenda:

- 1) The advice, information or recommendation is given by a person who has the qualifications or experience necessary to give such advice, information or recommendation; and
- 2) Where any advice is directly given by a person who does not have the required qualification or experience, that person has obtained and taken into account in that person's general advice, the advice from an appropriately qualified or experienced person.

Councillors please note:

Public Question Time has been scheduled for 12.30 p.m.

Yours faithfully

Mulucoo

Tim Kirkwood GENERAL MANAGER

OPEN COUNCIL AGENDA

1. PRAYERS

Rev Dennis Cousens to recite prayers.

2. ATTENDANCE

3. APOLOGIES

Mayor A O Green

4. MINUTES

4.1 ORDINARY COUNCIL MINUTES

The Minutes (Open Council Minutes) of the previous meeting of Council held on the 26th February 2019, as circulated, are submitted for confirmation.

DECISION		
Councillor	Vote FOR	Vote AGAINST
Mayor A O Green		
Deputy Mayor E Batt		
Clr A Bantick		
CIr A E Bisdee OAM		
Clr K Dudgeon		
Clr D F Fish		
Clr R McDougall		

4.2 SPECIAL COMMITTEES OF COUNCIL MINUTES

4.2.1 SPECIAL COMMITTEES OF COUNCIL - RECEIPT OF MINUTES

The Minutes of the following Special Committee of Council, as circulated, are submitted for receipt:

- Minutes Woodsdale Community Memorial Hall Management Committee 15th January 2019.
- Minutes Lake Dulverton & Callington Park Management Committee 12th March 2019.

RECOMMENDATION

THAT the minutes of the above Special Committee of Council be received.

DECISION		
Councillor	Vote FOR	Vote AGAINST
Mayor A O Green		
Deputy Mayor E Batt		
Clr A Bantick		
CIr A E Bisdee OAM		
Clr K Dudgeon		
Clr D F Fish		
CIr R McDougall		

4.2.2 SPECIAL COMMITTEES OF COUNCIL - ENDORSEMENT OF RECOMMENDATIONS

The recommendations contained within the minutes of the following Special Committee of Council are submitted for endorsement.

- Minutes Woodsdale Community Memorial Hall Management Committee 15th January 2019.
- Minutes Lake Dulverton & Callington Park Management Committee 12th March 2019.

RECOMMENDATION

THAT the recommendations contained within the minutes of the above Special Committee of Council be endorsed.

DECISION		
Councillor	Vote FOR	Vote AGAINST
Mayor A O Green		
Deputy Mayor E Batt		
Clr A Bantick		
CIr A E Bisdee OAM		
Clr K Dudgeon		
Clr D F Fish		
CIr R McDougall		

4.3 JOINT AUTHORITIES (ESTABLISHED UNDER DIVISION 4 OF THE LOCAL GOVERNMENT ACT 1993)

4.3.1 JOINT AUTHORITIES - RECEIPT OF MINUTES

The Minutes of the following Joint Authority Meetings, as circulated, are submitted for receipt:

- Southern Tasmanian Councils Authority Minutes (Draft) of Special Meeting held 18th March 2019.
- Southern Tasmanian Councils Authority (Waste Strategy South) Nil.

RECOMMENDATION

THAT the minutes of the above Joint Authority be received.

DECISION		
Councillor	Vote FOR	Vote AGAINST
Mayor A O Green		
Deputy Mayor E Batt		
Clr A Bantick		
CIr A E Bisdee OAM		
Clr K Dudgeon		
Clr D F Fish		
CIr R McDougall		

4.3.2 JOINT AUTHORITIES - RECEIPT OF REPORTS (ANNUAL & QUARTERLY)

Reports prepared by the following Joint Authorities, as circulated, are submitted for receipt:

Southern Tasmanian Councils Authority – Nil.

DECISION NOT REQUIRED

5. NOTIFICATION OF COUNCIL WORKSHOPS

In accordance with the requirements of the *Local Government (Meeting Procedures) Regulations 2015*, the Agenda is to include details of any Council workshop held since the last meeting.

One workshop has been held since the last Ordinary Meeting.

The workshop was held on the 5th March 2019 at the Council Chambers, Oatlands commencing at 9.00 a.m.

Attendance: Deputy Mayor E Batt, Clrs A Bantick, A E Bisdee OAM, K Dudgeon, D Fish and R McDougall.

Apologies: Mayor A O Green

Also in Attendance: T Kirkwood, A Benson, D Cundall and E Lang.

The purpose of the workshop was to:

- a) consider the possible scope (and parameters) of an 'Economic Development and Tourism Strategy'; and
- b) to advance the preparation of a draft consultancy brief to prepare same.

The Workshop considered an overall framework that could be adopted for this purpose.

The outcomes of the workshop are to be reported in a separate Agenda Item.

The Workshop concluded at approximately 11.30 a.m.

RECOMMENDATION

THAT the information be received.

DECISION		
Councillor	Vote FOR	Vote AGAINST
Mayor A O Green		
Deputy Mayor E Batt		
CIr A Bantick		
CIr A E Bisdee OAM		
Clr K Dudgeon		
Clr D F Fish		
CIr R McDougall		

6. COUNCILLORS – QUESTION TIME

6.1 QUESTIONS (ON NOTICE)

Regulation 30 of the *Local Government (Meeting Procedures) Regulations 2015* relates to Questions on notice. It states:

(1) A councillor, at least 7 days before an ordinary council meeting or a council committee meeting, may give written notice to the general manager of a question in respect of which the councillor seeks an answer at that meeting.

(2) An answer to a question on notice must be in writing.

The following question was submitted by CIr Rowena McDougall on 20 March 2019.

Q1. Heritage Hub Gallery - Could you provide a list to Council of all the artists and operators including business names and business owners and individuals who are exhibiting, displaying or consigning works, or who have done so since it opened, at the Heritage Hub in Oatlands? And the location of these businesses.

General Manager's response: (as prepared by A/Community Development Officer M Webster):

The Heritage Hub had what is referred as a 'soft opening' on Saturday 16th March 2019 & traded for three days so far. It reopens again Thursday, Friday and Sunday of this week. As I am still relying on a pool of local volunteers to staff it, the building does not have consistent days yet but will average 5 days across the week at present from 9 a.m. – 5 p.m. (The current days are Sunday, Monday, Tuesday, Thursday & Friday).

The official launch was initially set for 13th April 2019 as per the grant conditions for the restoration of the Commissariat, however this has been delayed until May.

As for current stockists/artisans/makers we have the following:

- Mary-Ann Orchard (Painter) Campbell Town
- Tania Burbury (Leather worker) Andover
- Andrew Wright Oatlands Mart (19th century Southern Midlands art) Oatlands
- Anthony & Emma Smith Crafty Devils (leather work, woven baskets) Gunns Plains
- Alan Townsend (Handmade wallpaper) Oatlands
- Window Display pieces for Heritage & Bullock festival from Brian & Lyn Fish, Jill Bloomfield (Oatlands). Posters to arrive soon.
- Promotional stock for Tanglewood Tuft puppet makers, NSW who until recently, lived in Tasmania.

Note: There is a small selection of leftover local made jams, relishes, honey wooden scoops & wooden spurtles from the Callington Mill visitor centre stock. Majority (if not all) sourced from within the heritage highway region. (Longford down to Mangalore).

6.2 QUESTIONS WITHOUT NOTICE

Section 29 of the *Local Government (Meeting Procedures) Regulations 2015* relates to Questions without notice.

It states:

"29. Questions without notice

(1) A councillor at a meeting may ask a question without notice -

(a) of the chairperson; or
(b) through the chairperson, of –
(i) another councillor; or
(ii) the general manager.

(2) In putting a question without notice at a meeting, a councillor must not -

(a) offer an argument or opinion; or
(b) draw any inferences or make any imputations –
except so far as may be necessary to explain the question.

(3) The chairperson of a meeting must not permit any debate of a question without notice or its answer.

(4) The chairperson, councillor or general manager who is asked a question without notice at a meeting may decline to answer the question.

(5) The chairperson of a meeting may refuse to accept a question without notice if it does not relate to the activities of the council.

(6) Questions without notice, and any answers to those questions, are not required to be recorded in the minutes of the meeting.

(7) The chairperson of a meeting may require a councillor to put a question without notice in writing.

An opportunity is provided for Councillors to ask questions relating to Council business, previous Agenda items or issues of a general nature.

7. DECLARATIONS OF PECUNIARY INTEREST

In accordance with the requirements of Part 2 Regulation 8 of the *Local Government* (*Meeting Procedures*) Regulations 2015, the chairman of a meeting is to request Councillors to indicate whether they have, or are likely to have, a pecuniary interest in any item on the Agenda.

Accordingly, Councillors are requested to advise of a pecuniary interest they may have in respect to any matter on the agenda, or any supplementary item to the agenda, which Council has resolved to deal with, in accordance with Part 2 Regulation 8 (6) of the *Local Government (Meeting Procedures) Regulations 2015*.

8. CONSIDERATION OF SUPPLEMENTARY ITEMS TO THE AGENDA

In accordance with the requirements of Part 2 Regulation 8 (6) of the *Local Government (Meeting Procedures) Regulations 2015*, the Council, by absolute majority may decide at an ordinary meeting to deal with a matter that is not on the agenda if the General Manager has reported –

- (a) the reason it was not possible to include the matter on the agenda; and
- (b) that the matter is urgent; and
- (c) that advice has been provided under section 65 of the Act.

RECOMMENDATION

THAT the Council resolve by absolute majority to deal with any supplementary items not appearing on the agenda, as reported by the General Manager in accordance with the provisions of the *Local Government (Meeting Procedures) Regulations 2015.*

DECISION	DECISION	
Councillor	Vote	Vote
	FOR	AGAINST
Mayor A O Green		
Deputy Mayor E Batt		
Clr A Bantick		
CIr A E Bisdee OAM		
Clr K Dudgeon		
Clr D F Fish		
Clr R McDougall		

9. PUBLIC QUESTION TIME (SCHEDULED FOR 12.30 PM)

In accordance with the requirements of Part 2 Regulation 8 of the *Local Government* (*Meeting Procedures*) Regulations 2015, the agenda is to make provision for public question time.

In particular, Regulation 31 of the Local Government (Meeting Procedures) Regulations 2015 states:

- (1) Members of the public may give written notice to the General Manager 7 days before an ordinary meeting of Council of a question to be asked at the meeting.
- (2) The chairperson may –
- (a) address questions on notice submitted by members of the public; and
- (b) invite any member of the public present at an ordinary meeting to ask questions relating to the activities of the Council.
- (3) The chairperson at an ordinary meeting of a council must ensure that, if required, at least 15 minutes of that meeting is made available for questions by members of the public.
- (4) A question by any member of the public under this regulation and an answer to that question are not to be debated.
- (5) The chairperson may –
- (a) refuse to accept a question; or
- (b) require a question to be put on notice and in writing to be answered at a later meeting.

(6) If the chairperson refuses to accept a question, the chairperson is to give reasons for doing so.

Councillors are advised that, at the time of issuing the Agenda, three 'Questions on Notice' had been received from Martin Bloomfield, Nan Bray & Terry Loftus (see over).

Mayor A O Green to then invite questions from members of the public in attendance.

9.1 Permission to Address Council

Permission has been granted for the following person(s) to address Council:

■ Nil.

Martin Bloomfield - Oatlands

Sent:	Wednesday, 20 March 2019 9:00 AM
To:	SMC Mail
Subject:	Question for Council, FAO Tim Kirkwood GM

Hello

I have a question for Mayor Alex Green and Council at the forthcoming Council meeting at Levendale on Wednesday 27th March 2019;

At the council meeting held inTunbridge onTuesday 26th February 2019 I presented to Council the results of a survey carried out with eighteen business's based on Oatlands High Street, which accounts for 90% of the total notwithstanding bed and breakfasts. The consistent factor highlighted was the lack of a focused Tourism/Marketing entity with Council. This was further supported by showing Oatlands lack of presence on search engines such as Tripadvisor and Tourism Tasmania.

In concluding the presentation I the raised the subject of a need for council to establish a Tourism subcommittee and the immediate benefits of doing so. I subsequently sent a follow up email two days following the presentation to all Councillors in which I again addressed the need for a Tourism subcommittee.

'As Chairperson for ODPA, having spoken at length with business owners for the survey we undertook and engaging with others who have vested interests in developing tourism for Oatlands, I would like to re-iterate the immediate benefits of a Tourism orientated sub-committee. Such a sub-committee, with key representatives of the community, would enable; identification of resources available to be utilised within the community, direct lines of communication, a continual feedback loop with which to monitor progress, identification of challenges and importantly opportunities.'

I received only one, two word, acknowledgement of receiving the email.

As councillors your role is to engage with those in your municipality through meaningful dialogue, not ignore them.

So, I ask of council

"Will council establish a Tourism/Heritage sub - committee and when? If the decision is no, then what reasons does council provide in explanation to the business's and people of Oatlands"

Thank you

Yours Sincerely

Martin Bloomfield ***PLEASE CONFIRM RECEIPT OF THIS EMAIL***

General Manager's Comments:

This question is directed at Councillors for a response.

Related Comment: Reference is made to Agenda Item 13.3.1 – Economic Development & Tourism Strategy (Workshop Outcomes).

Subject to confirmation of the outcomes from the Workshop, action plans are to be prepared to advance each of the confirmed priority items.

It follows, that whilst the establishment of such a sub-committee may be considered as part of this process, any decision should be deferred until such time as the need is confirmed and the 'roles; purpose; membership etc.' of any sub-committee are clearly defined.

Nan Bray - Oatlands

Question with Notice for Southern Midlands Council Meeting 27 March 2019

At the recent public forum with councillors (16 March 2019), I was deeply troubled that none of the councillors had the information to answer a direct question from one of the members of the audience regarding the immediate future of the mill itself and access to the mill precinct. Specifically:

- · Will public access to the mill precinct be closed at any time over the next year?
- If so, why, and for how long?
- Will the milling operation be terminated?
- If so, why?

Could you please answer those questions now.

Both of these actions, if true, go against the spirit of the publicly funded mill renovation, and would be a serious disservice to the community. Public access to the mill precinct is a major, if not *the* major tourist drawcard to Oatlands. Terminating the economically successful milling operation is terribly unfair to Peter Shultz, the miller, who has devoted his energy for several years to creating the whole enterprise, from organising local production of organic grain, ensuring the correct harvesting conditions, through the complex and demanding process of stone-grinding, and then finding markets to sell the premium, Tasmanian-made product. Aside from the fact that this is one of the few business operations of council that actually makes money for the rate payers, stone-ground flour from Oatlands' convict-era mill is a major advertisement for the community.

The fact that none of the councillors was in possession of the information to answer these questions seems like a serious failure of the process of leasing the mill precinct to the new operator. From the answers given, there is no final agreement of detailed terms regarding the lease, something which surely should have been in place, and approved by councillors, before any actions were taken. That we are many months into the process, without that agreement being provided *even to councillors* seems highly irregular. Questions include, but are not limited to:

- · Why was no detailed agreement document produced at the beginning of the process?
- · Why did council not take this lease out for public tender?
- When will the agreement content be made available to the councillors, and what, if any action will they be able to take at this point if they disagree with the terms?
- When will the agreement be made available for public scrutiny?
- Is there a development application pending for the construction of storage vats for the distillery at their off-site location, which I believe is on Hasting St?
- If not, why not?
- Has council produced a formal cost-benefit analysis of the lease so that rate payers can be assured their financial interests will not be harmed by the decision to lease the mill precinct?
- . If so, have the councillors seen and/or approved it, and will it be made available to the public?

Nan Bray Oatlands

General Manager's Comments:

• Will public access to the mill precinct be closed at any time over the next year? If so, why, and for how long?

It is apparent that public access to the Mill Precinct may be restricted (or possibly prohibited) during some stages of the construction process. This recognises that certain works associated with construction of the adjoining Distillery will be undertaken from within the Mill Precinct, but there will also be other works that are planned for the precinct itself. These include drainage improvements; installation of interpretations and other general restoration works.

The extent of public access during the construction phase will be influenced by the level of public risk exposure; and occupational health and safety considerations.

At this stage, and pending discussion with the project construction team, the extent of restrictions or actual timing cannot be confirmed.

Beyond the construction phase, 'Use of Premises' (as defined in the Sub-Lease) requires general public access to the precinct seven days per week; and there are more specific provisions relating to access to the Heritage Garden and the Community Blacksmith area.

• Will the milling operation be terminated? If so, why?

The Callington Mill itself will continue to be an operational Mill and be maintained (and operated) for that purpose. The Mill will certainly be used to process the barley for use at the Distillery. The extent of commercial flour production is at the discretion of the Sub-Lessee (i.e. Callington Mill Pty Ltd) and be dependent of the company's business plan.

Other Related comments:

The Callington Mill Precinct is owned by the Tasmanian Government. As opposed to terminating the existing Lease and effectively 'stepping back' to enable privatisation, the Southern Midlands Council elected to negotiate and enter into a new Lease which will extend for a period of forty (40) years. In addition to the fresh Lease, a Sub-Lease has been negotiated and the necessary approvals obtained from the State Government. This Sub-Lease is between the State of Tasmania, the Southern Midlands Council and Callington Mill Pty Ltd.

Council's decision to remain as a party to the Lease arrangements reflected the level of investment in the precinct and the significant local community interest that exists in this major heritage asset.

In reference to the statement that the milling operation is one of the few business operations of council that actually makes money for the ratepayers, this is incorrect. Whilst the milling operation still required an operating subsidy, this was considered to be acceptable to Council taking into account the fact that capital grant funding was received for the purpose of reconstructing the Mill as an operational Mill; the ongoing need to maintain the precinct as a whole; and the broader tourism benefit(s).

In response to the supplementary questions, the following comments are provided:

• Why was no detailed agreement document produced at the beginning of the process?

Full draft Lease documents were submitted to the Council Meeting held in October 2018. They were fully endorsed and approved for signing, subject to then proceeding through the final State Government processes. These approvals have been secured and the documents are being executed.

• When will the agreement be made available for public scrutiny?

A decision of Council will be required to make the agreements(s) available for public scrutiny, however this will also require consent from the other parties to the Lease and Sub-Lease (i.e. State Government and Callington Mill Pty Ltd).

• Why did council not take this lease out for public tender?

As previously indicated publicly, the relatively recent option to call tenders (or some form of expression of interest) for the operation of the Precinct was given considerable consideration by Council. In determining the appropriate response, Council acknowledged that following reconstruction of the Mill in 2010 an Expression of Interest process was widely advertised to operate the Mill, with no formal responses being received. Considering that lack of response back then, Council had no alternative than to run the operation of the Mill itself, given the expectations of the community that the Mill would be operational. Council ran the operations in the Callington Mill Precinct for seven years. As previously reported this was a significant loss making venture that was being subsidised by the Southern Midlands community. Despite a number of refinements of the management systems and processes over the seven years, losses were reduced but not to a significant extent. Clearly, Council could not continue the operation of the Precinct. Indeed Council had received a large number of representations from ratepayers questioning the financial losses of the Mill operations and constant rallies to guit the enterprise. An opportunity then presented itself for the devolution of the Precinct when a Developer purchased the adjoining property for the establishment of a distillery enterprise in Oatlands. He approached Council to see if there were any options for him to lease the Callington Mill Precinct from the State Government (owners of the Property). After a rigorous due diligence process and lengthy consideration, Council took the view that this opportunity should be explored. Discussions were held with the State Government who took the view that this was not dissimilar to other lease arrangements with developers that they were entering into throughout the State.

Council then took the view that a loss making enterprise has no value to any party, other than someone that has an allied interest on an adjoining property, so with the State Government's support an arrangement was agreed in principle. Council considered that it should continue to maintain some degree of interest in the site so it was agreed that there would be a head lease between Council and the State Government, with a sub-lease, mirroring by enlarge the head lease with the Developer.

For information I include a copy of the Media Release issued on 17th October 2017.

• When will the agreement content be made available to the councillors, and what, if any action will they be able to take at this point if they disagree with the terms?

Councillors were provided with full copies of the Agreement in October 2018 at the time of endorsement. Recognising that there are two new Councillors since that time, copies can be made available however in order to do so, the individual Councillors must give a confidentiality undertaking as required by a provision contained within the Local Government Act 1993. This undertaking is necessary as the agreements were considered through the 'Closed Session' of Council.

• Is there a development application pending for the construction of storage vats for the distillery at their off-site location, which I believe is on Hasting St?

Yes

• If not, why not?

Not applicable.

• Has council produced a formal cost-benefit analysis of the lease so that rate payers can be assured their financial interests will not be harmed by the decision to lease the mill precinct?

Assurance is provided that Council was fully aware of the benefits / cost savings achieved through its decision to lease the Mill Precinct. A formal cost-benefit analysis was not considered necessary having knowledge of the current budget requirements.

• If so, have the councillors seen and/or approved it, and will it be made available to the public?

Not applicable.

The following is a copy of the Media Release issued by Council in October 2017:

Media Release

Tuesday, October 17, 2017

Whisky Distillery Plans Set to Breathe New Life Into Callington Mill precinct

A new whisky distillery in the main street of the township of Oatlands is set to be a major driver of tourists and visitors if it gets rezoning and planning approvals.

Mayor Tony Bisdee OAM made the announcement today as part of the Southern Midlands Council's review of its operation of the Callington Mill precinct, which will involve the closure of the visitor centre and café from mid October.

"When we did the restoration and redevelopment of Callington Mill in 2010, it was never intended that Council would operate the site," Mayor Bisdee said.

"But due to a lack of investor interest at the time, we had no choice, and we have had to wear the losses in the vicinity of \$250,000 annually. This is unsustainable and not in line with what ratepayers want or expect," he said.

Eight jobs will be lost, with all receiving their full entitlements and help to find alternate work.

However, while negotiations with the new investor are underway, Mayor Bisdee said the flour milling and sale operations of the Mill will continue unchanged, and the site will remain open to the public, especially for the Community Blacksmith and the Community Heritage Garden.

Mr John Ibrahim owns the adjoining property at 99 High Street, Oatlands, and has expressed keen interest in sub leasing the operation of the Callington Mill precinct as part of his development plans for a new whisky distillery. But there is a process to go through, including rezoning, and the timeframe is unclear.

Mayor Bisdee said the Council was committed to assisting the developer through the normal open and transparent development approvals process, and he was hopeful some of the current staff will be recruited in addition to new job opportunities being created.

'Mr Ibrahim has developed a total passion for the Tasmanian Single Malt Whisky industry' and he has a vision that seeks to incorporate whisky with heritage and how these two interests can align in a meaningful way for the community."

Southern Midlands Council has held talks with the State Government, which owns the precinct.

It will continue to own the site and lease it to the Council. The plan is to sublease to Mr Ibrahim."

[END]

Terry Loftus - Oatlands

From: Southern Midlands Regional News <info@smnews.com.au> Sent: Wednesday, 20 March 2019 10:48 AM To: Timothy Kirkwood <tkirkwood@southernmidlands.tas.gov.au>; Alexander Green <agreen@southernmidlands.tas.gov.au> Subject: Wrritten Questions for the upcoming SM council meeting - 27 March.

ATTENTION: Mr T Kirkwood, General Manager Southern Midlands Council

Dear Sir,

I submit the following questions for the upcoming council meeting. I submit these questions as a private citizen, not in my capacity as SMRN Editor/Manager.

Does Southern Midlands Council have a year on year Maintenance and Repairs policy to ensure the council is fully complying with major heritage grants terms and conditions of each grant?

If so, can a copy of the policy be provided?

Where in the annual budget and/or in the monthly finance report presented in the agenda are these expenses documented?

The council owns a large number of heritage premises and other building across the municipality, how many are under any type of finance or loans?

Are all these council owned properties fully insured for full replacement value?

If so, how much does the council pay each year to insure these properties?

What percentage of the council's budget is incurred to cover all staff payments for wages, superannuation, sick leave, holiday pays and other benefits such as training, use of vehicles, conferences and other benefits?

Many thanks, I look forward to reading the council's response in the March agenda.,

Terry Loftus 22 Wellington St, Oatlands.

M: 0475 096 245 E: tloftus47@gmail.com

General Manager's Comments:

• Does Southern Midlands Council have a year on year Maintenance and Repairs policy to ensure the council is fully complying with major heritage grants terms and conditions of each grant?

No.

The intent of this Question is unclear as I am unaware of any requirement for Council to have a 'Maintenance and Repairs Policy' to fully comply with major heritage grants terms and conditions.

• If so, can a copy of the policy be provided?

Not applicable.

Where in the annual budget and/or in the monthly finance report presented in the agenda are these expenses documented?

Further clarification is required in relation to what expenses?

• The council owns a large number of heritage premises and other building across the municipality, how many are under any type of finance or loans?

Council has three loans relating to properties / sporting facilities:

- 1. Oatlands Community Centre
- 2. Callington Mill
- 3. Recreation Ground Lighting Campania and Oatlands
- Are all these council owned properties fully insured for full replacement value?

Yes.

• If so, how much does the council pay each year to insure these properties?

The total cost of Council's Industrial Special Risks Policy (which includes buildings and contents plus other incidentals) for 2018/19 was \$33,113 (GST excl.)

• What percentage of the council's budget is incurred to cover all staff payments for wages, superannuation, sick leave, holiday pays and other benefits such as training, use of vehicles, conferences and other benefits?

Council's total Budget for 2018/19 is \$10.971 million. Total Wages and On-Costs for all Council activities total approximately \$3.915 million. This represents about 35.7% of total budget. A further \$721K is allocated for use of Council plant and machinery which represents an additional 6.6% of budget.

10. MOTIONS OF WHICH NOTICE HAS BEEN GIVEN UNDER REGULATION 16 (5) OF THE LOCAL GOVERNMENT (MEETING PROCEDURES) REGULATIONS 2015

Nil.

11. COUNCIL ACTING AS A PLANNING AUTHORITY PURSUANT TO THE LAND USE PLANNING AND APPROVALS ACT 1993 AND COUNCIL'S STATUTORY LAND USE PLANNING SCHEME

Session of Council sitting as a Planning Authority pursuant to the Land Use Planning and Approvals Act 1993 and Council's statutory land use planning schemes.

11.1 DEVELOPMENT APPLICATIONS

11.1.1 DEVELOPMENT APPLICATION (DA 2019/07) FOR DOMESTIC ANIMAL BREEDING, BOARDING OR TRAINING (15 GREYHOUNDS) AT 23B BLACKBRUSH ROAD, MANGALORE, OWNED BY A & G TOWNSEND AND M & M COLLIS

File Ref: T 5018410

Author: SENIOR PLANNING OFFICER (JACQUI TYSON)

Date: 21 MARCH 2019

Enclosures:

Development Application document Representations

PROPOSAL

Application is made by Southern Midlands Council for a Permit under the *Land Use Planning and Approvals Act 1993* ("the Act") to keep up to 15 greyhound dogs for breeding and training purposes at 23B Blackbrush Road, Mangalore.

The dogs would be housed in existing kennels located near the dwelling and exercised in a large enclosed yard. The kennels are located approximately 60-80m from the nearest neighbouring dwellings, located to the north west of the property. The dwelling on the subject site and established trees help to screen the kennels and exercise area from these nearest neighbours.

The proposal will also require a Kennel licence under the *Dog Control Act 2000*. The Animal Management Officer and Environmental Health Officer have visited the property and advised that there is nothing to indicate that this proposal should not go ahead. It should be noted that kennel licences are reviewed regularly and can be revoked if there are any ongoing issues.

Previous owners of the property had a Kennel licence to keep up to 10 German Shepherds on the site, issued in late 2016.

The application has been lodged under the *Southern Midlands Interim Planning Scheme 2015* ("the Planning Scheme").

The land is zoned Rural Living and is developed with a single dwelling and the dog kennels and yard.

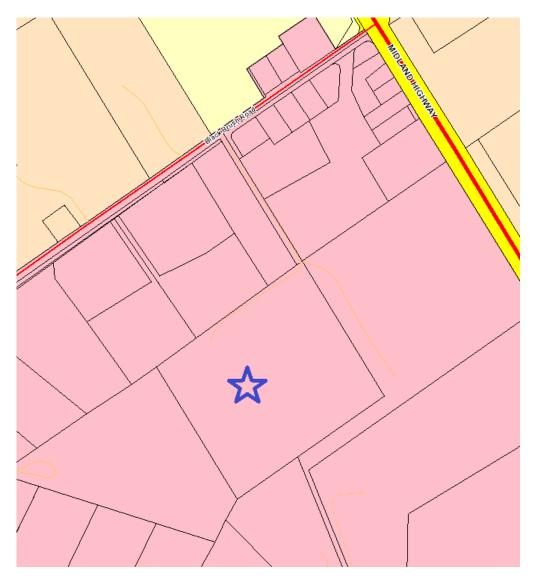
Under the Planning Scheme the proposal is defined as use for "Domestic animal breeding, boarding and training". A permit for this type of development is considered at the discretion of Council.

The Council gave notice of the application for public comment for 14 days. During the notification period two (2) representations were received.

This report will assess the proposal against the relevant provisions of the Act and the Scheme. It is recommended that Council approve the proposal.

THE SITE

Maps 1 and 2 below shows the location and zoning of the property and surrounding area.



Map 1_ The subject land is located in the Rural Living Zone (pink) and is marked with a blue star. Surrounding properties are in the Rural Resource Zone (cream), Community Purpose Zone (pale yellow) and Utilities Zone (bright yellow). Source: LISTmap



Map 2 _ Aerial image of the subject land and surrounding area.

The site is an internal lot with an area of 3.95ha. The property is accessed from Blackbrush Road via a shared driveway. The dwelling and kennel area are located in the north western corner of the property.

The properties surrounding the site are generally characterised as rural living lifestyle lots, mainly developed with single dwellings and associated improvements.

THE APPLICATION

The Application has been submitted with the attached site plan and description to accompany the Development Application form.

USE/DEVELOPMENT DEFINITION

The proposed use and development is defined, under the Planning Scheme, as "Domestic animal breeding, boarding and training":

Domestic animal breeding, boarding and training Use of land for breeding, boarding or training of domestic animals. Examples include an animal pound, cattery and kennel.

Use/Development Status under the Planning Scheme

Under the Scheme, a Development Application for use or development relating to "Domestic animal breeding, boarding and training" has a Discretionary status in the Rural Living Zone.

As a discretionary development, the application was advertised in accordance with Section 57 of the Act. Council has the discretion to grant a permit or refuse to grant a permit.

PUBLIC NOTIFICATION AND REPRESENTATIONS

The application was advertised on the 9th February 2019 for fourteen (14) days. During this period Council received two (2) representations. The issues raised in the representations and response are detailed in the table below.

Representation 1	Council Officer Comment
As adjoining neighbour's we absolutely OPPOSE this application.	The Animal Control Officer has advised that only one complaint was received by Council in relation to the German Shepherds kept on the
The previous owners of the property had a kennel licence and housed more than the kennel limit. We did not oppose that application. In hindsight we should have. The	property by the previous owners. Further, as German Shepherds are a guarding breed it is in their nature to bark. Greyhounds are sight hounds and are less prone to nuisance barking.
constant barking echoing up to our property continued day and night. The kennels, made of colourbond, exacerbated the noise.	As mentioned above, the proposal will also require a Kennel licence under the Dog Control Act 2000, which are reviewed regularly and can be revoked if there are any ongoing issues with noise from barking.
We enjoy the peace and quite of our property. We believe with 15 Greyhounds is an excessive amount of dogs to keep quiet.	
We oppose the quantity and noise which cannot be guaranteed.	
Representation 2	Council Officer Comment
We are writing to inform you of our strong objection to a license application being approved for 15 greyhounds residing within earshot of our residence at Blackbrush Road Mangalore.	See comments above.
We strongly oppose this license being approved. Fifteen more dogs coming into this area will not only affect noise pollution but also our mental health, when we are constantly waken by barking dogs echoing up through	
Blackbrush Road. Dogs are dogs and yes this will and does happen.	

As you are most likely aware we have a residence across from us in Blackbrush Road (Acacia Boarding Kennels). This accommodates many dogs throughout different times of the year. We have been in touch with the
owners on a number of occasions due to the noise from many dogs consistently barking throughout the day and night.
To add fifteen more dogs in this area is absolutely ridiculous. We are both full time workers with a family and live in a rural area for the peace and quiet.
Surely there is a cap on the number of dogs permitted in one area.
We are also concerned that a number of residents in Blackbrush Road may not even be aware of this license application. The number of people that actually buy the The Mercury has significantly dwindled over the years.
We hope our concerns are taken seriously as we strongly oppose this happening.

ASSESSMENT - THE SOUTHERN MIDLANDS INTERIM PLANNING SCHEME

Rural Living Zone

The subject site is in the Rural Living Zone. The proposal must satisfy the requirements of the following <u>relevant</u> use and development standards of this zone:

Use Standard 13.3.1 Use Standards for Non-Residential Use To ensure that non-residential use does not unreasonably impact residential amenity.						
Acceptable Solutions		Performance Criteria	OFFICER COMMENT			
A1		P1	The dogs will be on the site all hours so assessment against			
Hours of operation must be within:		Hours of operation must not have an unreasonable impact upon the residential	the Performance Criteria is necessary. The proposal will not generate			
(a)	8.00 am to 6.00 pm Mondays to Fridays inclusive;	amenity through commercial vehicle movements, noise or other emissions that are	any commercial vehicle movements. The most likely source of emissions is noise from barking.			
(b)	9.00 am to 12.00 noon Saturdays;	unreasonable in their timing, duration or extent.	There are a number of properties within relatively			
(c)	nil Sundays and Public Holidays;		close proximity to the site, with the nearest houses about 60- 80m away.			
	t for office and istrative tasks or accommodation.		The Animal Control Officer has advised that greyhounds			

		are 'sight hounds' and as such they are not generally nuisance barkers. During times of 'peak' excitement, such as feeding and/or visitors to the property they will tend to bark, but not for any length of time. Additionally, if there are issues with noise or any other matter in the future the Kennel licence under the Dog Control Act 2000 can be revoked at the discretion of the General Manager. Based on this advice, it is considered that any impacts from noise can be managed appropriately to avoid causing an unreasonable impact on residential amenity.
 A2 Noise emissions measured at the boundary of the site must not exceed the following: (a) 55 dB(A) (LAeq) between the hours of 8.00 am to 6.00 pm; (b) 5dB(A) above the background (LA90) level or 40dB(A) (LAeq), whichever is the lower, between 	P2 Noise emissions measured at the boundary of the site must not cause environmental harm.	See comments regarding noise above. It is considered that any impacts from noise can be managed appropriately to avoid causing environmental harm.
the hours of 6.00 pm to 8.00 am; (c) 65dB(A) (LAmax) at any time.		
A3	P3	The proposal does not include
External lighting must comply with all of the following:	adversely affect existing or future residential amenity, having regard to all of the	any external lighting.
(a) be turned off between 6:00 pm and 8:00 am, except for security lighting;	following: (a) level of illumination and duration of lighting;	
(b) security lighting must be baffled to ensure they do not cause emission of	(b) distance to habitable rooms in an adjacent	Page 29 of 138

light into adjoining private land.					
A4	P4	The proposal does not include			
Commercial vehicle movements, (including loading and unloading and garbage removal) to or from a site must be limited to 20 vehicle movements per day and be within the hours of:	Commercial vehicle movements, (including loading and unloading and garbage removal) must not result in unreasonable adverse impact upon residential amenity having regard to all of the following:	any commercial vehicle movements.			
(a) 7.00 am to 5.00 pm Mondays to Fridays inclusive;	(a) the time and duration of commercial vehicle				
(b) 9.00 am to 12 noon Saturdays;	movements;				
(c) nil on Sundays and Public Holidays.	(b) the number and frequency of commercial vehicle movements;				
	(c) the size of commercial vehicles involved;				
	 (d) the ability of the site to accommodate commercial vehicle turning movements, including the amount of reversing (including associated warning noise); 				
	(e) noise reducing structures between vehicle movement areas and dwellings;				
	(f) the level of traffic on the road;				
	(g) the potential for conflicts with other traffic.				

Parking and Access Code

This Code applies to all use and development.

For the Domestic animal breeding, boarding and training use the Scheme requires one parking space for each $40m^2$ of floor area.

In this case the proposed use is not expected to generate any additional parking demand beyond that required for the dwelling and there is sufficient provision made on the site for parking and associated access.

CONCLUSION

The report has assessed a Development Application for a permit to keep up to 15 greyhound dogs for breeding and training purposes at 23B Blackbrush Road, Mangalore.

It is noted that the proposal will also require a Kennel licence under the *Dog Control Act 2000*, which are reviewed regularly and can be revoked if there are any ongoing issues with noise or other problems.

Two (2) representations were made to Council raising various matters, as considered in the assessment above.

The proposal has been found to comply with all the relevant standards of the Rural Living Zone and the applicable Code.

It is recommended that the Application be approved and a Permit issued with conditions and advice.

RECOMMENDATION

THAT, in accordance with the provisions of the Southern Midlands Interim Planning Scheme 2015 and section 57 of the Land Use Planning & Approvals Act 1993, Council APPROVE the Development Application (DA 2019/07) for Domestic animal breeding, boarding or training (15 greyhounds) at 23B Blackbrush Road, Mangalore, owned by Southern Midlands Council and that a permit be issued with the following conditions:

CONDITIONS

General

- 1) The use or development must be carried out substantially in accordance with the application for planning approval, the endorsed drawings and with the conditions of this permit and must not be altered or extended without the further written approval of Council.
- 2) This permit shall not take effect and must not be acted on until 15 days after the date of receipt of this letter or the date of the last letter to any representor, which ever is later, in accordance with section 53 of the Land Use Planning and Approvals Act 1993.

Use

3) Prior to first use the owner is to obtain and keep current a Kennel Licence pursuant to the Dog Control Act 2000. If the Kennel Licence lapses, is cancelled or otherwise ceases to exist, the approval granted by this permit shall also lapse and the use must cease.

The following advice applies to this permit:

A. This permit does not imply that any other approval required under any other legislation has been granted.

DECISION		
Councillor	Vote FOR	Vote AGAINST
Mayor A O Green		
Deputy Mayor E Batt		
Clr A Bantick		
CIr A E Bisdee OAM		
Clr K Dudgeon		
Clr D F Fish		
Clr R McDougall		

ENCLOSURE Agenda Item 11.1.1

Development & Environmental Services Email: mail@southernmidlands.tas.gov.au Phone: (03) 62593011 Postal Address: PO Box 21 Oatlands Tas 7120



APPLICATION FOR PLANNING PERMIT – USE AND DEVELOPMENT Commercial, Industrial, Forestry and other Non- Residential development Use this form to apply for planning approval in accordance with section 57 and 58 of the Land Use Planning and Approvals Act 1993

Applicant / Owner Details:

	10-0					
Owner / s Name	ATOC	P Town	send	+ MC + M	A Collis	5
ostal Address	9-7	o Swan St	+	Phone No:	0437 173 771	
	Bag	dad		7030	Fax No:	
nail address	gangeles	ne townsend	0 1 2 0	utlook. (ma	
pplicant Name						
ostal Address					Phone No:	
					Fax No:	
mail address:	[
Description of	proposed	d use and/or o	developme	ent:	6	
dress of new use d development:	238	Black Br	rush Ro	s Mang	zelore	
ertificate of Title	Volume No	24764	2	Lot No:	_	
2		24164	2			
	Greyt	100mds	5			Refer Definitions in Clause 8.2 of the Southern Midlands Planning
escription of Use	Greyt		5			Refer Definitions in Clause 8.2 of the Southern Midlands Planning Scheme 2015 Attach additional information if required.
escription of Use evelopment on site irrent use of land id building	(sey) Runc	Nounds	5			the Southern Midlands Planning Scheme 2015 Attach additional information if
escription of Use evelopment on site		Nounds] [7]			 the Southern Midlands Planning Scheme 2015 Attach additional information if required. E.g. Are there any existing buildings on this title? If yes, what is the main building

	Existing hours of	f operation				Proposed hours of ne	ew operat	ion	
Business Details	Hours	am	to	pm		Hours	am	to	pm
	Weekdays					Weekdays	1		
	Sat					Sat			
	Sun					Sun	1		
Number of existing employees]		Number of	proposed new employees :			
Traffic Movements	Number of com vehicles serving present	and the second second				Approximate number of commercial vehicles servicing the site in the future			
Number of Car Parking Spaces	rking How many car spaces are currently provided					How many new car spaces are proposed			
	Please lick <i>«answer</i>								
Is the development to be staged:	Yes	No							
Is the development to be stages, If yes	Described prop	oosed stages	T			Described period of proposed stages	1		
Proposed Material Types	What are the pro external wall col				Wh	at is the proposed roof colour			
	What is the proposed external wall materials					What is the proposed roof materials			
	What is the prop new floor area m				What is the estimated value of all the new work proposed		\$		
				If yes a	ttach detail	ls: size, colours, fonts, location			
Please attach any add	itional information	that may be	required	by Plart 8.1 Ap	plication R	equirements of the Planning S	cheme.		

Signed Declaration Jours end

I/we hereby apply for a planning approval to carry out the use or development described in this application and in the accompanying plans and documents, accordingly I declare that:

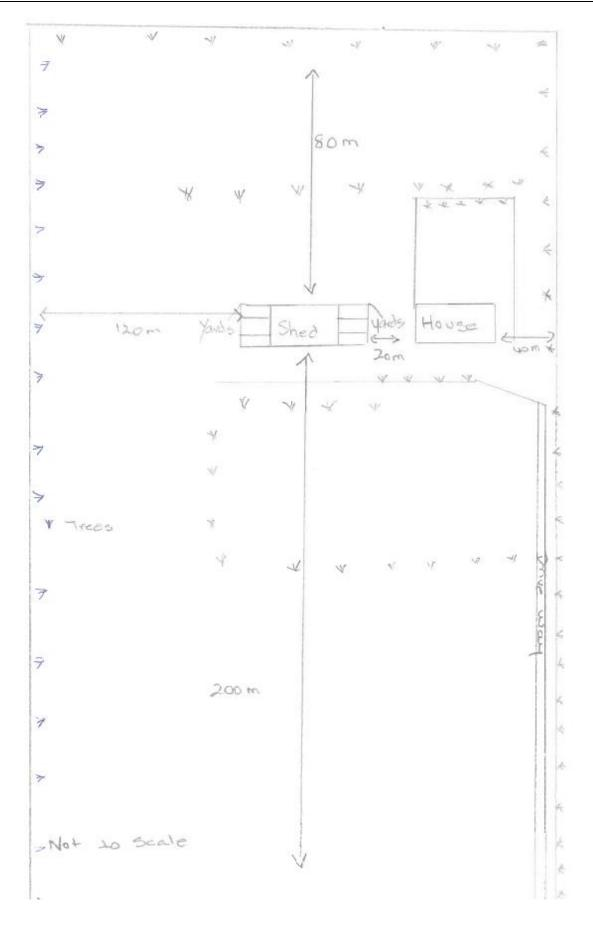
- 1. The information given is a true and accurate representation of the proposed development. I understand that the information and materials provided with this development application may be made available to the public. I understand that the Council may make such copies of the information and materials as, in its opinion, are necessary to facilitate a thorough consideration of the Development Application. I have obtained the relevant permission of the copyright owner for the communication and reproduction of the plans accompanying the development application, for the purposes of assessment of that application. I indemnify the Southern Midlands Council for any claim or action taken against it in respect of breach of copyright in respect of any of the information or material provided.
- I am the applicant for the planning permit and <u>I have notified the owner/s of the land in writing</u> of the intention to make this application in accordance with Section 52(1) of the Land Use Planning Approvals Act 1993 (or the land owner has signed this form in the box below in "Land Owner(s) signature);

Applicant Signature	Applicant Name (print)	Date
Gumaerd	Conjulence Townsend	27/1/19
Land Owner(s) Signature	Land Owners Name (please print)	Date
Land Owner(s) Signature	Land Owners Name (please print)	Date

Address all correspondence to:

The General Manager, PO Box 21, Oatlands, Tasmania 7120 Or by Email Address: mail@southernmidlands.tas.gov.au 'in single PDF file format'

RECEIVED PO Boxq7 · Southern Midlands Council 3 1 JAN 2019 Aughville Kempton TAS By SMC 195 7109 27/1/19 To Whom it may concern. I wish to apply for a kennel licence for is Greyhounds situated at 23B Black Brush Road, Mangabole on gacres plus which is quite a large area to keep greyhounds as they are kennelled most of the time, My kennels will have trees growing on the perimeter, also wooden fonces to keep any noise level down also wild life & other animals out. I am a responsible person, always give consideration, respect to neighbours + people in the area, it is a dury of care to control, quier + clean less of yards etc. Thave had 2 kennes licences with the Huon Vallay Council in built up areas & 2 kennel licences with Brighton Council also in built up areas with no problems with meighbours or councils. I myself do not like dogs backing for no reason + very conciencus but thunder + lightning does not herp. All dogs love to play this is normal, but once kennelled no warries. Guyhounds are one of most placed intelligent & querd make wonderful pots proved they Geybound Adoption Program. My parents have had greyhounds since 1943 + I have grown up with them all my life Iam a registered Owner, Breeder + Trainer with O.R.I + life member of the Hobart Greyhound blacing Club, always passed Kennel in spections with O.R.I stewards - Touneil Rangers + no problems, Hoping this helps with my application for kennel Licence Kegerds Thanking You Cayelene Townsend



BMC - KEMPTON RECEIVED 13/02/2018

General Manager P.O. Box 21 OATLANDS 7120 Tas

12 February 2019

Application of Kennel Licence 23B Blackbrush Road MANGALORE

I refer to the above application for 15 Greyhounds.

As adjoining neighbour's we absolutely OPPOSE this application.

The previous owners of the property had a kennel licence and housed more than the kennel limit. We did not oppose that application. In hindsight we should have. The constant barking echoing up to our property continued day and night. The kennels, made of colourbond, exacerbated the noise.

We enjoy the peace and quite of our property. We believe with 15 Greyhounds is an excessive amount of dogs to keep quiet.

We oppose the quantity and noise which cannot be guaranteed.

Regards



Mangalore, Tas 7030.

To Southern Midlands Council,

RECEIVED

18 FEB 2019

By SMC

We are writing to inform you of our strong objection to a license application being approved for 15 greyhounds residing within earshot of our residence at Blackbrush Road Mangalore.

We strongly oppose this license being approved. Fifteen more dogs coming into this area will not only affect noise pollution but also our mental health, when we are constantly waken by barking dogs echoing up through Blackbrush Road. Dogs are dogs and yes this will and does happen.

As you are most likely aware we have a residence across from us in Blackbrush Road (Acacia Boarding Kennels). This accommodates many dogs throughout different times of the year. We have been in touch with the owners on a number of occasions due to the noise from many dogs consistently barking throughout the day and night.

To add fifteen more dogs in this area is absolutely ridiculous. We are both full time workers with a family and live in a rural area for the peace and quiet. Surely there is a cap on the number of dogs permitted in one area.

We are also concerned that a number of residents in Blackbrush Road may not even be aware of this license application. The number of people that actually buy the The Mercury has significantly dwindled over the years.

We hope our concerns are taken seriously as we strongly oppose this happening.

Kind regards



11.2 SUBDIVISIONS

Nil.

11.3 MUNICIPAL SEAL (Planning Authority)

Nil.

11.4 PLANNING (OTHER)

Nil.

12. OPERATIONAL MATTERS ARISING (STRATEGIC THEME – INFRASTRUCTURE)

12.1 Roads

Strategic Plan Reference 1.1.1

Maintenance and improvement of the standard and safety of roads in the municipal area.

12.1.1 BROADMARSH COMMUNITY MEETING PLUS REDUCTION OF THE SPEED LIMIT THROUGH THE VILLAGE OF BROADMARSH

Author: DEPUTY GENERAL MANAGER (ANDREW BENSON) Date: 20 MARCH 2019

ISSUE

- 1. Road safety and related matters in the Broadmarsh Village Community discussions.
- 2. Proposal to reduce the speed limit through Broadmarsh

BACKGROUND

In late 2018 through the General Manager, Councillor Bantick requested the Deputy General Manager (DGM), Andrew Benson and the Manager Infrastructure & Works, Jack Lyall attend a meeting with the Broadmarsh Community to consider a strategic approach to a range of issues in the Broadmarsh Village.

Those issues were speed reduction measures in the Village precinct, safe passage for the children and residents in the Village to walk through the Village along the main road (Elderslie Road) and a range of other related issues. The meeting concluded with a walk through the Village with some of the local residents with a number of suggestions being made.

The DGM suggested that a whole of district community approach should be taken in respect of the consultation on these matters. He advised that Council would provide large-scale aerial images of the Village in a display at the Broadmarsh Community Hall for all to see (fourteen A3 slides were prepared & displayed), along with examples of Village Entrance Statements from other locations in Tasmania. A Suggestion Form to be provided for input to the general discussions and placed in a Suggestion Box adjacent to the display. The Broadmarsh & Elderslie Progress Association undertook to advise the Community of the display in the Hall and encourage their ideas / participation.





Broadmarsh Streetscape Project

The Broadmarsh and Elderslie Progress Association, in conjunction with the Southern Midlands Council, are pleased to present this display as the start of the consultation/design process for the implementation of the Broadmarsh Streetscape Project.

The display is of the current streetscape to prompt thoughts and ideas of what the Community may think is appropriate in any future design through the Broadmarsh Village.

There are Comment Forms available for you to complete, if you wish and then pop them in the box provided. That information will then be consolidated and brought back to the Community

If you have any questions or matters that you wish to discuss, please email Andrew Benson, Deputy General Manager, Southern Midlands Council at: abenson@southernmidlands.tas.gov.au or call / text on 0429 852 730 or contact

Natalie Geard, President Broadmarsh and Elderslie Progress Association Inc.

This display is will be here during the month of October 2018

DETAIL

Deputy Mayor, Clr Edwin Batt and Councillor Tony Bantick plus the DGM attended a Community meeting at the Broadmarsh Community Hall on the evening of the 1st March 2019 to provide feedback to the Community on the request for input prompted by the display.

The following slides are the presentation undertaken by the DGM in response to the Suggestion Box forms, along with two additional slides that encapsulate the outcomes of the meeting.

1. Slide Show Response – Including Outcomes





Response to the Initial Community Consultation

Broadmarsh

Streetscape Project

by Andrew Benson Deputy General Manager Manager Community & Corporate Development

1st March 2019

NOTE

mentary slides have been prov ided at the end of the initial slide presentation An additional two Supp articulating the outcomes of the meeting and the associated preliminary costings

Feedback Form Responses



Response 1 – Walkway; Response 2 - Bus Shelter at Bluff Road; New street signs to Broadmarsh; New 'Welcome to Broadmarsh' sign at the entrance to the town; Response 3 - New sign when coming into Broadmarsh; Response 4 - A 'Welcome to Broadmarsh' sign also stating 'Slow Down' & 'This is a Tidy Town'; Response 5 - Provision of a Bus pull off areas at each end of town (currently the bus is stopping on the road as there are no facilities for them - this is putting our children, neighbours and visitors at risk); Response 6 - I suspect most people have mentioned most of these items Because of the roadworks being done on Pelham Tier traffic has increased dramatically, when trucks pass one has to stop in fear of clashing with mirrors. No room for people to walk along edge of road; 1. Widen Road 2. Walking Trail 3. Footpath 4. Slow traffic down 5. Artwork and Sculptures 6. Genuinely beautify town

Slide 2 of 11



Can we Physically fit Road Widening and a Footpath in this Corridor?



Without eroding the character of the Village





A Footpath - maybe yes!

The probable location of a footpath would be from the Community Hall to number 1176 on the Eastern side of the Village. It would require modification of the landscape by the removal of the Pine Trees and the construction of a foot bridge





Slide 5 of 11



A Footpath - maybe yes!

Request from the Department of State Growth a Speed Limit of 50MPH through the Village rather than the 60 MPH



The footpath construction could be similar to the one recently constructed on the 'old Midland Highway' at Brighton, maybe colour the concrete to be a 'gravel like' colour. Posts would be required.



Slide 6 of 11

How do we slow people down ?










Slide 7 of 11






Clearly the Respondents saw a 'Welcome Sign' at each end of the Village as appropriate.

The sign below is the standard entrance signs in the Southern Midlands towns & villages.

We need to agree on the image that will be on the sign in this standard format



right: Sheep, a dog, sturdy houses and children paddling in the shadow of Mount Dromedary – an idyllic scene at Broadmarsh by Mary Morton Allport – a far cry from her own discomfort when living there. (ALMFA, State Library of Tasmania)



Slide 10 of 11





Broadmarsh Streetscape Project





Slide 11 of 11

Additional Two Slides Articulating the Outcomes of the Meeting

Broadmarsh Streetscape Project Agreed Way Forward at the Community Meeting On the 1st March 2019

Projects from the Meeting

- 1. Construct entrance traffic calming islands at each end of the Village (refer to Slide 8)
- 2. Construct a 1.5m wide footpath from the Community Hall to the entrance of 1176 Elderslie Rd (refer to Slide 6)
- 3. Install a footbridge over Stoneyhurst Creek (refer to Slide 5)
- 4. Remove the Macrocarpa Pine trees from the front of 1206 Elderslie Rd and reinstate fence line (refer to Slides 4 & 5)
- 5. Provide a Report to Council to reduce the speed limit through the Broadmarsh Village from 60 kph to 50 kph
- 6. Install Village Entrance Signs consistent with other Southern Midlands entrance signage (refer to Slide 10)
- 7. Ask Tasmania Police to investigate the installation of a permanent Speed Camera in the Village
- 8. OTHER MATTER RAISED: Install 'Native Animal' signs to prevent road kill
- 9. OTHER MATTER RAISED: Condition of Bluff Road was raised and could Council consider a road layby for Bus, plus Bus Shelter

Project Costings

- 1. Refer to estimate on the next page
- 2. Ditto
- 3. Ditto
- 4. Ditto
- 5. Nil cost other than new speed signs
- 6. Say \$4,000
- 7. Unknown await advice from Tasmania Police
- 8. Signs budget in 2019/20 for selective locations
- 9. Following a site visit by AB (DGM) & PL (Works Supervisor) on Wednesday 6th March 2019, started maintenance on 12th March 2019, Shelter is a Rotary Project however Council is happy to assist in the process

Supplementary Slide 1

ltem	Description	Qty	Unit	Rate	Amount
	Construction				
1	Establishment	1	item	\$ 2,500.00	\$ 2,500.00
2	Traffic Management	1	item	\$ 4,500.00	\$ 4,500.00
3	Construct entrance island plus acquisition & fencing	2	item	\$35,000.00	\$ 70,000.00
4	Fabricate and install foot bridge over Stonyhurst Creek	1	item	\$15,000.00	\$ 15,000.00
5	Remove Macrocarpa Pines	1	item	\$10,000.00	\$ 10,000.00
6	Excavate and dispose of material	1	item	\$ 3,000.00	\$ 3,000.00
7	Formation to new footpath (500 x 1.5)	750	m²	\$ 5.00	\$ 3,750.00
8	Formation to new footpath (500 x 1.5) gravel coloured concrete	750	m²	\$ 100.00	\$ 75,000.00
9	Reconstituted Plastic 100mm x 100mm Posts @ 3.6 crs	140	each	\$ 35.00	\$ 4,900.00
10	Reinstatement, loam and sow	1	item	\$ 4,000.00	\$ 4,000.00
11	Construction Sub Total				\$ 192,650.00
12	Contingencies			10%	\$ 19,265.00
13	Construction Total				\$ 211,915.00
	Professional Services				
14	Survey	1	say	\$ 3,500.00	\$ 3,500.00
15	Engineering Design	1	say	\$ 7,500.00	\$ 7,500.00
16	Traffic Engineering (islands)	1	say	\$ 3,500.00	\$ 3,500.00
17	Professional Services Sub Total				\$ 14,500.00
18	Contingencies			10%	\$ 1,450.00
19	Professional Services Total				\$ 15,950.00
20	Total Project Cost (exclusive of GST)				\$ 227,865.0
20	Total Project Cost (exclusive of GST) Project Manager Andrew Benson 14.03.19			Sav	

Supplementary Slide 2

2. Reduction of Speed Limit from 60kph to 50 kph Through the Broadmarsh Village

Council has met with the residents of the Broadmarsh Village on a number of occasions in the last few years. On each of those occasions, there has been considerable discussion about the safety of both residents, children and visitors alike in the Broadmarsh Village based around dangerous driving through the Village precinct from excessive speed and hooning.

The residents believe that some traffic calming measures and reduced speed limits could assist the Village to be a safer space and therefore they have requested that Council consider reducing the speed limit through the Village from 60km/h to 50 km/h.

The outcome of this measure would;

- reduce conflict between vulnerable road users and motor vehicles by reducing speeds in shared spaces;
- increase the safety of all road users including pedestrians;
- improve the quality of the road environment for all users; and
- enhance safety in the Village's shared spaces.

[EXTRACT – Department of State Growth, Transport, Road Safety, Safer Speeds website]

On 1 May 2002, general urban speed limits were reduced from 60 km/h to 50 km/h in Tasmania. The State Government introduced this initiative to reduce both the number and severity of crashes in suburban areas in Tasmania.

By reducing the speed limit by just 10 km/h it is expected at least 80 Tasmanians will be spared death or serious injury. Our road rules are there to protect everyone, especially our more vulnerable road users - our children, our older community and pedestrians.

FREQUENTLY ASKED QUESTIONS

1. Why have 50 km/h speed limits?

50 km/h general urban speed limits were introduced to reduce both the number and severity of crashes in suburban areas. There are around 800 casualty crashes in suburban streets each year before 50km/h limits were introduced. 50 km/h speed limits create a safer road environment, especially for vulnerable road users such as the elderly, children and cyclists.

While media attention focuses on high speed crashes on highways, statistics show that 70 percent of all crashes (including 20 percent of fatalities) occurred on roads zoned at 60 km/h. Based on interstate survey results, Tasmania expected a reduction of at least 10 percent in casualty crashes in suburban streets from introducing a 50km/h general urban speed limit, resulting in 80 road users being spared death or serious injury each year. This initiative is about protecting our community. By reducing this road trauma, as well as saving individual lives, there is a potential saving to the community and the State Government of \$8 million each year.

2. How do 50 km/h speed limits reduce crashes?

A small reduction in speed makes a big difference to the chances of a crash occurring and the consequences of the crashes that do occur. The stopping distance at 50km/h is 12-14 metres shorter than at 60km/h, and this translates to reduced impact speeds and better chances that a crash will be avoided altogether. A pedestrian hit by a vehicle travelling at 60km/h has only a 15% chance of survival, whereas at 50km/h the chances of survival are better than 50%.

Australia's high urban casualty burden has come about because of a four-fold association between speed and road crashes. The higher the speed:

- 1. The greater the chance of losing control of the vehicle and consequently running off the road or into an on-coming vehicle
- 2. The greater the impact forces in the event of an accident and the more severe the casualty outcomes. Even small increases in speed can produce substantial increases in the amount of consequent energy to be dissipated; and
- *3.* The more unpredictable the speeding driver becomes to other drivers and hence the greater the chances of causing an accident.
- 4. A reduction in speed to a maximum of 50km/h moderates these factors.

3. Where did the idea to introduce 50 km/h speed limits come from?

The National Road Safety Strategy 2001-2010, developed by the Australian Transport Council (which comprises Federal and all State and Territory Ministers with transport responsibilities), had a target to reduce the number of road fatalities by 40% by 2010.

Tasmania then developed the Tasmanian Road Safety Strategy 2002-2006, to set a strategic direction for improving road safety and reducing fatalities and injuries in Tasmania. During the development of the Tasmanian Strategy, the Government released the Tasmanian Road Safety Strategy Discussion Paper, early in 2001, for public comment and consultation and the Department of State Growth received responses from many individuals and organisations.

A number of major issues were of particular concern to respondents, with the introduction of lowered urban speed limits as the most significant of these issues (23.4% of respondents supported this measure). In addition, this initiative has been endorsed by Local Government and the Tasmanian Road Safety Council, which includes membership from the Local Government Association of Tasmania, RACT, Tasmania Police, the Coroner's Office, the Department of State Growth, Monash University Accident Research Centre (MUARC) and the community.

On 17th December 2001, the Tasmanian Government approved the introduction of a 50 km/h speed limit in suburban streets. The lower speed limit, which was introduced on 1 May 2002, is one of the most significant road safety initiatives to be undertaken in Tasmania in recent years.

The research evidence from Australia and elsewhere strongly supports the claim that a reduced urban speed limit will produce substantial road safety benefits.

4. Why is Tasmania (and Australia) heading in this direction?

Australia is one of the few countries to persist with a general urban speed limit of 60 km/h. Australia's decision in the 1970s to 'round up rather than down' from the 35 mph limit prior to metrication has cost many thousands of lives and serious injuries over the intervening years. Many countries that have urban speed limits not exceeding 50 km/h also have an average pedestrian fatality rate 30% lower than the average for countries with an urban speed limit of 60 km/h.

5. Why a Statewide 50 km/h speed limits model?

A number of other Australian jurisdictions have implemented reduced urban speed limits, and various models have been applied. Victoria has implemented a Statewide reduction, WA has announced a Statewide reduction, while NSW and Queensland have implemented reductions in limited areas or specific municipalities.

The Statewide model simplifies the approach for motorists, as all urban roads are 50km/h unless they are signed at a higher speed. Arterial roads where the speed limit remains at 60km/h or higher are identified by signs. A Statewide approach also makes it easier to educate the community about the change, and prevents motorists having to watch for changed speed limits as they cross municipal boundaries.

Similar to the situation prior to 1 May 2002, there is a default speed limit and suburban streets are not signed, but now you are asked to remember this simple rule, "No signs - Drive 50".

6. Has there been any evaluation of the effectiveness of 50 km/h speed limits in Australia?

A 50 km/h default speed limit in built up areas was introduced in Victoria in January 2001 and WA in December 2001. As in Tasmania, if there is no sign, the default speed limit is 50 km/h.

Monash University Accident Research Centre (MUARC) in Victoria has conducted an independent evaluation of the new speed limit's effectiveness. MUARC investigated casualty crash data reported by police on streets in both Victoria and WA rezoned 50 km/h and examined it against data collected in other speed zones.

Both reviews found sustained reductions in crashes, including serious casualty crashes. 50km/h speed limits are producing significant road safety benefits to the Victorian and West Australian communities.

Tasmania has conducted an evaluation of the introduction of 50 km/h after two years of operation. While there are limitations on the data available this evaluation shows a strong positive effect of 50 km/h general urban speed limit, with a significant reduction in casualty crashes.

7. What do I need to know about 50 km/h speed limits?

The State Government went to great lengths to ensure that motorists did not suffer any confusion about speed limits when general urban speed limits were reduced to 50 km/h on 1 May 2002. The State Government has undertaken an extensive public education campaign supporting the introduction of 50 km/h speed limits, "50 in our streets saves lives".

Under the new scheme, very few 50 km/h signs will be used. The key message for drivers is that if you do not see a sign in built up areas, you must assume the speed limit is 50 km/h. Major roads that will keep the 60 km/h limit will have a large

number of 60 km/h limit signs but other roads will not generally be signposted. The message to remember is "No sign, Drive 50".

In short:

- The "default" speed limit for urban streets changed from 60 to 50 km/h
- The 50 km/h speed limits applied from 1 May 2002
- Major roads that retain the 60 km/h speed zone are signposted at 60 km/h.

8. Won't 50 km/h speed limits increase travel times and cause traffic congestion?

The following information is based on research conducted in other Australian jurisdictions, and provided by Austroads.

Studies have indicated that most people support reduced speed limits in their own streets. If the needs of those who live in local streets are to be given greater weight than those who drive through them, the speed limit in that street should be lower than that applying to the arterial network. Otherwise, not only are the needs of drivers taking precedence over residents' needs, but there will be little scope for lower speeds in the local network.

Both the time spent and distance travelled in local streets is relatively small for most drivers, so the disadvantages to drivers of lower speed limits should be relatively small. In practice the parts of the journey when a driver is delayed (by other traffic, negotiating corners, or giving way at intersections) will be largely unaffected by a lower speed limit.

The people likely to be disadvantaged by a reduction in speeds in local streets without any compensating gain in amenity are drivers who use local streets to avoid arterial roads whenever possible, even for longer journeys. A South Australian discussion paper points out that, to the extent that such people observed a lower speed limit, their journey times will be affected more than a similar journey on the arterial network. However, these are the very people who cause much of the traffic problem in local streets, which in turn makes expensive traffic calming treatments necessary. Keeping out of local streets, because of increased travel times, might represent a cost to these individuals but would be a benefit for the rest of the community.

The potential impact of lowered urban speed limits on public transport vehicles was considered. Assuming a speed limit on bus routes was reduced from 60 km/h to 50 km/h, bus travel time would increase by a maximum of 8 to 10 seconds per kilometre of travel within local streets. Based on this estimate, the travel time on a typical route of 14 km length, 6 km of which is within local streets, would increase by 50 to 60 seconds at most over the whole route.

Delivery vehicles, taxis and other public vehicles are subject to similar influences and only have their travel times increased in proportion to that part of the journey spent travelling at speeds greater than 50 km/h off the arterial system. This is likely to be small. Australian studies indicate that, based on an estimate of 15,200 million kilometres for travel on urban local streets, when averaged over the entire population, a delay of between 5 and 20 seconds per person per day will be experienced.

Mobility is maintained due to arterial and collector roads retaining a 60 km/h speed limit. When all factors are taken into account, research indicates that individual drivers are relatively unaffected by the introduction of 50 km/h speed limits in urban areas.

10. Aren't reduced speed limits bad for the environment?

It is, in fact, likely that reduced speed limits reduce noise and vehicle emissions as well as providing safer access to roads for vulnerable road users.

The question of which speed limit produces more emissions is a complex one. Research results are, as yet, inconclusive. Research indicates that under normal suburban driving conditions where cruising opportunities are limited, higher speeds produce the potential for more emissions as acceleration tends to dominate differences in different cruising speeds.

The driving phases (acceleration, cruise, deceleration and idle) during the journey become critical in the consideration of emissions. The length of the street is emerging as a critical factor and the type of emission being considered is also important. Engine cold starts also create increased emissions and again the mix of driving phases whilst the engine reaches a stable operating temperature is critical.

It has also been demonstrated that on local streets, maintaining a steady speed of 50 km/h used 4.2 per cent less fuel than it did at 60 km/h. This equates to a saving in total fuel consumption of between .04 per cent and .3 per cent. Although the expected benefits from reduced fuel consumption are therefore small, they nevertheless support the case for using speed limits rather than physical devices to lower speeds.

As with air emissions, measuring noise emissions is not entirely straightforward. For a single average passenger vehicle passing a point at a constant speed, each 10 km/h increase in speed increases the noise by 3dB(A). Therefore, vehicles passing a house at 60 km/h are likely to be louder than vehicles travelling by at 50 km/h. One aspect of acoustics is that sound intensity is logarithmic. In order for apparent loudness to double there has to be a tenfold increase in the traffic volume. The nature of the noise itself is a complicating factor. Freely flowing vehicles in a residential street are unlikely to cause any unusual disturbance, however a heavily accelerating vehicle in the middle of the night is likely to generate complaints. Therefore the time at which the noise occurs and the nature of the noise are the important factors when considering annoyance.

11. Aren't tourists confused about 50 km/h speed limits?

It's unlikely that interstate or overseas visitors to the State are confused by the new speed limits. Most of Australia, and much of the rest of the world, now has 50 km/h speed limits. Signage, advising that there are 50 km/h speed limits in suburban areas in Tasmania, has been installed at entry points to the State, and at various other sites around the State.

[END OF EXTRACT - Department of State Growth, Transport, Road Safety, Safer Speeds website]

DETAIL

Elderslie Road through the Broadmarsh Village is the only road that intersects with the Village, which to the North and to the South has a speed limit of 100km/h. The Northern approach has many kms of relatively straight road, and the Southern approach is in the order 3kms of straight road. These two factors combined serve to tempt the inattentive driver to not correct his/her speed through the Village to the lessor speed of 60km/h however the recognition of a 50km/h sign, along with the traffic calming measures within the slide presentation could act as an effective set of visual cues to correct their speed.

The residents of Broadmarsh have taken a proactive approach to make recommendations in re-structuring the environment in which they live, with this request to reduce the speed limit in their Village. Coupling that with the addition of the streetscape / calming measures in the attached slides, it would serve to enhance their quality of life creating a safer space for pedestrians and vehicle users alike.

CONCLUSION

The reduction of the speed limit to 50km/h through the Broadmarsh Village is commended to Council for consideration, along with the other traffic calming measures and pedestrian access as detailed within the report.

Human Resources & Financial Implications - Grant funding from the 'Pre-election pool' be accessed for the sum as detailed within the slide presentation within the report.

Community Consultation & Public Relations Implications - The Community are fully behind the recommendations in this report.

Policy Implications - The recommendations provided in this report are not in conflict with any existing Council policy.

Priority - Implementation Time Frame - As soon as possible.

RECOMMENDATION

That Council

- 1. Receive and Note the Report;
- 2. Support the Community consultation process that was undertaken;
- 3. Support the Community directions recommended in the Report, with implementation subject to the availability of the appropriate funding; and
- 4. Write to the Department of State Growth requesting the change in the speed limit through the Broadmarsh Village from 60km/h to 50km/h.

DECISION		
Councillor	Vote FOR	Vote AGAINST
Mayor A O Green		
Deputy Mayor E Batt		
Clr A Bantick		
CIr A E Bisdee OAM		
Clr K Dudgeon		
Clr D F Fish		
Clr R McDougall		

12.2 Bridges

Strategic Plan Reference 1.2.1

Maintenance and improvement of the standard and safety of bridges in the municipality.

Nil.

12.3 Walkways, Cycle ways and Trails

Strategic Plan Reference 1.3.1

Maintenance and improvement of the standard and safety of walkways, cycle ways and pedestrian areas to provide consistent accessibility.

Nil.

12.4 Lighting

Strategic Plan Reference 1.4.1a & 1.4.1b Ensure adequate lighting based on demonstrated need / Contestability of energy supply.

Nil.

12.5 Buildings

Strategic Plan Reference 1.5.1

Maintenance and improvement of the standard and safety of public buildings in the municipality.

Nil.

12.6 Sewers / Water

Strategic Plan Reference(s) 1.6.1 & 1.6.2

Increase the capacity of access to reticulated sewerage services / Increase the capacity and ability to access water to satisfy development and Community to have access to reticulated water.

Nil.

12.7 Drainage

Strategic Plan Reference 1.7.1

Maintenance and improvement of the town storm-water drainage systems.

Nil.

12.8 Waste

Strategic Plan Reference 1.8.1 *Maintenance and improvement of the provision of waste management services to the Community.*

Nil.

12.9 Information, Communication Technology

Strategic Plan Reference 1.9.1 Improve access to modern communications infrastructure.

12.10 Officer Reports – Infrastructure & Works

12.10.1 MANAGER – INFRASTRUCTURE & WORKS REPORT

Author: A/MANAGER INFRASTRUCTURE & WORKS (CRAIG WHATLEY)

Date: 20 MARCH 2019

Roads Program

Grading work is being undertaken in the Broadmarsh area and Stonor/Rhyndaston area.

Roadside slashing has been completed.

Resealing works are underway on Glen Morey Road, Woodbury ready for seal.

Woodsdale Road is being prepared at present, hoping to be sealed next week (weather permitting).

Town and General Maintenance

Town and general maintenance is continuing in all other areas.

Waste Management Program

Operating arrangements at the Waste Transfer Stations are working well.

QUESTIONS WITHOUT NOTICE TO MANAGER, INFRASTRUCTURE & WORKS

RECOMMENDATION

THAT the Infrastructure & Works Report be received and the information noted.

DECISION			
Councillor	Vote FOR	Vote AGAINST	
Mayor A O Green			
Deputy Mayor E Batt			
Clr A Bantick			
CIr A E Bisdee OAM			
Clr K Dudgeon			
Clr D F Fish			
CIr R McDougall			

13. OPERATIONAL MATTERS ARISING (STRATEGIC THEME – GROWTH)

13.1 Residential

Strategic Plan Reference 2.1.1

Increase the resident, rate-paying population in the municipality.

Nil.

13.2 Tourism

Strategic Plan Reference 2.2.1

Increase the number of tourists visiting and spending money in the municipality.

13.2.1 UPDATING OF THE OATLANDS TOURISM BROCHURES

Author: DEPUTY GENERAL MANAGER (ANDREW BENSON)

Date: 20 MARCH 2019

Enclosure(s):

Welcome to Oatlands Promotional Booklet pdf version Tearoff Map

ISSUE

The *Welcome to Oatlands*' tourism booklet is close to running out of copies and a revised product is required.

BACKGROUND

Prior to the opening of the refurbished Callington Mill in 2010, a broad marketing strategy was established for a *'look and feel'* of the Oatlands brand. Julie Hawkins from *'In Graphic Design'*, in consultation with the Callington Mill Marketing Committee developed the Oatlands branding. The core document was the 'Welcome to Oatlands' A5 booklet (pdf. copy attached). There were a range of other mini booklets developed for the Supreme Court, Gaoler's Residence and other significant places in Oatlands, with the Oatlands branding. There are also a range of non-branded Council produced (photocopied and stapled) 'handouts on Lake Dulverton as well as the "Shadows of the Past'.

DETAIL

The first production run in 2010 of the *Welcome to Oatlands* booklet was exhausted by 2015, with another print run of 10,000 copies at a value of \$7,550 ordered at that point in time.

The design of the inaugural booklet included advertisements as well as historical information about Oatlands and its built heritage. That then created a problem as businesses changed owners, closed or new ones opened. This then makes it an issue in production, as soon as it is printed, it could be very well out of date because of changes in the business during prep for production.

Drawing on the feedback from the Oatlands High Street Traders Group, the booklet is still highly prized as a resource for visitors. The Oatlands Progress Association presentation of their Survey results to Council at the February 2019 clearly identified under *What other information sources do you rely on to promote your business*^{''} 30% of the respondents to the survey identified brochures as a key source of information to tourists and visitors.

Drawing on all of that information, a request was made to Julie Hawkins to prepare a quotation for:

1. Revise the Welcome to Oatlands booklet

This revised booklet would only include historical and/or information on places of interest that would not change, plus a map and remove all advertisements so that the booklet will not need regular updating.

As a response Julie advised that it is hard to estimate the time needed to rejig the booklet content. Removing ads is easy; it's then a matter of deciding on a total page count and filling the gaps with interpretive material to make a good well-rounded introduction to Oatlands. There is a wealth of material available to work with.

A pared-down version of say 24 or 28 pages would be not too inconsistent with the current size. A guide to printing costs would be the 2015 costing for 10,000 copies from Foot and Playsted, at \$7550 + GST. It would be not be unreasonable to allow a figure of round \$2000 + GST for graphic design work.

2. Tearoff Map with Business Addresses on the Back

A number of years ago Damian Mackey asked Julie Hawkins to look at a tearoff map (copy attached) He was keen to incorporate ads for various businesses. It was designed to set up the artwork so that although it was supplied as an A4 tearoff, in a pad which could also be folded to a standard brochure size (100 x 210) to provide some degree of flexibility in how it could be given out in other places, e.g. as a pre-visit brochure in a brochure rack.

The idea for these being that all the Southern Midlands towns would be presented in the same style. Whilst the first one would be for Oatlands, other towns would follow. Council would supply Julie with the final proof-read text for the listings on the back and a key for the map.

Graphic Design would be in the order of \$1600 + GST. Based on the existing town map in the Welcome booklet, plus listings supplied (as above). Printing would be \$610 + GST, for 60 pads (of 50 sheets each)

CONCLUSION

The Welcome to Oatlands booklet is well designed and a valued information source for visitors to Oatlands with the revised format ensuring that it would be always current. The tear off maps with business names and addresses on the back is a cost effective manner to market the Village as a collective and would provide a cost effective manner in which production could be managed. Prior to any reprint names and businesses would be modified, added, or deleted as required.

Human Resources & Financial Implications - Budget submission for the forthcoming financial year.

Community Consultation & Public Relations Implications - The Oatlands High Street Traders Group are supportive of these changes and would take responsibility for the collection and collating of the business names, address, etc.

Website Implications - Electronic versions would be available on the website.

Policy Implications - Consistent with previous decisions of Council.


RECOMMENDATION

THAT Council

- 1. Receive and note the Report;
- 2. Fund the development and printing of the revised 'Welcome to Oatlands' booklet for approximately \$10,000; and
- 3. Fund the development and printing of the Oatlands 'Tearoff pads' for approximately \$2,200.

DECISION			
Councillor	Vote FOR	Vote AGAINST	
Mayor A O Green			
Deputy Mayor E Batt			
Clr A Bantick			
CIr A E Bisdee OAM			
Clr K Dudgeon			
Clr D F Fish			
CIr R McDougall			

ENCLOSURE Agenda Item 13.2.1





Welcome to Oatlands

CATLANDS ISA UNIQUE PLACE, seamlessly blending the passwith the present. The town offers vibles the opportunity to connect with their heritage in an authentic, genuine environment whiles enjoying all the benefits of corremporary township services. Located in the centre of Tasmania, it is only one hour's drive from Hobart, and shour and are minutes from faunciestom, making it an ideal location to stop over on your way, or make it your primary base location asyou explore other regions amund the state.

With the largest collection of sandsatine Georgian buildings in Australia, Catalands is a beautiful village, how were it is the surches correated within the sandsate that offer a rare glimpse into the events and people who helped to shape our history and illuminase who we are. The scory of Gatlands tanges from gentry fatmers to hotofous bushtangers to the military and the convic system to colonial emopeneeus; looking to make their fortune. Walk in the footstags of the pass with one of our saif guided or professionally guided walking tours. Conjoinal buildings have been neiwomed as real curriers, galieries, cafés and accommodation. Uncover a hidden, trassue atone of Ostatind's great antique shops, meet local conlopagie and learn the starles behind their cath or visit Cataween, Tasmania's premier knitwaar mil.

Oatlands

3

For resure lowers, Caslands is situated on Lake Dukeron, a wildlife sancuary with abundant birdlife. There are numerous picnic and barbocus facilities situated as the lake and a walking track that Itolows the foreshore. Lake Dukeron that a stoppere anea where campers can stay for 3 nights free of charge. Black and



Southern Midlands Council

Agenda – 27 March 2019

PUBLIC COPY



grey water disposal facilities can be found on the corner of Wellington and William streets and public tollets are located at the rear of the Town Hall and on the foreshore of the lake.

Oatlands has a number of recreational and sponting facilities, including a popular golf course founded in 1902, making it one of the oldest courses in Tasmania A bowling green can be found at the rear of the Ex-Servicement's and Women's Club and the Catlands Swimming Pool, located in the grounds of the old gaol, is open from December to March of every year.

As a major service centre for the Southern Miclands region, Catlands is perfectly positioned to accommodate all your travel needs, including an on-line Access Centre which can be found at the Gatlands branch of the State Library situated in the school grounds. a Multi-Purpose Health Centre with 24 hour emergency services, and a supermarket.



For more information or bookings pleasevisit: Oatlands Heritage Highway Visitor Centre Mill Lane Oatlands TAS 7 120 Phone: (cg) 6254 1212 Fate (03) 6254 1467 Open: gam-spm, 7 days a week murism@southermidlands.tas.gov.au www.southernmidlands.tas.gov.au www.callingtonmil.com.au





Attractions

	HERITAGE
×	The Callington Mill complex: an enduring symbol of our emerprising colonial pass, faithfully restored to full working order.
1ª	The Supreme Court House one of the oldest Supreme Court Houses In Australia
X.	The Military Precinct: a unique insight into Gatlands' foundation and why it nearly became the capital of Vian Diemen's Land.
I.F	Historic buildings — the largest collection of Georgian architecture in Australia.
	Three historic churches, including the Pugin-designed St Paul's Catholic Church.
	TOURS AND HISTORY
	Self Guided Walking Brochure Tours: cliscover the faccinating sorties behind Catlands and his captivating buildings and landscape by grabbing a self guided map and exploring Catlands acyour own pace.
	Visit the Oatlands Historical Society History Room for a first-hand glimpse into QatlandS past through displays and images. Entry is by gold coin donation.
	SPORTING
F	Golf: one of the oldest courses in Australia, established in 1902, it is a pictuitesque public course with 9 holes.
苑	Walking and bike riding: Carlands has all the facilities suited to walking and bike riding. Bikes can be hired from Callington MiL. The Lake Duivenon Walking Track is a gitter place to take a leisurely stroll.

Activities

6 NATURE Bird watching at Lake Dulverton Wildlife Sanctuary. Take a nature walk along the Lake Dulvenon foreshore. Relax with a picnic or barbecue by the take. Fishing sit back and wait for the fish to bite at Lake Duiveton. SHOPPING Hunt for hidden treasures at the numerous antique stores on the High Street, along with many other shops and eaterles. Staying in Oatlands?

STREE CALLAND A GASS \$11.11.08



Accommodation and shopping

Oatlands Retreat



: made broakfast basket to the Callington Mill

BLDSSOMS COTTAILE og 6254 1516 116 High Shwet Oxformin IAS yton

Oatlands

7

Oatlands Lodge Colonial Accommodation SED & BREAKMAST Intel & DECARDST A National Trust convict bulk two-slong samblerer readence (circus trug) in the based of based/bill hibitetic Cellands' Make in our gamel borger with a wood first and using a growt hat Decardshi based/bill and the set setting a growt hat Decardshi trust and the set setting a growt hat Decardshi trust and the set setting a growt hat Decardshi trust and the set setting a growt hat Decardshi trust and the setting a growt hat Decardshi trust and the setting a growt hat Decardshi trust and the setting a growt hat Decardshi trust production of the setting and the setting trustments and services. DITANDE IDDOC on the setting

DATLANDS LODGE 92 High Seven Ov 03 6254 1444 or 0409 BYB 073







PERSONALISED MUGS 43 High Street Datlands

og 6254 oor8 or 0400 983 249 www.bagdad.pottery.com.au E: bagdadpotterytas@gwail.com

Southern Midlands Council

Agenda – 27 March 2019

9



"AVERY ELIGIBLE SITUATION for a rown," said Governor Lachian Macquaria while passing through the district during a visit to Van Diemen's Land (paor named Taomania) in tetr. However, on to add that the vicinity was "well watered and in the that the vicinity was "well watered and in the mids of rich fortile county". Apparently the mids of forth fortile county", Apparently the areas terminode Macquarie of the grain-producing regions of Scotland, so ton years lanet, on 3 june size, he chose an appropriate name for the district, Gatlands, from ous Lands.

Lintil 1855 the Governor of New South Wales was theoretically in charge of Van Diemer's Land, with local administration failing to a Lieucenan-Governor who acced with a great deal of autonomy. Once control of the colony was made independent, the new Governor of Van Diemer's Land, George Anhus, began to pue Macquarid's plan Into action.

The early settlement of Datlands included a military detachment of FLM, 3rd Registrear of Foot (Buffs) who were statistened there in stars, in tary Governori Anthur decided to mark out streets and clear scrub and trees at the Datlands village site. Farmers had been settling the regist in Ersome time and tradespeople were setting up business, having been encouraged to settle in the area by the previous leuromane Governor. Arthur also sent a larger

Lieutenant-Governor. Atthut also sent a larger contingent of the Royal Scall Corps to police the district, particularly to look after the 35 skilled tradespeople whowere establishing the village. As the need for the Corps diminished, theywere distanded and many of the men finished up setting at Darlands. Of these men, some were opperferred somemacors and carpemere, and theirwork can skill be admired in some of the village's old buildings.

Before the Corps were removed from Carlands a gaol and houses for sall were built, along with accommodation for the chain gang who were builting the Main Riad borween Hobar and Laureston. The corricts working on the read were said to be "well behaved and decarous", codit for which was given to fine Police Magistrate, Thomas Ansay, It was said of Ansay that he was strict but genial and had a kind hear.

By 1839, several 'very respectable' people had applied to the government for building blocks within the municipality in Casiands, and a local between was under construction. With an abundance of good cheep building material close at hand, including statements sourced from quarties around Gattands, one of which is still operating today, and clay for brick making from nainty Bathuny's Hill, buildings were up quickly. Much of Castands divelopment sock place in the Bill live in these historic buildings. In 1832, the first proper survey of the town was undertaken by Surveyor William Stanley Sharland who, in a fit of enthustasm, marked out over 50 miles and 400 acres of smeets, Visualising Oatlands as the capital city of Tasmania. It failed to eventuate, however, despite this, Oatlands remains: one of the finese examples of an historic village with the greatest

examples of an historic village with the greatest number of Georgian buildings in Australia. Today, the rownship of Oatlands, with a population of approximately Goo, continues

to be the tutal service centrie of the Southern Midlands district. Since sarly servicement, Galander main industry has been primary production. The Municipality of Galands was proclaimed in 1664 and remained until the Local Government Analgemations in April 1993 in which the olid Galands Municipality sogether with the Green Ponds Municipality became the Southern Midlands Council, with a population of approximately Siloco.

Lake Duiverton

Datands stands on the shore of Lake Duiveron, previously known as Linte Lagson, the leas than flattering Spriking Lagson and later Lake Prederick: Once a popular fishing area and host to many aquatic events, Lake Duiveron has often been recorded as being dry over the pase take years, the longest documented dry occurring recently between 1996, and 2009.

The lake covers 233 hectaries, with approximately 1 hectarie of the lake filled using bore water and contained by a bund wall. This area has been re-stocked with roun for fishing and to encourage the roum of native birds to the widdle samculay. There is a leburdly waiking track around the breshure of the lake,


Self guided tours

Gatlands offers visitors a number of self guided tours to enjoy at their own pace. Each rour has its own free walking rour brochure, readily available from the Datlands Heritage Highway Visitor Centre located at the Calington Mill and selected venues. These tours are:

Guided tours

10 As well as the self guided server tours included on the opposite page, Datlands has four thematic dayimo walking routs that take around 40–50 minutes (not including tours that have been packaged together). Bookings are made through the Gatlands Heritage Highway Visitor Centre. These tours are:





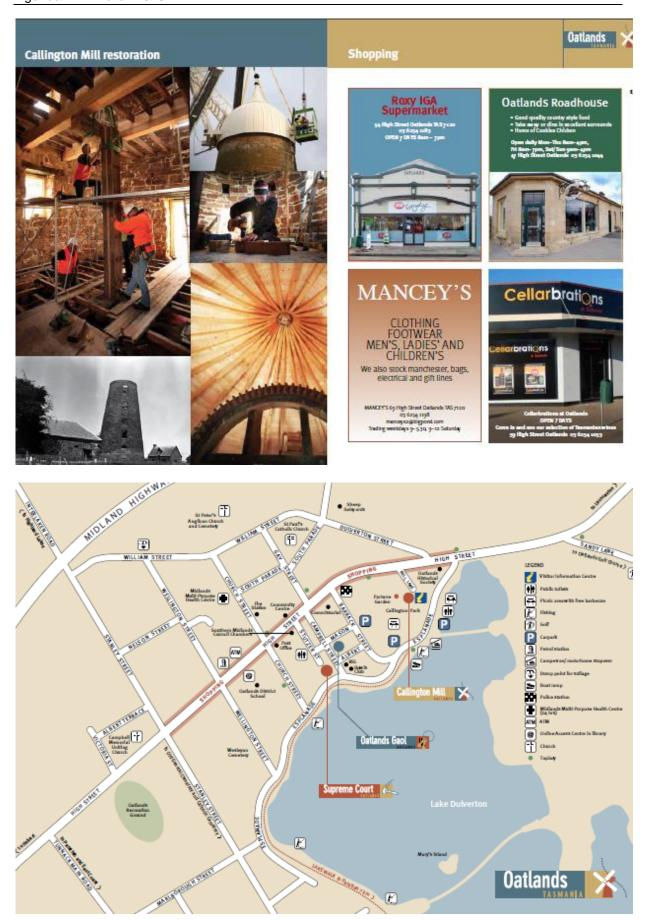
Island, which covers just over a hercare in Lake Duiveron, was granted to Many Aresty Wile of Thomas Ansury, the Police Magistran), by Governor Arbur as a picnic ground, hence its name Many's Island.

dotted with seats and picnic tables. The small

On the far side of the lake, pass Mary's Island, is Weedington. This property is the only land grant in Oatlands still held by the descendants of the original grantee.

mainiem of the Outlands Gani wa





Southern Midlands Council Agenda - 27 March 2019

17

Street tour



High Street

1 HIGH ST

Now a private house, this building was originally known as the Wardour Castle Inn during the 1850s, where the general public would gather to drink. As part of its original use as an inn, it included a balloom and a skinle alloy.

12 HIGH ST. The Manse

The Manse was built in 1866 by George Wilson for his daughter and her husband, the Reverend Lachtan MacKinnon Campbell, first Presbyterian minister of the Campbell Memorial Church.

The Manue, 12 High Screek



30 HIGH ST. The Uniting Church

Formerly The Campbell Free Church which opened in 1856, the church had to be rebuilt with the current spine in taisa when the original go ft. high steeple toppled during a storm, destroying most of the church. The foundation stone for the present church was laid in 1859.

CORNER HIGH ST AND STANLEY ST (39 STANLEY ST): Oatlands Wood Cottage This house was erected in the mid 1840s. The footpath outside has been cut into the natural rock formation, revealing the abundant supply of sandstone that Catlands was built with

Uniting Church, yo sligh Server

40 HIGH ST. Holyrood House

Surrounded by a historic garden, Holyrood House was built in the early tages for John Whitefoord, a Police Magistrate. The house has had a number of uses over the years, including as a grammar school in 1852, it was also, for many years, the home and surgety of a local doctor, and later became a popular restauram before becoming a private residence again.

of Campy, Comer High Stand St

43 HIGH ST. Bagdad Pottery

Having commenced life as a 1950s service scatton, this building is now home to Bagdad Pottery, a govyear-old buisness that recalls from the iconic Salamanca Market in Hobart.

44 HIGH ST Casaveen

Cuttently a knitwear business using locally produced wool, the near building was originally the Ptesbyterian Parish rooms and housed the Sunday school. Datlands' first preschool was established in 1960 and the premises were later used as a Scout and Guide Hall.

45 HIGH ST

Originally a burcher's shop built in the 195es, this building now houses two service businesses to the commulay: one a laundresse, the other self-continued family accommodation.



18 47 HIGH ST. Oatlands Roadhouse

This sandstone shop was known until 1890 as Wright's Butchery. In 1896, William Fisher acquired is and built the extension containing a dining room and shop. The building later " became a general score, an antiquarian book shop and for a time housed the then State Department of Agriculture. The land had a small stone building on it in 1846, and it is thought that this is the building at the rear of the shop. The quality stable at the back is a typical design similar to others in the township

48 HIGH ST. Bakers Cottage

Built by John Baket, this stone-fronted cottage is listed on Surveyor Sharland's 1832 map. The rest of the cottage is built from local bricks. In 1833, it was purchased by Thomas Salmon (nr, the Chief Constable, who had antwed from England in 1816. In 1809 Salmon married Mary Balley from New Norfolk. The couple went on to have ten children. Thomas passed away in 1868.

50 HIGH ST

This land was originally owned by Dr Frederick John Park, the district surgeon. A wooden building was recorded on the corner block site In 1845, and it is thought that this was William Fisher's General Store, which was open during the 188os. From 1873 to 1886 the sandstore building housed the Datlands Grammar School. Since then the building operated as a bank, housing the Commercial Bank of Tasmania, the E.S.B.A. Bank (1921).



Above, Garlanda Road b



"Roxy Talkies" showed films wice a week. Originally the back of the site, behind the building was an early browery (horehound grew profusely in the area and was an essential ingredient in the beer). During the Second World War is operated as a charcoal burning facility

60 HIGH ST. The Kentish Hotel

Erected in 1832, the Kentish Hotel was originally known as the Inversity Castle. A portion of the original building can be seen under the veranda where a keywas kept for free tastings.

61 HIGH ST. The Post Office

This was originally identical to the post office at loss, but much has changed from the original after a topos modernisation. Prior to the building of this post office, postal services were cattled out at three other sites in Catlands.

64 HIGH ST. Former Commercial Bank

Built in 1926 for the Commercial Bank, the weatherboard and brick materials used reflect the building constraints and scant supplies of the Depression etc.

3

66 HIGH ST

Built as a residence around 1881, it became Dandd's Pharmary in the early 1900s, Take note of the othere bargeboards, which were an architectural feature of buildings at the time.

tal Rock, 64 High Scree







contands Town in ru High Street

• 67 HIGH ST: Commandant's House This house was built in 1832, and was the

residence of the Military Commandant for the settlement and district, its original swie is Georgian but it has had later Federatio additions made.

71 HIGH ST: Oatlands Town Hall.

William Henry Lord designed this sandstone building and on 2 October 1886 a contract with WE Duncan was signed for £1,250 (\$2,500) to build it. The Town Hall was completed and handed over to the Datlands council in June. 1881. Since then it has been a centre for local government and public entertainment. At the reat, red brick units have replaced the original Church of England Sunday School, constructed of weatherboard. In the 1940s the school tooms from Stonehenge and Stoner were relocated here to serve as a school library and classroom.

73 HIGH ST. Roche Hall.

22 B& HIGH ST. Raffah

Roche Hall was built by WCH. Chovenon for EL (\$5,700) and opened as a State School In March 1886, with living quarters upstairs



Built prior to 1851 and originally a two storay

store and residence until it was destroyed by fire

in the early 1900s, Raffah was rebuilt as a single

storey home. Ouring the 193os and gos it was a

This cottage was shown on Surveyor Sharland's.

The Carlands municipality was proclaimed from this building's stone terrace in 1861, six years

after it was built. Local legend has it that the Inniceeper of the day bribed the road gang to

plan of 1832. In 1846 the buildings in the paddock operated as a tannery.

88 HIGH ST. Original Oatlands Hotel

popular and busy maxemity hospital.

87 HIGH ST. Winton Cottage

for the Headmastet, it is still possible to see where stone has replaced the upstairs windows. The sandstone wall in the rear car park is a remnant of the gaol cells for prisoners in transit from the east coast, or between Hobart and Launceston. Roche Hall is currently the office of the Centre for Colonial Heritage Conservation and Restoration.

78 HIGH ST. Oatlands Antiques

Now an antique store, Itwas established in 1881. as The Button Bros. General Store A wooden and cast iton veranda originally existed on the front of the building but this was destroyed by a car in 1975 A tannery once operated from the rear of the premises.

79 HIGH ST: Commissarial's Store and Guard House

Erected in 1832, the Commissariat was a military food store. The nearby Guard House has since been demolished. The score was for many years a bakehouse run by the Fish family.

81 HIGH ST This corner costage was drice a bank.



put a curve in the road at this point to bring

90A HIGH ST: Timber and Sandstone Barn

It later became a skin store of feilmongers

Built around 1864, this cottage was once a faircy goods store, before later becoming

a bookmaker's shop. It now operates as a

The Midlands Hotel has been an inn since

18-32 Though extended and rebuilt, part of the

pharmacy. There is an old score corrage at the

Originally the stables for the Midlands Horel,

raffic closer to the hotel entrance

90 HIGH ST. Oatlands Pharmacy

Lockwood & Jilleta

tear of the building.

91 HIGH ST. Midlands Hotel

82 HIGH ST. Eim Cottage

This comage, built in 1837 by Joseph McEwan, was once known as Musgrave Cottage. It is where Irish political prisoner Kavin Izod (Poheny stayed for a shortwhile in stage. The house has also served as a girls' school, and later as a branch of the Union Bank of Australia. The name related to two elim trees that once grew in the front garden.

02A HIGH ST: Apple House Australia

This building was once a bakery and was originally part of 64 High St. Skin stieds were also at one time located at the tear of the building

83 HIGH ST. Police Station

Originally the site of the Gatlands Hotel, which was built by Samuel Page, a well known and successful coach proprietor, and demolished in 1971. The township stocks were alongside the

building in Barrack Street. The stocks were in a timber frame in which an offender's ankies and wrists were secured in a seared position, exposing them to public ridicule.

84 HIGH ST

Built in 1858 and leased by a saddler from London for many years, it then became a General Store. Towards the Second World War the ptemises became a shoe maker shop. The shop from was replaced in the 196cs to make way for a modern takeaway, hence the expansive windows which are now in place.

85 HIGH ST The Stables

The Stables were originally etected for the adjacene Caelands Hotel by Samuel Page to change and stable horses for his coaching service, it is now home to the community Radio Station, a restaurant and a meeting area.



Rattals, 84 High Some

original building can be seen in the testored bar to on the northern sine

92 HIGH SE Datlands Lodge

A two story Georgian residence built in the 1830s, it later became a school foryoung ladies. There was also once a shop on the southern side of the building, but only an outline of this structure remains on the stone facade.

93 HIGH ST

Originally part of the Califration Mill complex. selling bread made from flour ground at the mill, It later became Coops Meat Baraar and was one of Clattands' early post offices. It is now a private residence

96 HIGH SE Haywood House Purchased by Thomas Haywood in 1839 for £135, it is a combination of stately dwelling and

2

99-103 HIGH ST: Lake Frederick Inn

This inn complex was built by George Altcheson, a former convict stonemason, in 1853. The row shows the elements of a coaching line 99 being the inn itself, and nos. tot and tog originally being cottages for the licensee and yard manager. Between 99 and 101 was the coaching yard, which included a 12 stall stable block at right angles to the ternaining coaching house. Each of the dwellings originally had their own yards, kitchen gardens and a paddock for animals stretching back to the lake,

AL AN 100 - H E. T.

25

4 102 HIGH ST

An early building of Darlands, at one time it was two conjoined shops. Mrs Pysh sold billes and jewellery, while her husband was the town barber and underaket, with the morgue being in the small shed at the roar of the premises.

104 HIGH ST. Amelia Cottage

A brick house, apan from the north end of the house which is some, it is currently colonial accommodation. Built by Thomas Buttoping in 18758, it operated as a changing station for horses between Launceson and Hobart.

110 HIGH ST

The current building was energied in spaz to replace an old comage built in the isspas that was painty bolow stream level. This building's use has been continually relivement as a residence, a blacksmith's strep, a second-hand bookstore, a hairdnessing salon, a National Trust shop and a blacut factory.

12 6 High Street

116-118 HIGH ST

These are Gatlands' only examples of conjoined red brick conages. Built in 1835, the bricks are convict made from local brickfields.

120 HIGH SE Cantwell's Store The original cortage dates from s84o by the

great-granddaugher of Lieutenam Governor David Collins, the founder of Hobart Town (rais-g). The shop was added in Hilly by John Adam. The interior contains a wealth of cedar shelving. Intings and Tixures.

122 HIGH ST: Geary's the Bootmaker and the Public Pound

Robers Geary built this shop in the 1924s and operated his boot making business from here. The Centands Public Pound was originally located on the land in the backyard of this property.



124-138 HIGH ST

This now of contages was built on land previously owned (before skig) by Thomas Browne, the police clerk. The land was consequently subdivided over the years. The area was once known as Wapping.

Mill Lane

The Calington Mill was built in skyr by John Vincent and consess of the Mill, the Mill Owner's House, Granary, Miller's Cottage and Stables. It operated as a wind-driven floor mill for approximately six decades. In later decades wind powerwas supplemented by the addition of a seare negline for use when there was a lack of wind. By the end of the certury grinding flour had ceased and unfortunately a fire descripted all wooden elements. The mill swer remained an empty shell for most of the auth certury, until restoration work commenced in the sayors. The recenstruction of the milk was completed in acto, after 3 years of planning.

Wellington Street

34 WELLINGTON SE Original Railway Station This Railway Station served the 7 km spur line from Outlands to Paratalit, where it joined the Nonth-South Main Lina. The spur line operated from May sels; until June 3yay.

37 WELLINGTON ST. The Old Bakehouse


Originally built in the seyas, it was destrayed by fire in the spoos I repetated as a bakery for many years by the Fish family who are still producing bread and fruitcakes in Hobart.

Gay Street

3 GAY ST. Former Rechabite Hall Standing on land purchased around tig/s, the Hall was built by Fish Brohers. It has also saved as an Anglican Sunday School, a temporary school, dance venue, social events, fails and the Clatiands Markor. It is now a community hail, having been bought and nessored by the community.

CORNER OF GAY ST & WILLIAM ST. St Paul's Catholic Church

A beauthul and significant example of a gothic church designed by the English antitect Augustus Welty Pugin (bit2–52) and construction in 1850–51 hor Robert Wilson (9794–1866), the first Elshop of Hobart Town. There is a booken available about the churd's history or visit www.puginfoundation.org/ oatlands/ for more information.



Campbell Street

CAMPRELL SE: The Supreme Court House Built in 1829, the Supreme Court House is one of the oldes buildings in Coatands. A feature not units is the beautiful domed not exposed in the main toom. Near the back door are the calls where the prisoners awaiting trialware kep: The Supreme Court star her unit lab?. The Supreme Court House is open to the public.

CORNER CAMPBELL ST AND MASON ST Engulied by the current IRSI, the corner of the current building shows the remains of the

Watch House, which originally contained two look up cells, a solitary confinement cell and accommodation for the police constable. It was designed in 18/y6 by John Lee Archet

Mason Street

MASON ST. The Gaoler's Residence The Gaoler's Residence, as part of the Military Precinci, is a two storey classically Georgian sandstone building, it was constructed to house

l

administrative spaces, as well as the original Men's and Women's Division kothens.

William Street

WILLIAM ST: St Peters Anglican Church Building of the Church commenced in 1838 (oniginally as a Church of England) when a perition was signed by Datiands residents asking for a church and the appointment of a chargyman for the district. Robert De Little and John Lee Archer draw up the plans. The Recovy, Initially was stonyed, was built at the same time and both are shown on Califer's map of the area in 1846. The stonemation was George Altcheson.

TOWN CEMETERIES Anglican Cemetery

A djaperi: to St Peters Anglican Church in William St, this cemerery contains the grave of Thomas Answy (1777–1851).

Old General Cemetery

Oid General Context of Chaiham and Stanley stroots, this laway connextly is the oldest in Garlands, with records daring hack to laway. Successful businessman and coachman Samuel Page is burled here, the Page family have an impressive monument, as well as many corvices, soldiers and early

Wesleyan Cemetery


Opposite the Old Railway Station in Wellington Street, this site contains the remains of the old sandscone Wesleyan Chapel, demolished in the 196os. This picturesque she still has a number of 27

sandsone combsiones. Presbyterian Cemetery

(Uniting Church) This lovely comereny is located on Charham Street along Paratale Main Road, it contains graves dating back from the 1850s and has a number of family plicts.

Catholic Church Cemetery

Situated behind a hedge of large pines in Drazham Street (behind the Old General Centerery), it is set on Lake Duivenon's foreshore.



the Gapler and his family, and also cortained administrative spaces, as well as the official

Southern Midlands Council



HERITAGE HIGHWAY

The Heritage Highway runs through the heart of Taxmania with much of the Heritage Highway running rune blowled gith Wildlands Highway (k,t) — the main transport route between Taxmanid's northern and southern population contros. The Midlands Highway bypasses many of the historic towns that were on the first Main Road built in 1855 however many parts of the original task and be seen from the highway and are still accessible by cat. Sinay from the essablished path and rediscover the hidden masks and buildings of Taxmania's past.

THE MAIN ROAD

It was during his first visit in table that Governor Macquarie, who is considered to be the bather of Australian roads by some historians, saw the need for a road to join the northern sentement of Pon Dailymple (how George Town) to Hobart in the south. The following year he save; James Meehan, his survivor generati, to peg our and thain a main road between the two sentements, including hour sites along the road as military poss. These were Laurcescon, Penh, Jericho and Brighton.

The Main Road took 15 years to complete, with construction finally being concluded in size, however it had been consistently used by ravellets during its construction. The route between Lauresson and Haben took 15 hours to complete via stage coach.

HEADING NORTH FROM OATLANDS Tunbridge

The first mail exchange on horseback took place at Turbitidge in tasks, with sentement of the atrac coming worycers have in stitut. This area graw rapidly as work on the Main Road began, and the town became an important coaching stop beween Holtant and Launceston, with three cracking lines, each associated with a different company. Turbitidge is also the site of Australia's olideer single span wooden bridge, built by convicts, and spanning the Blackman River, a rate occample of a sandborne Ridge with wooden decking. This bridge was used as a meeting place for itsh political excless during the early days of sentement.

Ross

The history of Ross began in tast when a gathion of soliders was established at the ford of the Macquark Rev (Sevenor Macquarie named it after himself) to protect the development of the future tawn. In says a some bridgewas built to gath the river is still stands today, making it the third oldest in Australia. Throughout the nineteenth cansuly Ross was an important stopower point between Launceston and Hobart. It was a horse toath changing point, a tawn for the local gardson and an important destination for produce from the sumunding fatts.

Campbell Town

Campbell Town was established in the tables as one of the chain of gartison statists between Launceston and Habar. Today, it is the centre of the fine wool and beef castle production industry. Of interest is the Hattid Cany Memorial Castware was bom at Campbell Town and together with Wiley Post set the factod for aetial circumnavigation in 1931. Campbell Town and Bichene, numling off and stavelling along highway Bay towards Lake Loaks which is a popular fishing spot.

HEADING SOUTH FROM OATLANDS

Detour slightly off the main highway to see the mud walls of jericho, the remains of a convice probation station and the Commandard's Cottage, which was built in stay. Sented in task, jortcho is one of the oldest cownships in Australia. The main road of jortcho contains many fine oscamples of early colonial standstone and hiscoure and constructions, including oxamples of convict- cut cutvers, bridges and walls, many of which state from the Hisps. Visit the former St james' Anglican Church (now the jortch Hentage Centro) contexts and view the grave of join Henten Bisdoce, the first Australianbotm recipient of the Victoria Cross.

Kempton

Kempton, originally Kemp Town, was named after Anthony Team Kemp, the Itris section to receive a lated gram in the district. Kemp had been a key figure in the inflamous NSW "Rum Corpet, and once in Van Diemen's Land he quick quick his position to gain control over the colony's num ende. By fair means and foul he increased his weath and established 29 the grant homestead of Mourk Remon just north of Kenpton on the Milliands Highway. Kempton once boarsed a flour mill, a brewey and numerous house and coaching Innswhich casered for the traveliers of the day.

HEADING EAST FROM OATLANDS Colebrook

Calebrook, originally named "Jenusalem", dav eloped atound a substantial convict probation station in the takes. This, and Calebrook's place on the coaching muse, take is seen destined to become an important town, so much so a Paglin designed church, St Ramk/K, was built between takis and sity. There are still a number of historic buildings in the area.

Campania

Campania developed for the railway which opened in size (an land that was proviously part of the Campania Estate, owned by James Brock. The small sownihls of Campania contains soveral rootske examples of colonial architecture and the Flour MIII Park with its bronze sculpture is a nice place to stop for a picnic, barbecue or las a nes.

For further Information on historic townships In the region please visit the Catlands Heritage Histway Visitor Centre, Mill Lane, Datlands,



Useful information

30 Banks and ATMs:

ANZ Bank ATM, 56 High St Commonweakh Bank, 76 High St

Fuel:

BP Service Station, 52 High St, PH 6254 1533 Hairdresser:

Frieshalt, 56 High St, PH 6254 1125

Historical Society: 107 High St, PH 6254 1111

Internet Access:

Online Access Centre, High St (In the Oatlands District High School), PH 6254,0093

Open: soam-tpm Monday to Friday, spm-gpm Tuesday and spm-gpm Thursday

Laundromat: 45 High St, PH 6254 0075

Medical:

Midlands Multi-Purpose Centre (24 hours), 13 Church St, PH 6254 5155 Pharmacy: 90 High St, PH 6254 1365

Newsagency: 65 High St. PH 6254 1075 Police Station:

83 High St, PH 6254 oo14 For emergencies please dial ooo

Postal Service: Australia Post, 61 High St, PH 6254 1260

Public Tollets: Public tollers are located at the tear of the Town Hall, 71 High St, and on the foreshore of Lake Dulvenor, on the Esplanade. Southern Midlands Council/Service

Tasmania: 71 High St, PH 6254 5000

Supermarket: IGA 54 High 54 PH 6254 1183



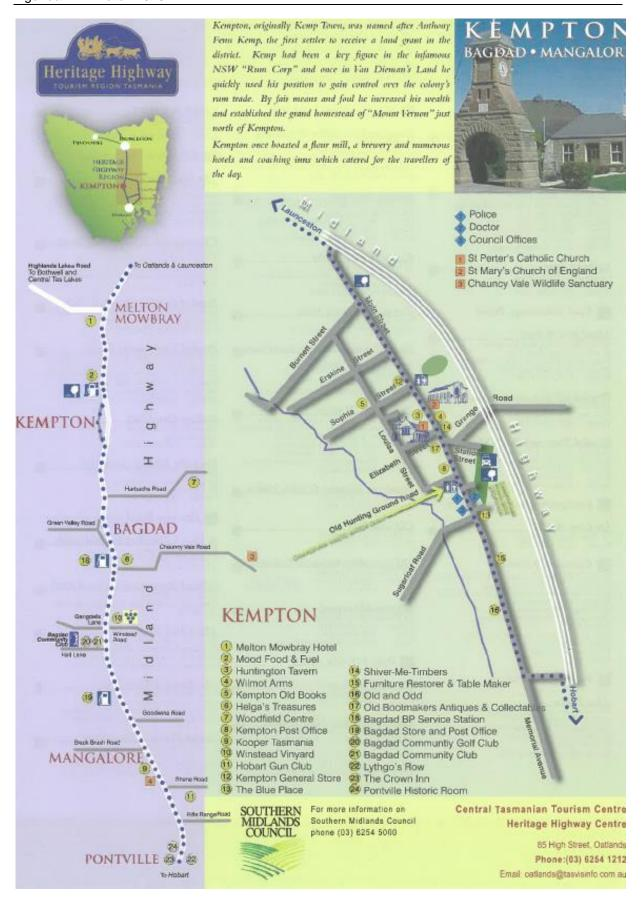






Southern Midlands Council Agenda – 27 March 2019

PUBLIC COPY



13.3 Business

Strategic Plan Reference 2.3.1a, 2.3.1b & 2.3.1c Increase the number and diversity of businesses in the Southern Midlands / Increase employment within the municipality / Increase Council revenue to facilitate business and development activities (social enterprise).

13.3.1 ECONOMIC DEVELOPMENT & TOURISM STRATEGY (WORKSHOP OUTCOMES)

Author: GENERAL MANAGER (TIM KIRKWOOD)

Date: 21 MARCH 2019

ISSUE

To report on the outcomes of the Council Workshop held 5th March 2019.

BACKGROUND

The purpose of the workshop was to:

- a) consider the possible scope of an 'Economic Development & Tourism Strategy'; and
- b) to advance the preparation of a draft consultancy brief to prepare same.

DETAIL

At the commencement of the workshop, the Deputy General Manager presented a 'Southern Midlands Economic Development Strategy' paper that was used as the basis for discussion.

The paper included the following components:

- The Economic Development Vision
- Role of Council
- Strategic Alignment
- Framework (example)
- Principles
- Priority Sectors and Actions
- Underpinning Priority Sectors
- Monitoring and Evaluation

The following dot points were captured during the discussion which highlighted the range of issues identified.

- Separate dedicated workshop to focus on the Southern Midlands Council Historic Heritage Strategy - suggested Heritage Tourism Sub-Committee.
- Need to review T21 Key Strategy + Heritage Highway Tourism Region Association Destination Action Plan.
- UTas research into Oatlands World Heritage sites.

- Marketing issues / requirements:-
 - Lake Dulverton (bird watching/walking track/camping etc.)
 - Op Shop/Bargain Centre (open 7 days)
 - Visitor Information / Heritage Hub
 - Brochures (travelling the SM update required?)
 - Old Kempton Distillery / Wineries etc. in municipal area
 - Chauncy Vale
 - Food/beverages to compliment heritage sites
- Constraints: Lack of resources / expertise.
- Combine strategies into 1 succinct document with set actions? Discussion that the Strategic Plan is the strategy.
- Drive to develop tourism.
- Specific development opportunities (Rhyndaston gorge/wildlife/native).
- Lobby State Government re Highway upgrades and the impact on towns and villages due to extended travel times (visitors not stopping).
- Partnerships continue partnerships with local traders groups etc.
- Request Tourism/DST representative(s) to address Council.
- Tourism Development Strategy Report from early 2000 (Bob Graham).

At the conclusion of the Workshop, it was generally acknowledged that the engagement of a Consultant would be premature as there were sufficient number of priorities and initiatives that can be addressed in the short-term. Any available resources can then de directed into specific projects or activities.

At this initial workshop, the following priorities were identified under the individual 'framework' headings:

- 1. Agriculture, Forestry and Fishing
- 2. Construction
- 3. Manufacturing and Food
- 4. Energy (service level support for development opportunities)
- Transend Infrastructure
- Community / Farm Solar
- 5. Events
- 6. Retail and Service Sector
- 7. Visitor Economy
- Focus on conversion / spend / quality
- Heritage & Cultural Tourism
- Food & Beverage Tourism

Visitor Information

- Digital / Paper / Site Specific (municipal area)

Infrastructure -

- Accommodation Facility
- Development of Lake Dulverton
- Structure Plan (Oatlands) Linkages/Parking/Access/Signage
- Development of Parks / Gardens / Playgrounds

Further detail can be inserted under each category as each of the respective issues are addressed and plans/actions confirmed.

Following endorsement of the broad outcomes from the workshop, Action Plans will be prepared for each of the priorities identified.

Human Resources & Financial Implications – To be addressed as part of developing the action plans.

Community Consultation & Public Relations Implications – To be addressed as part of developing the action plans.

Policy Implications – N/A

Priority - Implementation Time Frame – subject to available funding.

RECOMMENDATION

THAT:

- a) The information be received;
- b) The outcomes of the workshop held 5th March 2019 be confirmed, noting that action plans will be prepared for each of the priority issues identified; and
- c) A representative from Destination Southern Tasmania be invited to address Council at its next meeting, the intent being to inform Council of the organisation's activities and the resources that may be available to assist Council in its endeavours.

DECISION			
Councillor	Vote FOR	Vote AGAINST	
Mayor A O Green			
Deputy Mayor E Batt			
CIr A Bantick			
CIr A E Bisdee OAM			
CIr K Dudgeon			
Clr D F Fish			
CIr R McDougall			

13.3.2 PROPOSED DEVELOPMENT OF AN OATLANDS STRUCTURE PLAN

Author: MANAGER DEVELOPMENT & ENVIRONMENTAL SERVICES (DAVID CUNDALL

Date: 21 MARCH 2019

ISSUE

Consideration of a proposal to develop a structure plan for the township of Oatlands.

BACKGROUND

Councillors will be aware of previous local strategic land use planning exercises such as the Bagdad Mangalore Structure Plan, the Campania Structure Plan, the Oatlands Integrated Development Strategy (OIDS), and the Midlands Economic Development and Land Use Strategy (MEDaLS).

An initiative is now proposed to formulate a structure plan for the township of Oatlands.

The catalyst for a structure plan has been the following recent events:

- The granting of the permit for the Aquatic Centre; and
- Securing grant funding for the Aquatic Centre
- The Whiskey Distillery and associated rezoning at 99 High Street and Callington
 Mill
- The handover of Callington Mill to Callington Mill Pty Ltd n association with the whiskey distillery; and
- Current closure of the Callington Mill Visitor Centre and visitor services such as tours, café and retail
- Council furthering the recommendations of the MEDaLS to:
 - Support a large scale accommodation venue in Oatlands
 - Zone land to allow for a "Rural Services Precinct" in the vicinity of the current Light Industrial Zoned land in Stanley Street (toward the Midland Highway) and encourage such business in Oatlands.
 - Progress of the Heritage Hub/Centre for Heritage at the Commissariat land
- Success of the Heritage and Bullock Festival
- Progress of the Master Plans for the Oatlands Gaol and Commissariat
- The Destination Action Plan adopted by Council in Council's Strategic Plan recommends the following actions to grow and sustain tourism summarised:
 - Improved way finding and visitor precinct experiences
 - Improved visitor amenities and rest stops
 - Structured planning for villages in the Midlands.
 - Improved event spaces.
 - Collect data on visitor experiences and implement programs to meet visitor needs or address issues
 - Build visitor walking and track experiences i.e. links between heritage High Street precinct and Lake Dulverton and Callington Park.

The need for a structure plan was also foreshadowed in the following strategic documents and plans:

 OIDS – specifically the development of the Oatlands Urban Design Framework that would facilitate better access to facilities, such as recreation facilities and event spaces, provide attractive streetscapes, and improved linkages between key sites.

Also to ensure that services, facilities, retail space, together with parking areas are accessible and convenient.

- Joint Land Use Planning Initiative- Settlement and Open Space Strategy, July 2010 specifically create an "Oatlands Civic Hub" to create an important link to and from Lake Dulverton, Callington Mill and the residential areas, design a network of corridors that encourage walking and cycling. Also to create a central space in the township.
- Oatlands Streetscape Plan, 1999 elements of the plan have been progressed over the past 20 years. However it is very much in need of review and no longer considered the guiding plan.
- MEDaLS Stage 1 of the project identified a number of actions and initiatives to be undertaken by Council. Of relevance to Oatlands are further support for the Oatlands Heritage Precinct, supporting a large scale accommodation facility in Oatlands, support a heritage collection facility in Oatlands, support heritage construction and education, and a rural support services precinct.
- Callington Mill Precinct Plan, October 2006 In need of review, but essentially a plan to improve accessibility and increase visitor numbers to the Callington Park area.

In summary, a range of factors and issues now point to a need for a detailed structure plan to be undertaken in Oatlands.

A structure plan would mean that Council has:

- A clear, concise and specific plan for the future development of Oatlands;
- The community have input into this plan
- Council are ready and "on the front foot" when large scale development such as the Aquatic Centre open for business
- The community have a sense of certainty about the future of Oatlands and can plan for this future together
- Council can plan capital works in accordance with a strategic plan
- Council, and the community, have a better chance of accessing grant funding and the like where such funding will contribute to the greater good of the community when in accordance with a modern strategy/plan.

There are many titles, descriptions and differing approaches to achieving these outcomes. These can take the form of "Local Area Plans", "Master Plan" or "Urban Design Framework". The term "structure plan" is given to this project as such a plan can be encompassing of both high level strategic directions and also provide detailed design solutions.

It is envisioned that the Oatlands plan will be detailed and provide succinct and clear recommendations. Allowing for the township to grow and develop in a structured and logical manner that will meet the current and future needs of the town.

DISCUSSION

Council Officers have met on two (2) occasions to discuss progressing a structure plan.

A steering committee will need to be established should Council seek to progress with the Recommendations of this report.

A structure planning exercise will focus on the following (in no particular order):

- Focus on the area of land around Callington Mill, Callington Park, Lake Dulverton Foreshore, Council Chambers, and the Aquatic Centre as the "central hub"; and
- Any plan will need to consider the town as a whole with linkages to school, recreation ground, Midlands Multi-Purpose Health Centre, High Street Shopping, Lake Activities, access to and from the Midland Highway and parking areas;
- Any plan will need to identify and consult with the whole community beyond the "central hub" area
- Stakeholders, community (and of course Council) must come on board early
- Further the following objectives:
 - Encourage greater visitor numbers to stop and stay for longer in Oatlands
 - Encourage greater retention of population and encourage new residents
 - Support local business and service providers through improved town amenity, greater visitor numbers, and through residential and business growth
 - To involve the community in future use/development and accessibility to Callington Park
 - To maximise the use of space and linkages between key development areas
 - To ensure any plan is aligned with current State, Regional and Local Strategy
 - To attract further investment and funding for infrastructure
 - To leverage off planned development and the current values of the town.
 - Through healthy urban design and modern open spaces continue to grow a healthy active community.
- Other key issues to be addressed:
 - How can we better use the Callington Park as a thoroughfare between the High Street and Lake Dulverton; and
 - A traffic management study and plan to addres parking, access and related traffic management issues.
 - Review zoning of land
 - Create a detailed parking plan for Oatlands
 - Ensure urban design, infrastructure works meet obligations and requirements under the Disability Discrimination Act; and
 - Take into consideration the *Healthy By Design*, active living guidelines
 - Ensure there is adequate land and infrastructure available to meet future demands

In dealing with all the above issues, within one integrated process, the plan would constitute a structured and strategic approach for the future development and direction of Oatlands.

PROPOSED APPROACH

It is proposed that Council secure external funding to engage a suitably qualified consultant to undertake the public consultation, data gathering and to prepare the plan. The consultant would be guided by Council via a steering committee.

Two (2) elected members should sit on the steering committee.

A project brief will need to be prepared. The brief will detail, as provided in this report, the background and need for such a plan and the required outputs (deliver a strategic planning document with the associated design plans).

Public consultation is an integral component of the plan and the community will be engaged early in the process. The scope of the consultation and the methodology is a matter for the consultant, in any response to the brief, but in principle the consultation must be open and all inclusive. This could be a mixture of workshops, communications through social media and written submissions.

The project will therefore be a number phases in the following order:

- Data gathering and snapshot of Oatlands, including any projections and assumptions
- Community Consultation
- First draft plan completed
- Community consultation of draft plan
- Steering Committee to endorse plan
- Council and funding organisation to endorse plan

COST AND POTENTIAL FUNDING

The *Campania Structure Plan 2015*, was a similar exercise, funded between Council, former Department Economic Development Tourism and the Arts (DEDTA) and the Education Department. Each contributed \$5000 for a total \$15,000.

It is expected a plan for Oatlands would require some more detailed design guidelines and plans for open spaces, parking and potentially street scaping. The total cost is likely to be higher than \$15,000. An amount of \$25,000 would be considered a reasonable amount.

If external funds can be found, it is likely Council would need to contribute a percentage of the total. Council should be prepared to provide at least \$10,000 in cash plus in kind resources.

FINALISING A PROJECT PLAN

Per the Recommendations of this report, a working group will need to be established. The group can prepare a project plan together with the project brief. **Human Resources & Financial Implications -** The proposal is for Council to budget an amount of \$10,000 cash. This would be a suitable figure to assuming the total cost would be in the vicinity of \$25,000 plus in kind resources.

Council officer time would be required for project management and technical input. A number of Council officers would be involved.

Community Consultation & Public Relations Implications - Though it is proposed to undertake an all-inclusive public consultation process it is essential that key stakeholders such as government agencies and service providers are targeted in any consultation.

The project plan – which would be drafted with the working group - would clarify the opportunities for involvement of the key stakeholders and the general community.

Policy Implications - The process will likely result in recommendations to Council for amendments to the planning scheme, capital works and ongoing maintenance programs, other policy documents and partnerships.

RECOMMENDATION

THAT Council:

- A. Undertake a structure planning exercise for the township of Oatlands if appropriate funding can be sourced.
- B. Council to dedicate upto \$10,000 cash budget allocation, plus in-kind support from Council officers to be further considered post Council Budget Workshops.
- C. Council to seek cash funding from Department of State Growth and/or other organisation.
- D. Council to nominate two (2) elected members to join the project steering committee.
- E. A report be provided to a future Council meeting with a project plan and proposed funding arrangements for confirmation to proceed.

DECISION		
Councillor	Vote FOR	Vote AGAINST
Mayor A O Green		
Deputy Mayor E Batt		
Clr A Bantick		
CIr A E Bisdee OAM		
Clr K Dudgeon		
Clr D F Fish		
CIr R McDougall		

13.4 Industry

Strategic Plan Reference 2.4.1 & 2.4.2

Retain and enhance the development of the rural sector as a key economic driver in the Southern Midlands / Increase access to irrigation water within the municipality.

14. OPERATIONAL MATTERS ARISING (STRATEGIC THEME – LANDSCAPES)

14.1 Heritage

Strategic Plan Reference 3.1.1, 3.1.2 & 3.1.3

Maintenance and restoration of significant public heritage assets / Act as an advocate for heritage and provide support to heritage property owners / Investigate document, understand and promote the heritage values of the Southern Midlands.

14.1.1 HERITAGE PROJECT PROGRAM REPORT

Author: MANAGER HERITAGE PROJECTS (BRAD WILLIAMS)

Date: 20 MARCH 2019

Attachment:

Final Project Report - 5x5x5 and Heritage reGeneration Project

ISSUE

Report from the Manager, Heritage Projects on various Southern Midlands Heritage Projects.

DETAIL

During the month, Southern Midlands Council Heritage Projects have included:

- Fit-out and preparation for the 'soft opening' of the Oatlands Heritage Hub and preparations for the official opening. Further details to be provided to Councillors once the date has been finalised in conjunction with the Australian Government representatives. Meanwhile the trial opening of the Heritage Hub has commenced with 5-day per week opening in conjunction with local artisans.
- An event for Keep Australia Beautiful judges was held at the Oatlands Commissariat and 79 High Street, with tours of various heritage sites and projects as part of the wider program.
- Establishment of an online booking platform for Council's heritage buildings.
- Meeting with Communities for Children & Hobart City Mission to increase school holiday program to incorporate a junior archaeology program to be based at the Commissariat precinct.
- Hosting a chamber music rehearsal event at the Court House, Gaol and Commissariat.
- Debriefs and report production for the Convict Archaeology in Southern Midlands (CASM) project.
- Providing assistance to the University of Tasmania for an archaeological geophysics program in preparation for next year's CASM project – in search of the Kempton Road Station site.
- Finalisation of research for a forthcoming Tasmanian Historical Research Association publication.

- Co-ordinating the artists-in-residence program: two major residencies in planning, one for winter, one for spring 2019.
- Nearing completion on Kempton Council Chambers works.
- Several statutory heritage referrals have been completed this month.
- Finalisation of the project report for the 5x5x5/Heritage regeneration project for the Heritage Education and Skills Centre. A copy of the project report is provided for information, given that SMC was a partner council in the initiative.

Note that Brad Williams is currently undertaking some work for Derwent Valley Council and Glamorgan-Spring Bay Council on a charge-out basis via Council's resource sharing arrangement.

RECOMMENDATION

DECISION		
Councillor	Vote FOR	Vote AGAINST
Mayor A O Green		
Deputy Mayor E Batt		
Clr A Bantick		
CIr A E Bisdee OAM		
Clr K Dudgeon		
Clr D F Fish		
Clr R McDougall		

THAT the Heritage Projects Report be received and the information noted.

14.2 Natural

Strategic Plan Reference 3.2.1 & 3.2.2

Identify and protect areas that are of high conservation value / Encourage the adoption of best practice land care techniques.

14.2.1 LANDCARE UNIT – GENERAL REPORT

- Author: NRM PROGRAMS MANAGER (MARIA WEEDING)
- **Date:** 19 MARCH 2019
- **ISSUE:** Southern Midlands Landcare Unit Monthly Report.

DETAIL

- The part-time Weeds Officer position has been filled following an interview process held on 5th March 2019. The new officer will commence work on Monday 25th March 2019.
- Kempton Streetscape follow up from the last meeting of the group has been in progress ready for reporting to the next meeting scheduled for Monday 25th March 2019.
- Signage for the shower block, the BBQs / playground and power meter boxes at Callington Park and toilets block at Oatlands has been received and almost all is now in place. This was mostly replacing existing temporary or old signage.
- Helen Geard has done some follow up plant maintenance work around the foreshore of Lake Dulverton and along the walking track. Generally the plants are growing well, but the younger planting sites (less than 5 years old) still need quite a bit of maintenance.
- A Lake Dulverton & Callington Park Management Committee meeting was held on the 12th March 2019 – see separate minutes document.
- The Tidy Towns judge was here to look over Lake Dulverton and other areas of Oatlands. The judge spent some time talking to the NRM staff about Lake Dulverton and the work that has been done in the area in the last two years.

RECOMMENDATION

THAT the Landcare Unit Report be received and the information noted.

DECISION		
Councillor	Vote FOR	Vote AGAINST
Mayor A O Green		
Deputy Mayor E Batt		
Clr A Bantick		
CIr A E Bisdee OAM		
Clr K Dudgeon		
Clr D F Fish		
Clr R McDougall		

14.3 Cultural

Strategic Plan Reference 3.3.1

Ensure that the cultural diversity of the Southern Midlands is maximised.

Nil.

14.4 Regulatory (Other than Planning Authority Agenda Items)

Strategic Plan Reference 3.4.1 *A regulatory environment that is supportive of and enables appropriate development.*

Nil.

14.5 Climate Change

Strategic Plan Reference 3.5.1

Implement strategies to address issues of climate change in relation to its impact on Councils corporate functions and on the Community.

15.1 Community Health and Wellbeing

Strategic Plan Reference 4.1.1

Support and improve the independence, health and wellbeing of the Community.

Nil.

15.2 Youth

Strategic Plan Reference 4.2.1

Increase the retention of young people in the municipality.

Nil.

15.3 Seniors

Strategic Plan Reference 4.3.1 *Improve the ability of the seniors to stay in their communities.*

Nil.

15.4 Children and Families

Strategic Plan Reference 4.4.1

Ensure that appropriate childcare services as well as other family related services are facilitated within the Community.

Nil.

15.5 Volunteers

Strategic Plan Reference 4.5.1

Encourage community members to volunteer.

Nil.

15.6 Access

Strategic Plan Reference 4.6.1a & 4.6.1b Continue to explore transport options for the Southern Midlands Community / Continue to meet the requirements of the Disability Discrimination Act (DDA).

Nil.

15.7 Public Health

Strategic Plan Reference 4.7.1

Monitor and maintain a safe and healthy public environment.

Nil.

PUBLIC COPY

15.8 Recreation

Strategic Plan Reference 4.8.1

Provide a range of recreational activities and services that meet the reasonable needs of the Community.

Nil.

15.9 Animals

Strategic Plan Reference 4.9.1 Create an environment where animals are treated with respect and do not create a nuisance for the Community.

Nil.

15.10 Education

Strategic Plan Reference 4.10.1 Increase the educational and employment opportunities available within the Southern Midlands.

16. OPERATIONAL MATTERS ARISING (STRATEGIC THEME – COMMUNITY)

16.1 Capacity

Strategic Plan Reference 5.1.1 & 5.1.2

Build the capacity of the community to help itself and embrace the framework and strategies articulated through social inclusion to achieve sustainability / Maintain and strengthen communities in the Southern Midlands.

Nil.

16.2 Safety

Strategic Plan Reference 5.2.1

Increase the level of safety of the community and those visiting or passing through the municipality.

Nil.

16.3 Consultation & Communication

Strategic Plan Reference 5.3.1 Improve the effectiveness of consultation and communication with the community.

17. OPERATIONAL MATTERS ARISING (STRATEGIC THEME – ORGANISATION)

17.1 Improvement

Strategic Plan Reference(s) 6.1.1, 6.1.2, 6.1.3, 6.1.4 & 6.1.5

Improve the level of responsiveness to Community needs / Improve communication within Council / Improve the accuracy, comprehensiveness and user friendliness of the Council asset management system / Increase the effectiveness, efficiency and use-ability of Council IT systems / Develop an overall Continuous Improvement Strategy and framework.

17.2 Sustainability

Strategic Plan Reference(s) 6.2.1, 6.2.2, 6.2.3, 6.2.4, 6.2.5, 6.2.6, 6.2.7 & 6.2.8

Retain corporate and operational knowledge within Council / Provide a safe and healthy working environment / Ensure that staff and elected members have the training and skills they need to undertake their roles / Increase the cost effectiveness of Council operations through resource sharing with other organisations / Continue to manage and improve the level of statutory compliance of Council operations / Ensure that suitably qualified and sufficient staff are available to meet the Communities need / Work co-operatively with State and Regional organisations / Minimise Councils exposure to risk.

17.2.1 LOCAL GOVERNMENT SHARED SERVICES UPDATE (STANDING ITEM – INFORMATION ONLY)

Author: GENERAL MANAGER (TIM KIRKWOOD)

Date: 20 MARCH 2019

Enclosure(s):

Local Government Shared Services – Council Update – February 2019 Local Government Shared Services Update – February 2019

ISSUE

To inform Council of the Common Services Joint Venture activities for the month of February 2019.

BACKGROUND

There are seven existing members of the Common Services Joint Venture Agreement, with two other Council's participating as non-members.

Members: Brighton, Central Highlands, Glenorchy, Huon Valley, Sorell, Southern Midlands and Tasman.

DETAIL

Refer 'Local Government Shared Services – Council Update' attached.

Human Resources & Financial Implications – Refer comment provided in the update.

Councillors will note that the Southern Midlands Council provided 151.5 hours of service to other Councils and received 8 hours of services from other Councils.

Details of services provided are included in the enclosures.

Community Consultation & Public Relations Implications – Nil

Policy Implications – N/A

Priority - Implementation Time Frame - Ongoing.

RECOMMENDATION

THAT the information be received.

DECISION		
Councillor	Vote FOR	Vote AGAINST
Mayor A O Green		
Deputy Mayor E Batt		
Clr A Bantick		
CIr A E Bisdee OAM		
Clr K Dudgeon		
Clr D F Fish		
CIr R McDougall		

ENCLOSURE Agenda Item 17.2.1

Local Government Shared Services - Council Update

Council

Southern Midlands

Shared Service Participation in February 2019

159 hours

Summary

In February 2019, 159 hours of shared services were exchanged by the Southern Midlands Council. From this total, Southern Midlands provided 151.5 hours to other Councils and received 8 hours of services from other Councils. Total hours of exchange decreased by 23% when compared to January 2019 (208) and were well above the three-month average of 125 hours per month.

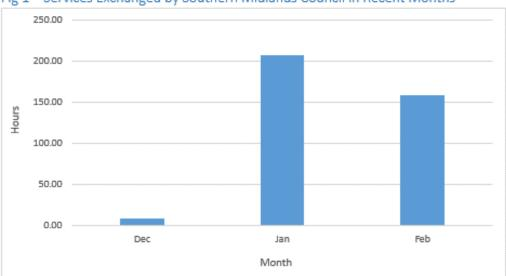
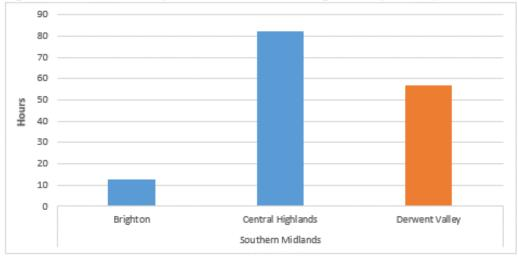


Fig 1 - Services Exchanged by Southern Midlands Council in Recent Months

* Council is not currently a member of LG Shared Services

Services Provided by Southern Midlands Council

Fig 2 - Services Provided by Southern Midlands during February 2019 by Council



U /		<u> </u>
Southern Midlands	152	Summary of Services Provided
Brighton	13	
Permit Authority - Plumbing	13	On site plumbing inspections
■Central Highlands	82	
Planning	76	Planning Services
Animal Control	6	Animal Control Services
Derwent Valley	57	
Asset Management	7	Heritage Advice Willow Crt Subdivision
Permit Authority - Plumbing	50	On site plumbing inspections

Fig 3 - Services Provided by Southern Midlands during February 2019 by Service Category

* Council is not currently a member of LG Shared Services

Services Received by Southern Midlands Council

Fig 4 - Services Received by Southern Midlands during February 2019 by Council

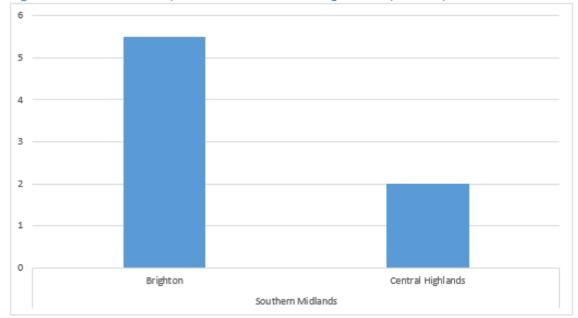


Fig 5 - Services Received by Southern Midlands during February 2019 by Service Category

		<u> </u>
Southern Midlands	8	Summary of Services Received
Brighton	6	
Development Engineering	6	Subdivision Approvals & Inspections
Central Highlands	2	
Works Services	2	Online Contractor Inductions

* Council is not currently a member of LG Shared Services

LG Shared Services Update

February 2019

Summary of Recent Shared Services Activity

945 hours of Shared Services were exchanged between Councils in February 2019, which is an increase of 13% when compared to hours exchanged in January 2019 (834 hours) and is above the three-month average of 729 hours per month.

Fig 1 - Shared Service Exchange Hours in Recent Months

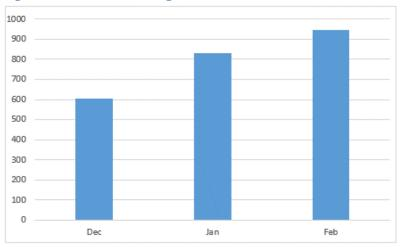


Fig 2 - Details of Current Exchange of Services by Council during February 2019

		Client / Organisation						
Provider Council	Brighton	Central Highlands	Derwent Valley	GSB	Glenorchy	Sorell	Southern Midlands	Tasman
Brighton			8	55	67		5	332
Central Highlands	2					2	2	2
Sorell				44				274
Southern Midlands	13	82	57					
Tasman								

* Council/Organisation not currently a member of the Shared Services Joint Venture Agreement

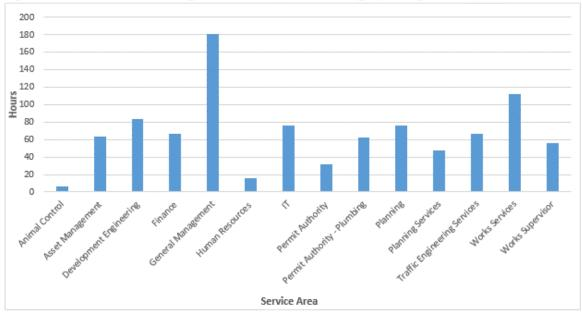


Fig 3 - Details of Current Exchange of Services by Service Category during February 2019

Savings to Local Government

A total of 945 hours of shared services were exchanged between Councils last month. Analysis of Shared Services provision has indicated that both the Provider Council and the Client Council save money through the exchange of Shared Services at an approximate ratio of 50%.

Due to this, it is estimated that the provision of shared services between Councils saved participating Councils and Local Government as a whole \$62,525 for the month of February. This was a result of increasing the utilisation of current Council Staff at Councils providing services and from Client Councils utilising Shared services from within Local Government as opposed to external consultants (on average LG Shared Services rates can be procured at significant discount to external consultant fees).

17.2.2 ORDINARY COUNCIL MEETINGS – MEETING COMMENCEMENT TIMES

Author: GENERAL MANAGER (TIM KIRKWOOD)

Date: 20 MARCH 2019

ISSUE

- 1. Council to consider feedback received in relation to the commencement of Meeting Times; and
- 2. Council to set the Commencement Time for Ordinary Council Meetings.

BACKGROUND

Regulation 4 (4) of the *Local Government (Meeting Procedures) Regulations 2015* states that an ordinary meeting of a council is to be held at least once in each month.

Regulation 6 of the Local Government (Meeting Procedures) Regulations 2015 states:

"Times of meetings

- (1) A meeting is not to start before 5 p.m. unless otherwise determined by the council by absolute majority or by the council committee by simple majority.
- (2) After each ordinary election, a council and a council committee are to review the times of commencement of meetings."

At present, Council Meetings are held on the fourth Wednesday of every month commencing at 10.00 a.m.

Meetings generally alternate between Oatlands and Kempton, with the exception that during the summer months, Council conducts its' meetings at the various community halls within the municipal area.

The "public question time" session at these Ordinary Meetings commence at 12.30 p.m.

DETAIL

At the Induction Workshop held 12th November 2018, Councillors gave preliminary consideration to the issue of meeting commencement times.

Following discussion, it was agreed that the current Meeting Schedule, which is based on meetings commencing at 10.00 a.m., should be endorsed as an interim measure.

This position was reached pending a review following a community consultation process and whether there was sufficient interest to warrant meetings being held of an evening.

Following from this decision to consult the community, an article was included in the January 2019 issue of the Council Newsletter (refer following) and posted to Council's Page 92 of 138

Facebook page and website. It should be noted that the Newsletter is a direct mail-out to all ratepayers in the municipal area.

PUBLIC COMMENT SOUGHT - Commencement Time of Council Meetings

Following the most recent election, the Southern Midlands Council must review and determine the commencement time for its Ordinary monthly meetings. The *Local Government (Meeting Procedures) Regulations 2015* state that a meeting is not to start before 5.00 p.m. **unless otherwise determined by Council**.

Note: The Annual General Meeting, held in December each year, does commence at 5.00 p.m.

At present, monthly meetings commence at 10.00 a.m. and the Agenda includes a 'Public Question Time' section which commences at 12.30 p.m.

Prior to making a determination in relation to future Council meeting times, **Council seeks** input from the community in terms of whether there is sufficient interest to warrant meeting after 5.00 p.m., and whether this would increase the level of community attendance.

In considering this issue, there are a number of factors that need to be considered, including:

- The anticipated level of community attendance (and interest) if meetings were held after 5.00 p.m.
 - (or commenced earlier and extended beyond 5.00 p.m.)
- Whether persons that may be required to address Council in respect of certain matters may be available after hours (e.g. State Government officers are generally more accessible during normal operating hours);
- Additional costs associated with Council officers attending meetings out-of-hours;
- The likelihood of late night travel if meetings extend late into the evening. This is particularly relevant where Council elects to meet in the smaller communities during the summer months; and
- The ability to source additional information during office hours if an unexpected issue arises.

Prior to making a decision in respect to this matter, Council seeks feedback from the broader community.

Written submissions can be sent to the General Manager, 71 High Street, Oatlands or emailed to <u>mail@southernmidlands.tas.gov.au</u>.

Submissions will be received up until the close of business on the 31st January 2019.

A total of six (6) submissions were received:

Margaret Headlam - Woodbury

I think the meetings should be after business hours so more business people would be inclined to stand for council. I would also like to see the meeting times shorter

Too much time is wasted with morning tea and lunch. Whether more people would attend is a valid question. I would also like to see genuine community consultation committees introduced.

Yes it would be difficult to chase up information and interview experts.

The Hobart City council meets in the evening.

Kat Wittmann - Oatlands

At times I would like to attend council meetings and this is not possible with daytime meetings. My business is open 10am to 4pm. Many businesses in Oatlands have similar opening hours.

Council decision making is of great interest to local businesses. The local government process should be accessible to all working residents.

As a new resident I find it extraordinary that in the past meetings would start mid-morning and run for over two hours *before* public submissions are taken ("At present, monthly meetings commence at 10.00 a.m. and the Agenda includes a 'Public Question Time' section which commences at 12.30 p.m."). It should not be normal for a meeting to run over two hours, including questions, the asking of and responses to which should be limited to 2 or 3 minutes.

A 4.30 to 5.15pm start time would ensure an efficient meeting.

It should be possible for key staff to occasionally work eg. 10 - 6pm in order to represent their area. No extra expense to ratepayers should be incurred.

A .5pm start time would avoid mealtimes and not require breaks necessitated by running over 'lunch'. I would be interested to know how often a State government representative, for example, addresses a council meeting. Video conferencing technology should enable remote address in any case. If face to face meetings are necessary, we must remember that Oatlands is not the end of the known world, and travel times are an accepted part of work.

I look forward to being able to make the choice to attend a council meeting.

Jill Bloomfield – Oatlands

I would just like to register my support for the proposed time changes for Council Meetings from 10.00 to 17.00.

As a full time worker, I am not able to attend meetings as they currently stand.

I'm sure you are aware, that I am very interested in improving the accessibility of Oatlands, to make it more elder and disabled friendly.

Having an open dialogue with our local Council, is an important factor in trying to achieve this. This isn't my core business & I would not be able to leave work to attend meetings etc, unless I could make a connection to my workplace.

If the Council meetings are held at a time that I can attend, without having an impact on my workplace, I would be very thankful

Helen Scott - Woodsdale

I wish to lodge my objection to Council meetings commencing at 4.30 pm.

I understand that according to the Local Government Act that council meetings commence at 5.00 pm but if the majority of the council votes for meetings to commence earlier then they may do so.

Having been a councillor for over 12 years I found people only went to the public consultation if they had a problem in the community (e.g. Broadmash it was the waste transfer station and Tunbridge the water plus the tip) On those occasions they would turn

up to voice their frustration. At the time I was elected the meetings were every 3 weeks and meetings commenced at 2.00 pm. This meant that we had afternoon tea and tea as on many occasions' meetings went passed 7pm. (The best tea was at Colebrook we were served corned silverside vegetables served with parsley sauce.) This was ok in the summer and daylight savings but during winter it was dangerous because of the frost and snow.

Then meetings commenced at 10am. People if they wanted knew what the consultation time was and would turn up. Usually it was the same faces every time.

I do recommend that you keep council meetings commencing at 10am and public consultation at 12.30 pm.

Karen Mathieson – Oatlands

One of the key talking points prior to elections was to improve communications within the community. Whilst that promise was fantastic, the reality is that people need the chance to see and hear council in action in a way that is not feasible by reading minutes alone, and also to be provided the opportunity to interact on a personal level with Council and Council Management.

I would like to express my interest and support for Council to change their meeting time.

At present Council meetings begin at 10 am. People in the community that are interested in attending but are employed, and due to the nature of that employment (e.g. self employed, no flex time available) are generally unable to attend a meeting at 10 am. Some may be able to attend if they use an annual leave day or make arrangements with their employer.

Additionally many in the community that are interested in attending meetings work as volunteers and are unable to attend a day time meeting.

I have provided links to the Councils surrounding the Southern Midlands area, and have noted the start times of their meetings:

Hobart Council and Committee Meetings- start time 5 pm.

Glenorchy Council - start time 6 pm

Northern Midlands- start time is 5 pm with public question time scheduled for 6:45 pm Sorell Council- start time 6 pm

Central Highlands - open to public at 10 am

Brighton - 5:30 pm

Glamorgan-Spring Bay- 2 pm or 5 pm (depending on time of year)

The majority of councils meet in the evening. Also of interest is the fact that several of the councils *live stream* their meetings.

Having the council meet at a time that most interested parties can attend will serve in achieving your stated goal of better communication.

I look forward with interest further developments on this subject.

Martin Bloomfield – Oatlands

With reference to a change in the scheduled time for council meetings from 10am until 5pm;

In the January SMC newsletter you have listed a number of considerations for not moving the commencement time and yet not listed any positive reasons for doing so. This does not reflect a balanced view of the matter and one may draw an inference that this issue will not be subject to considered reflection regardless of community response.

For persons employed or self employed locally 9 - 5, the current time of 10am does not allow for attendance. For those working in Hobart or out of area, likewise. A number of people I have spoken with will attend a 5pm start time.

A 5pm start would enable locally employed people to attend and give the potential for those out of area to also attend with minimal disruption to the working day.

In respect to meetings scheduled in 'the smaller communities' where lower public attendance is likely, consideration could be given to retaining a 10am start and live streaming proceedings.

Other areas already hold council meetings in the evening in deference to negative factors you raise in the newsletter.

Hobart Council and Committee Meetings- start time 5 pm.

Glenorchy Council - start time 6 pm

Northern Midlands- start time is 5 pm with public question time scheduled for 6:45 pm

Sorell Council- start time 6 pm

Central Highlands - open to public at 10 am

Brighton - 5:30 pm

Glamorgan-Spring Bay- 2 pm or 5 pm (depending on time of year)

I support the change from 10am to 5pm

In addition to the above, Councillors are reminded of the following two Motions which were raised from the floor of Council's Annual General Meeting held in December 2018.

1. Council Meeting Times

MOTION

Moved by Terry Loftus, seconded by Martin Bloomfield

THAT the elected council trial a six month period with Council Meetings starting at 4.30 p.m. and conclude by 8.30 p.m. Then conduct a community review regarding the best time for all future Council Meetings

CARRIED

2. Public Question Time

MOTION

Moved by Terry Loftus, seconded by Martin Bloomfield

THAT Council retain Public Question Time as Item 9 on the agenda and taken prior to the Council's determination of any reports on that day's agenda

CARRIED

In response to the first Motion, Council resolved that the content of the Motion be considered in conjunction with the overall feedback as part of the broader community consultation process.

In response to the second Motion, it has been agreed 'in-principle' that Public Question Time be held (and advertised) 30 minutes after the commencement of the Ordinary Council Meeting.

DISCUSSION

In reference to the four submissions received, there are differing views (including the suggested commencement time). Other related comments are also provided in the submissions with two people raising the length of Council Meetings as being an issue.

The number of submissions received, or the lack thereof, could also be viewed as an indication of the low level of interest within the community in regard to the timing of Council meetings. This comment recognises the minimal number of comments received knowing the considerable number of people that receive the Council Newsletter together with Facebook and website notifications.

Assuming that Ordinary Meetings will continue to be held on the 4th Wednesday of each month, Council must simply determine the commencement time. Councillors are reminded that Regulation 6 of the *Local Government (Meeting Procedures) Regulations 2015* states:

"Times of meetings

- (1) A meeting is not to start before 5 p.m. unless otherwise determined by the council by absolute majority or by the council committee by simple majority.
- (2) After each ordinary election, a council and a council committee are to review the times of commencement of meetings."

Note: A revised forward Meeting Schedule will be prepared pending the outcome of Council's deliberations.

Human Resources & Financial Implications – To be considered, noting that road safety has been raised as an issue if meetings extend late into the evening. This is particularly relevant during the winter period.

Community Consultation & Public Relations Implications –. Refer detail provided.

Policy Implications - Policy position.

Priority - Implementation Time Frame – Council to determine an implementation date as part of its decision.

RECOMMENDATION

THREE OPTIONS ARE PROVIDED FOR DISCUSSION PURPOSES

OPTION 1:

THAT:

- a) Ordinary Meetings of Council be held on the 4th Wednesday of each calendar month;
- b) All Ordinary Meetings commence at 10.00 a.m. with Public Question Time scheduled for 10.30 a.m.; and

c) A forward meeting schedule be prepared based on this decision.

OPTION 2:

THAT:

- a) Ordinary Meetings of Council be held on the 4th Wednesday of each calendar month;
- b) All Ordinary Meetings commence at (time to be set) with Public Question Time scheduled for 30 minutes after meeting commencement; and
- c) A forward meeting schedule be prepared based on this decision.

OPTION 3:

The commencement time for meetings could vary depending on the time of the year.

DECISION (MUST BE BY ABSOLUTE MAJORITY)			
Councillor	Vote FOR	Vote AGAINST	
Mayor A O Green			
Deputy Mayor E Batt			
CIr A Bantick			
CIr A E Bisdee OAM			
Clr K Dudgeon			
Clr D F Fish			
Clr R McDougall			

17.2.3 LOCAL GOVERNMENT ASSOCIATION OF TASMANIA - GENERAL MANAGEMENT COMMITTEE ELECTIONS

Author: GENERAL MANAGER (TIM KIRKWOOD)

Date: MARCH 2019

Enclosure:

LGAT Nomination Form

ISSUE

In accordance with the Rules of the Local Government Association of Tasmania (adopted at the AGM of the Association on 25 July 2018), an election is required to fill the vacancy on the General Management Committee (GMC) for the position of President and 6 members for a two year term

DETAIL

The LGAT has asked the Tasmanian Electoral Commission to conduct the 2019 election of President and 6 members of the General Management Committee for a two year term.

For a nomination to be valid it must be endorsed through a decision at a Council meeting as described in the *Local Government (Meeting Procedures) Regulations 2015.* Further nomination requirements can be found on the nomination form attached. If a ballot is required, all Councils are entitled to vote.

Priority - Implementation Time Frame – see below timetable.

Nominations open:	Thursday, 28 February 2019
Nominations close:	5.00pm Tuesday 30 April 2019
Ballot material posted (if a ballot is required):	Friday 3 May 2019
Close of postal ballot:	. 10.00am Wednesday 19 June 2019
Declaration of result:	Wednesday 19 June 2019

RECOMMENDATION

THAT:

- a) The information be received; and
- b) That Council consider any nominations for election to Local Government Association of Tasmania General Management Committee (GMC).

DECISION		
Councillor	Vote FOR	Vote AGAINST
Mayor A O Green		
Deputy Mayor E Batt		
CIr A Bantick		
CIr A E Bisdee OAM		
Clr K Dudgeon		
Clr D F Fish		
CIr R McDougall		

ENCLOSURE Item 17.2.3





Local Government Association of Tasmania Nomination Form

Nomination of a candidate for election of President or Committee Member of the General Management Committee, Local Government Association of Tasmania.

Nominations are invited and must be lodged, posted or emailed to be received by the Returning Officer at the address shown below **before 5 pm on Tuesday 30 April 2019.** This nomination must be accompanied by a copy of the Resolution passed by the Council that lawfully nominated the candidate for election. Candidates will be notified of receipt of the nominations by this office.

It is the responsibility of the candidate to ensure that the nomination form is received by the Returning Officer before the close of nominations. Late nominations cannot be accepted.

Each member is entitled to:

- nominate one elected Councillor or Alderman of a Member Council for the position of President of the Local Government Association of Tasmania; and
- nominate one elected Councillor or Alderman of a Member Council for the position of Committee Member
 of the General Management Committee. Members can only nominate a Councillor or Alderman within
 their own electoral district and population category.

Candidate (please print)				
Family Name:	Given nan	nes:	Member Council	
Position: Desident		Committee Memb	er	
Postal address:		Email address:		
Given names for ballot paper: (if different above)	from	Contact phone num	bers:	
		M	lobile	Other
Nominator Name of Member Council:		Hereby nominates t election.	the above-named can	didate for
Name of person authorised to lodge nomi on behalf of Member Council	ination	Contact phone num	bers:	
		Λ	Aobile	Other
Endorsed at council meeting held on:			ist be accompanied b by the Council that law	
Date		the candidate for el		
Signature of authorised person			Date	

The address for lodgement at the Tasmanian Electoral Commission is: Level 3, TasWater Building, 169 Main Road, MOONAH TAS 7009 Phone: (03) 6208 8722 Postal Address: PO Box 307, MOONAH TAS 7009 Email: nominations@tec.tas.gov.au

Electoral Districts

(for the purpose of electing members to the General Management Committee)

NORTH WEST AND WEST COAST ELECTORAL DISTRICT

Members within the electoral district having a population less than 20,000 – one position	Members within the electoral district having a population of 20,000 or more – one position
Burnie City Council	Devonport City Council
Circular Head Council	Central Coast Council
King Island Council	
Waratah-Wynyard Council	
Kentish Council	
Latrobe Council	
West Coast Council	

NORTHERN ELECTORAL DISTRICT

Members within the electoral district having a population less than 20,000 - one position

Break O'Day Council Flinders Council Meander Valley Council Dorset Council George Town Council Northern Midlands Council Members within the electoral district having a population of 20,000 or more – one position

Launceston City Council

West Tamar Council

SOUTHERN ELECTORAL DISTRICT -

Members within the electoral district having a population less than 20,000 - one position

Brighton Council Glamorgan-Spring Bay Council Derwent Valley Council Southern Midlands Council Central Highlands Council Huon Valley Council Sorell Council Tasman Council Members within the electoral district having a population of 20,000 or more – one position

Clarence City Council Glenorchy City Council Kingborough Council

17.2.4 SOUTHERN MIDLANDS COUNCIL - CUSTOMER SERVICE CHARTER (REVIEW)

Author: GENERAL MANAGER (TIM KIRKWOOD)

Date: 21 MARCH 2019

Enclosure:

Draft Customer Service Charter

ISSUE

Council to review and adopt the Southern Midlands Council – Customer Service Charter (as amended).

BACKGROUND

Section 339F of the Local Government Act provides the following:

(1) A council must adopt a customer service charter on or before 1 January 2006.

- (2) The customer service charter is to
 - (a) specify the principles relating to services provided by the council; and(b) specify a procedure for dealing with complaints relating to services
 - provided by the council; and
 - (c) include any prescribed matter.
- (3) The general manager is to make the customer service charter available –
 (a) for public inspection at the public office during ordinary office hours; and
 (b) on the council's internet site free of charge; and
 (c) for purchase at a reasonable charge.

(4) A council is to review its customer service charter within 12 months after a council election.

(5) The general manager is to provide the council with a report at least once a year of the number and nature of complaints received.

DETAIL

Please refer to the Customer Service Charter – enclosed.

A marked-up version has been provided to show proposed minor amendments to the Charter.

Human Resources & Financial Implications –.Nil

Community Consultation & Public Relations Implications –.directly related to Customer Service Charter.

Policy Implications –.Section 339F of the *Local Government Act 1993* requires each council to adopt a Customer Service Charter.

Priority - Implementation Time Frame – Under section 339F of the *Local Government Act 1993* (the Act), a council must review its customer service charter within 12 afters after a council election.

RECOMMENDATION

THAT Council adopt the 'Southern Midlands Council – Customer Service Charter (as amended).

DECISION		
Councillor	Vote FOR	Vote AGAINST
Mayor A O Green		
Deputy Mayor E Batt		
CIr A Bantick		
CIr A E Bisdee OAM		
Clr K Dudgeon		
Clr D F Fish		
CIr R McDougall		

ENCLOSURE Agenda Item 17.2.4



Customer Service Charter

S.339F Local Government Act 1993

May 2016

March 2019

Customer Service Charter



CONTENTS

1.	PURPOSE
2.	GENERAL PRINCIPLES
2.1	Honesty and Integrity
2.2	Professionalism
2.3	Privacy
3.	CONTACTING THE COUNCIL
3.1	In Person
3.2	By Phone4
3.3	By Email4
3.4	In Writing4
3.5	Councillors
3.6	Service Request4
4.	COMPLAINTS
5.	LEGISLATION AND COUNCIL POLICIES
6.	SERVICE STANDARDS
6.1	Contact by telephone
6.2	Contact in writing
6.3	Service Requests
6.4	Complaints
7.	APPROVAL PROCESS

Page | 2

Customer Service Charter



1. _PURPOSE

This Customer Service Charter specifies the Southern Midlands Council's customer service commitment and principles relating to the services it provides.

2. __GENERAL PRINCIPLES

2.1 ____Honesty and Integrity

- (a) We will treat you with respect and be courteous at all times;
- (b)-___We will be honest and transparent in all dealings with you; and
- (c) We will be consistent and impartial in administering our statutory and regulatory functions.

2.2-__Professionalism

- (a) We will always be polite, listen to your enquiry and respond in a professional manner;
- (b) We will endeavour to correct things promptly when they have gone wrong;
- (c) We will provide you with straightforward information and try to provide you with an alternative avenue if we are unable to help with your request;
- (d) We will respond to all enquiries within the timeframe set out in this document; and
- (e) We expect that our customers treat fellow customers, Council team and Councillors with respect and courtesy. Anti-social behaviour including offensive or abusive language, and/or harassing or threatening behaviours, is not acceptable and will not be tolerated. Any Councillor or Council team member havehas the right to ask a customer to cease a conversation or indeed they may leave, if the customer's actions breach this code of behaviour.

2.3-Privacy

- (a)-____We will respect our customers' privacy and handle personal and confidential information in accordance with the Personal Information Protection Act 2004; and
- (b) We will only access confidential information for authorised work-related tasks.

3.-_CONTACTING THE COUNCIL

3.1-__In Person

(a) The Council's Administration Centres are <u>located</u> at 71 High Street, Oatlands and 85 Main Street, Kempton and they are open Monday to Friday from 9.00am00 a.m. – 4.30pm30 p.m. (closed on Public Holidays); and).

Page | 3

Customer Service Charter



3.2 By Phone

- (a) ____Telephone number at Oatlands is (03) 62-545-0006254 5000 and Kempton is (03) 625030146259 3011
 - (b) ____The Council's Switchboard is operational Monday to Friday from
- <u>8.30am30 a.m.</u> 4.30pm30 p.m. (closed on Public Holidays), a recorded message function is available after <u>ourshours</u> that includes an after hours emergency contact number.
- 3.3-By Email
 - _Email address: mail@southernmidlands.tas.gov.au
- ____3.4-___In Writing
 - You may write to:
- The General Manager Southern Midlands Council PO Box 21 OATLANDS, TAS 7120
- 3.5

3.5

Councillors

Contact details for the Mayor and Councillors can be found on the Council's website, www.southernmidlands.tas.gov.au

3.6 Service Request

- (a) A service request may be lodged as an appeal for assistance to inspect, remove, replace, repair or reinstate Council infrastructure which may be damaged, missing or not operating. It can also be a request for a Council service or an appeal for action to be taken in respect of a nuisance, including stray or barking dogs.
- (b) To make a Service Request, please use one of the following options:
 - Complete an online Service Request on the Council's website Home Page: Service Request;
 - (b) Complete a Service Request form, these forms are available from the Oatlands and Kempton Council offices; Administration Contros: or

(c) The telephone numbers are Phone Oatlands (03) 62 545 000

6254 5000 or Kempton (03) 62 503 0116259 3011.

Customer Service Charter



4-._COMPLAINTS

A complaint may be lodged as an expression of dissatisfaction, made to the Council in relation to its services, where a response or resolution is expected. Unsatisfactory conduct of an Officer(s) or failure to comply with the Service Standards will be treated as a complaint.

All complaints will be treated with seriousness, however if the complaint is found to be malicious, or is a repeated complaint to which a response has previously been given, the Council will take no further action. The customer will be informed of this decision in writing by the General Manager.

To make an official complaint, please write to the relevant partydepartmental Manager and ensure the following details are included:

- (a) Your full name, address and telephone number, anonymous complaints may be accepted where there is a potential risk to persons or property; and
- (b) Sufficient details for the complaint to be actioned.

If a Council Officer or Manager is unable to resolve your complaint, or if you are not satisfied with the suggested resolution, you may choose to escalate your complaint to the General Manager. In this case, please forward your original complaint and related information to:

The General Manager Southern Midlands Council PO Box 21 OATLANDS, TAS 7120

If you are dissatisfied with the Council's attempt to address your complaint, you may contact the Mayor or escalate your complaint further by contacting:

(a) The Ombudsman GPO Box 960 HOBART TAS 7001 Phone: 1800 001 170 Email: <u>ombudsman@ombudsman.tas.gov.au</u>

(b) The Director Local Government Division Department of Premier and Cabinet GPO Box 123 HOBART TAS 7001 Phone: 03 6232 7022 Email: Igd@dpac.tas.gov.au

While you can refer your complaint directly to these bodies at any time, we strongly encourage you to approach the Council to investigate your complaint in the firstinstance.

Page | 5

Customer Service Charter



Where a customer makes a complaint that the Council, a Councillor or the General Manager has failed to comply with the *Local Government Act 1993* or any other Act or may have committed an offence under that Act, the customer may, where they are not satisfied with the response, lodge the complaint with the Director of Local Government in accordance with *Section 339E* of the Act.

5-___LEGISLATION AND COUNCIL POLICIES

Related legislation and internal documents include:

- (a) Local Government Act 1993
- (b) _____Personal Information and Protection Act 2004
- (c) ____Right to Information Act 2009
- (d) Unreasonable Complainant Conduct Policy.

It should be noted that some legislation determines approval, public notification and related response times that are outside the framework of this Customer Service Charter eg Land Use Planning Approval Act 1993, Right to Information Act 2009, etc. For further information in respect of State legislation please refer to the legislation online site <u>www.thelaw.tas.gov.au</u>.

6-___SERVICE STANDARDS

6.1 Contact by telephone

- (a) Our team will answer telephone enquiries promptly and courteously;
- (b) We aim to answer all questions at the first point of contact; and
- (c) If specialist attention is needed and the person required is available they will answer the call. Where the person required is not available, the call will be returned within one working day: two working days. (Noting that some officers work on a part-time basis and depending on the timing of the call it will be returned on their next scheduled working day).
- 6.2 Contact in writing
- (a) We aim to acknowledge both written and electronic (including social media) communication within three working days of receiving it and respond to the communication within 10 working days;
- (b)-____lf we cannot respond within the set timeframes we will make contact to explain the reason for the delay and when a full reply can be expected;
- (c) We will use language that is clear and concise.



Customer Service Charter



6.3 Service Requests

- (a) Where a service request is urgent and the matter places the safety of the community at a high risk, the matter will be dealt with immediately;
 - (b) ____Where the matter is urgent and there is little risk to the safety of the community, the matter will be responded to within 2448 hours;
- (c) ____Routine service requests will be dealt with according to the policies and procedures of the Council and guidelines as required by legislation.

6.4 Complaints

_If you are dissatisfied or have concerns about the services, decisions or actions of the Council we would like to hear about it:

- (a) We will acknowledge receipt of your telephone complaint within one working day and resolve or respond to your complaint within 10 working days;
- (b) _____If we are unable to resolve your complaint within 10 working days we will contact you to explain why and advise the timeframe in which we will be able to resolve it;
- (c) If you are not satisfied that your complaint has been adequately resolved you can request a review against the complaint resolution process. The complaint will be escalated to the General Manager who will then undertake an investigation of the issue and make a determination on the matter; and
- (d) ____We will ensure all of our correspondence includes the name and contact details of the Officer dealing with the matter.

The Local Government Act 1993 requires that the General Manager provide the Council with a report at least once a year detailing the number and the nature of the complaints received. Complaints received are reported in the Annual Report of the Council.

7.-__APPROVAL PROCESS

Review every two years

Section 339F(4) of the Local Government Act 1993 requires a Council to review its customer service charter within 12 months after a council election.

First Council Meeting Date:	November 2005
Final Council Meeting Date:	December 2005
Repealed Council Meeting Date:	
Updated Council Meeting Date:	25 th May 2016
Updated Council Meeting Date:	



17.2.5 REQUEST FOR FEE REVIEW – BROADMARSH & ELDERSLIE PROGRESS ASSOCIATION INC

Author: DEPUTY GENERAL MANAGER (ANDREW BENSON)

Date: 20 MARCH 2019

Enclosure(s):

- 1. Request Letter from B&E Progress Assn dated 8 March 2019
- 2. SMC Invoice for Building Services Fees \$960.00
- 3. SMC Policy Remission of Development & Environmental Services Fees for Charitable, Community & Sporting Bodies
- 4. Design Plans for a Rebound Wall at the Broadmarsh Community Hall

ISSUE

Council have received correspondence from the Broadmarsh & Elderslie Progress Association Inc. requesting that Council consider reviewing the application of Building Services Fees for the construction of a rebound wall at the Broadmarsh Community Hall. Given the request is seeking a modification to the Approved Fee Schedule, this matter requires a decision of Council.

DETAIL

Natalie Geard, President of the Broadmarsh & Elderslie Progress Association wrote to Council on the 8 March 2019 requesting that Council reconsider the charging of the Building Service fees in respect of the construction of a small rebound wall at the Broadmarsh Community Hall, Broadmarsh. A copy of the Design Plans are attached.

Natalie's letter is self-explanatory and in it, she does raise the matter of the Council Policy - *Remission of Development & Environmental Services Fees for Charitable, Community & Sporting Bodies.* That policy was developed many years ago to respond to cases of Community organisations undertaking works where Council could provide some fee relief for building projects.

A copy of the policy is attached and whilst Council are reflecting on that document, Natalie has asked that Council consider the significant contribution that the Broadmarsh & Elderslie Progress Association makes to its Community.

RECOMMENDATION

THAT Council receive and note the report.

For Discussion and Decision

DECISION		
Councillor	Vote FOR	Vote AGAINST
Mayor A O Green		
Deputy Mayor E Batt		
Clr A Bantick		
CIr A E Bisdee OAM		
Clr K Dudgeon		
Clr D F Fish		
Clr R McDougall		

ENCLOSURE Agenda Item 17.2.5



8 March 2019

The Mayor and Councillors Southern Midlands Council PO Box 21 OATLANDS TAS 7120

We write to you, inter alia to seek your view on recognising the significant role of the Broadmarsh Elderslie Progress Association in the Southern Midlands Community. We own and successfully operate our own Community Centre, the Broadmarsh Hall as well as creating/managing a wide range of Community activities in and around the Broadmarsh Hall.

As you would know, Council have no facilities in the Broadmarsh / Elderslie district and little in the way of Council funds are required to be spent on infrastructure in the district. However, it is certainly acknowledged that both Council and State Government have supported our Community organisation through their respective competitive grant programs. Those grant funds supported by our significant 'in kind' contributions, have been invested in our Community Hall to support the wide demographics consistent in our district, from toilet upgrades, kitchen upgrade as well as playground development.

The latter is the main reason for this letter; we received a grant from the State Government under the Community Infrastructure Grants to develop a playground, along with a rebound wall on the old tennis court. The rebound wall required a design from a Structural Engineer as well as construction drawings, given the wall is concrete block, 7.00m long by 3.00m high.

Regrettably, we did not understand that it would require Building Approval, by Council and therefore we did not scope Council fees in the grant submission. The Council fees are \$960.00 (copy of invoice attached). It is understood that Council have a policy covering 50% reduction of fees for Community Groups and this is highly commendable of Council in support of its Community. However, we would request Council consider the 'forgiving' of the total fee invoice, given this would be a gesture in acknowledgement of the services referred to earlier in this letter, provided in our district by our Association at no cost to Council.

We look forward to your consideration of this matter.

Yours sincerely

Doid

Natalie Geard President Broadmarsh/Elderslie Progress Association 0407 862 135

ABN: 84 358 087 399



B Whelan 1181 Elderslie Road BROADMARSH TAS 7030

Tax Invoice

Date of Issue: 26/02/2019

Invoice Number	. 16978
RegApp Reference	. BA 2019 / 00017
Development Description	. Rebound Wall
Property Address	. 1218 Elderslie Road, Broadmarsh
Property Number	5022495

Fee Name	Fee Amount	GST
Council Lodgement Fee Category 3 Notifiable Work	\$240.00	\$0.00
Category 3 Notifiable Works Councils Building Surveying Services max 108m2 for 10, 7b or 10b building works	\$720.00	\$65.45
Total (G 8T inclusive)	\$960.00	



Bilipay Code: 253401 Reference Number: 24764458

Payment Options

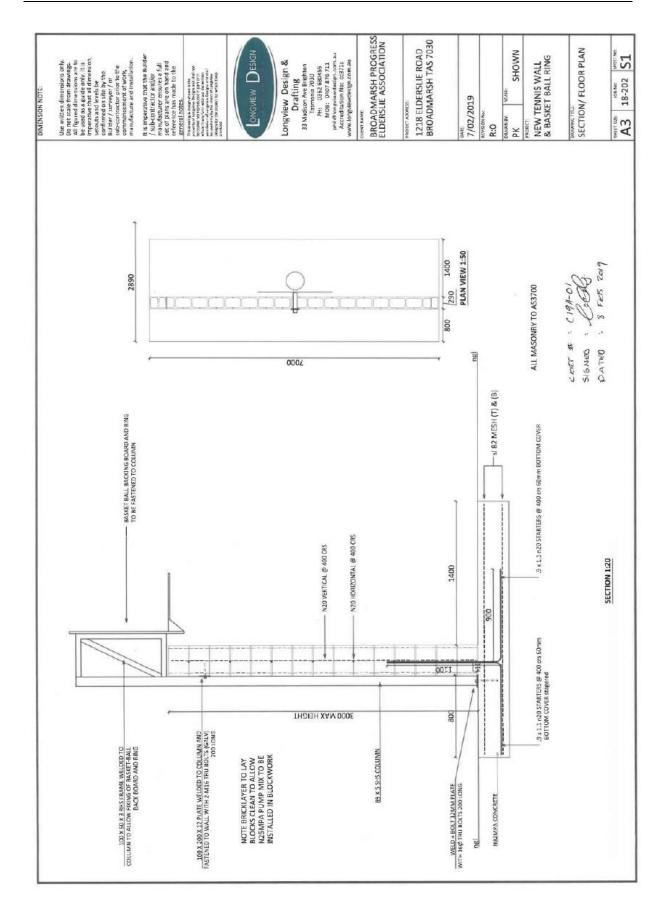
IN PERSON: Council Offices Mon-Fri 9.00am - 4.30pm

BY MAIL: to P O Box 21, Datiands, Tas, 7120 along with Cheque or Money Orders made Payable to Southern Midlands Council and macked, "Not Negotiable"

INTERNET & TELEPHONE PAYMENT8 can be made through <u>www.southernmidlands.tas.gov.au</u> or Phone 1300 886 451. Please have a valid credit card ready and use the BPAY Biller Code and Reference Number above.

BPAY TELEPHONE & INTERNET BANKING. Contact your participating financial institution to pay from your cheque, savings or credit card account and use the BPAY Biler Code and Reference Number above.

Address all correspondence to: The General Manager, PO Box 21 Oatlands Tasmania 7120 Head Office: 71 High Street, Oatlands Tas 7120 Phone (03) 6254 5000 Fax (03) 6254 5014 Kempton Office: 85 Main Street, Kempton Tas 7030 Phone (03) 6259 3011 Fax (03) 6259 1327 Emell: mali@southernmidlands.tas.cov.au ABN 68 653 459 589





Council Policy REMISSION OF DEVELOPMENT & ENVIRONMENTAL SERVICES FEES FOR CHARITABLE, COMMUNITY & SPORTING BODIES

Approved by: Approved date: Council 4th February 2004 (C/04/02/048/6598)

1. PURPOSE

1.1 This policy is aimed at establishing a framework for the remission of fees associated with development and building applications submitted by charitable, community & sporting bodies.

2. ELIGIBLE ORGANISATIONS

- 2.1 Incorporated and non-incorporated organisations or community bodies are eligible for a remission of a portion of the application fees associated with a development project, provided that:
 - The organisation exists for the purpose of providing a community benefit, facility or service on a non-profit basis;
 - (b) The project is directly related to achieving the purpose of the organisation;
 - (c) The development is to be readily accessible to a majority of the immediate community (recognising that it may involve a membership fee).
- Non-incorporated organisations are to provide evidence, to the satisfaction of Council, proving (a), above.

3. PROCEDURE

- 3.1 Organisations seeking a remission of a portion of their fees, are to submit a written request to Council, demonstrating eligibility under this policy.
- 3.2 Requests are to be determined on a case-by-case basis by Council, taking into consideration:
 - (a) The level of public good generated by the organisation generally,
 - (b) The level of community benefit anticipated to flow from the particular project.
- 3.3 All external costs incurred by Council will not be subject to a remission.
- 3.4 All other applicable fees may be remitted, to a maximum proportion of 50%.
- 3.5 All fees are to be paid in full upon lodgement of the necessary applications. Any fees waived by Council are to be remitted upon completion of the development.

17.2.6 'THE SOUTHERN MIDLANDS - A HISTORY' BOOK

Author: DEPUTY GENERAL MANAGER, MANAGER COMMUNITY & CORPORATE DEVELOPMENT (ANDREW BENSON)

Date: 21 March 2019

ISSUE

The Southern Midlands Council produced book by author Alison Alexander 'The Southern Midlands – A History' has been out of stock since not long after its release in 2012.

Requests have been received over the years for copies of the book. It is timely for Council to determine if they have an appetite to consider a print re-run.

Following the last report to Council in relation to this matter, a request was made for further pricing to be provided.

BACKGROUND

[EXTRACT from the Minutes of the Council Meeting Dated 12 December 2018]

ISSUE

The Southern Midlands Council produced book by author Alison Alexander 'The Southern Midlands – A History' has been out of stock since not long after its release in 2012.

Requests have been received over the years for copies of the book. It is timely for Council to consider if they have an appetite to consider a print rerun.

BACKGROUND

Council received a generous grant from the State Government, through the then Premier, Lara Giddings, to aid in the production of the History of the Southern Midlands. Council also contributed extensively to fund the research by Dr Alison Alexander over a number of years.

The author of this report project managed the grant, consultation, production, design and sales of the book, along with the then Mayor Clr Tony Bisdee OAM. Dr Alison Alexander spent many years in gathering the valuable research, spending time with families throughout the Southern Midlands. Julie Hawkins did a tremendous job of the design & layout of the book and the BPM Printing Group (Australian Company) produced a very attractive end product.

The end product was an amazing book which was launched by the then Governor, the late Peter Underwood, AO, Governor of Tasmania (2008 – 2014).

In determining the number of books to initially order, Andrew Benson sought information from Brighton Council, with the earlier production of their History Book. They had ordered 1,000 copies and at the time they had many, many copies left over from the purchase. Therefore based on that information an order was placed for 750 books. Print costs were \$35.00/book. The sale price was \$49.50 incl GST prior to the official launch of the book and then \$59.50 after the launch. This price was basically a

'break-even' price after taking all costs into account as well as the grant from the State Government. The Book Launch was in mid-2012 and by December 2012 all of the books had been sold/distributed.

DETAIL

Over the years we have received many enquiries about re-prints of the book to which we have said that a small print run would make the book unaffordable for the purchaser.

A recent enquiry has been received and the person did present an emotive case for them to be able to purchase a copy. That representation has prompted this report. Pricing has been sought from the original printers as detailed below and any costs to council would be recovered by the purchase price.

QUOTATION ONE – Same Quality as Original Book

Job Description: History Book 300 x 230mm-296pp + Ends + Jacket + Cover

4pp Cover: Case Wibalin over 2400 Board, Gold Foil OFC & Spine
2 x Ends printed 2 colours x 2 sides on 135gsm Offset
4pp Jacket printed 4 process colours x 1 side only on 170gsm Premium Silk
Gloss Cello x 1 side
296pp Text printed 4 common process colours throughout
on 150gsm Premium Silk with an allover machine varnish x 2 sides
Fold, Collate, Section Sew with Cased Cover, Square Back, H&T bands
Crease & Fit Dust Jacket
File supplied ready for output - Focus to supply proofs
Deliver to: 1 x Kempton TAS Address

Quantity	Price	GST	Total Amount
100	\$23,923.00	\$2,392.30	\$26,315.30
200	\$25,488.00	\$2,548.80	\$28,036.80

QUOTATION TWO – Modified Quality from the Original Book

Job Description: History Book 300 x 230mm-296pp + Cover

4pp Cover digitally colour printed one side only on 260gsm 1/S Board Gloss Cello x 1 side 296pp Tex digitally colour printed throughout on 150gsm Premium Silk

Fold, Collate, PUR bind and Trim to 300 x 230mm

File supplied ready for output - Focus to supply proofs

Deliver to: 1 x Kempton TAS Address

Quantity	Price	GST	Total Amount
100	\$7,525.00	\$752.50	\$8,277.50
200	\$14,695.00	\$1,469.50	\$16,164.50

For discussion and decision.

RECOMMENDATION

THAT the report be noted and the information be received.

DECISION

Moved by Deputy Mayor E Batt, seconded by Clr R McDougall

THAT the report be noted and that two additional printing quotes be obtained prior to making a determination.

CARRIED

DECISION		
Councillor	Vote FOR	Vote AGAINST
Mayor A O Green	\checkmark	
Deputy Mayor E Batt	\checkmark	
Clr A Bantick	\checkmark	
Clr K Dudgeon	\checkmark	
Clr D F Fish		
Clr R McDougall	\checkmark	

[END EXTRACT from the Minutes of the Council Meeting Dated 12 December 2018]

DETAIL

The following pricing has been sourced for a local high quality printing firm in Launceston providing three options

F&P Option 1

DESCRIPTION:	SIZE: INK:	300 x 230mm Cover: 4 Colour Process		
	INK.	Contents: 4 Colour Pro		ut
	PAGES:	296pp + Cover	Process miloughou	u
	STOCK:	Contents: 150gsm Silk		
		End Papers: 140gsm Offset. Dust Jacket: 170gsm Silk		
	FINISHING:	Fold, Sew, Case Bind in Wibalin over 2400um Boards		
		End Paper, Head and Tail Bands, Dust Jacket Folded and Fitted		
		Dust Jacket - Gloss Laminated Outside. Gold Foil on Cover & Spine		
	ARTWORK:	Print Ready Files Su	upplied. PROOF: Ir	nkjet
	DELIVERY:	To 1 Tasmanian Ad	dress	
Quantity :	100	0 200	300	
Printing(\$)	19,990.00	0 23,350.00	26,690.00	
GST(\$)	1,999.00	0 2,335.00	2,669.00	
TOTAL(\$)	21,989.00	0 25,685.00	29,359.00	
Unit Price(\$)	199.90	0 116.75	88.97	

F&P Option 2

DESCRIPTION:	SIZE:	300 x 230mm	
	INK:	Cover: 4 Colour P	rocess
		Contents: 4 Colou	r Process Throughout
	PAGES:	296pp + Cover	
	STOCK:	Cover:	250gsm Silk
		Contents: 150gsm	n Silk
	FINISHING:	Fold, Sew & Draw	
		Cover Gloss Lami	
	ARTWORK:	Print Ready Files	Supplied
	PROOF:	Inkjets	
	DELIVERY:	To 1 Tasmanian A	Adress
Quantity :	10	0 20	0 300
Printing(\$)	17,890.0	0 19,850.0	0 21,750.00
GST(\$)	1,789.0	0 1,985.0	0 2,175.00
TOTAL(\$)	19,679.0	0 21,835.0	0 23,925.00
Unit Price(\$)	178.9	0 99.2	5 72.50

F&P Option 3

DESCRIPTION:	SIZE:	300 x 230mm	
	INK:	Cover: 4 Colour P	rocess
		Contents: 4 Colou	r Process Throughout
	PAGES:	296pp + Cover	
	STOCK:	Cover:	250gsm Silk
		Contents: 150gsm	
	FINISHING:	Fold & Perfect Bin	-
		Cover Gloss Lami	
	ARTWORK:	Print Ready Files	Supplied
	PROOF:	Inkjets	
	DELIVERY:	To 1 Tasmanian A	ddress
Quantity :	10	00 200) 300
Printing(\$)	17,450.0	19,090.00	20,750.00
GST(\$)	1,745.0	00 1,909.00	2,075.00
TOTAL(\$)	19,195.0	20,999.00	22,825.00
Unit Price(\$)	174.	50 95.45	69.17

		SUMMARY		
	Quantity	100	200	300
BPA Quotation 1	Printing	\$23,923.00	\$25,488.00	\$29,133.82
	GST	\$ 2,392.30	\$ 2,548.80	
	Total	\$26,315.30	\$28,036.80	
	Unit Price	\$ 239.23	\$ 127.44	\$ 97.11
BPA Quotation 2	Printing	\$ 7,525.00	\$14,695.00	\$16,796.98
	GST	\$ 752.50	\$ 1,469.50	
	Total	\$ 8,277.50	\$16,164.50	
	Unit Price	\$ 75.25	\$ 73.48	\$ 55.99
F&P Option 1	Printing	\$19,990.00	\$23,350.00	\$26,690.00
	GST	\$ 1,999.00	\$ 2,335.00	\$ 2,669.00
	Total	\$21,989.00	\$25,685.00	\$29,359.00
	Unit Price	\$ 199.90	\$ 116.75	\$ 88.97
F&P Option 2	Printing	\$17,890.00	\$19,850.00	\$21,750.00
	GST	\$ 1,789.00	\$ 1,985.00	\$ 2,175.00
	Total	\$19,679.00	\$21,835.00	\$23,925.00
	Unit Price	\$ 178.90	\$ 99.25	\$ 72.50
F&P Option 3	Printing	\$17,450.00	\$19,090.00	\$20,750.00
	GST	\$ 1,745.00	\$ 1,909.00	\$ 2,075.00
	Total	\$19,195.00	\$20,999.00	\$22,825.00
	Unit Price	\$ 174.50	\$ 95.45	\$ 69.17
Note:				

Figures in red have been interpolated from the average difference in the last three quantity rates

CONCLUSION

Given that this History Book will be a saleable item and be sold on a full cost recovery, Council with maybe a small margin will, to some extent be able to offset the delayed cost recovery for the whole consignment if Council chose to purchase the 300 books. Would Council have an appetite for say \$10,000, decreased each year being tied up as inventory over a period of say ten years?

As an alternative would Council be keen to invest in the next book as a follow-up to the original 'Southern Midlands – A History'?

RECOMMENDATION

For Discussion and Decision

DECISION		
Councillor	Vote FOR	Vote AGAINST
Mayor A O Green		
Deputy Mayor E Batt		
Clr A Bantick		
CIr A E Bisdee OAM		
Clr K Dudgeon		
Clr D F Fish		
CIr R McDougall		

17.2.7 TABLING OF DOCUMENTS

Nil.

17.3 Finances

Strategic Plan Reference(s) 6.3.1, 6.3.2 & 6.3.3

Community's finances will be managed responsibly to enhance the wellbeing of residents / Council will maintain community wealth to ensure that the wealth enjoyed by today's generation may also be enjoyed by tomorrow's generation / Council's financial position will be robust enough to recover from unanticipated events, and absorb the volatility inherent in revenues and expenses.

17.3.1 MONTHLY FINANCIAL STATEMENT (PERIOD ENDING 28 FEBRUARY 2019)

Author: FINANCE OFFICER (COURTNEY PENNICOTT)

Date: 20 MARCH 2019

ISSUE

Provide the Financial Report for the period ending 28th February 2019.

BACKGROUND

The format of the Operating Expenditure Report has been amended to include a Year To Date (YTD) Budget Column, with variations (and percentage) based on YTD Budgets – as opposed to total annual Budget.

Note: Depreciation is calculated on an annual basis at the end of the financial year and therefore the budget for depreciation is included in the June period.

DETAIL

The enclosed Report incorporates the following: -

- Statement of Comprehensive Income 1 July 2018 to 28 February 2019
- Operating Expenditure Budget Report as at 28 February 2019
- Capital Expenditure Estimates as at 28 February 2019 (to be circulated as report cannot be generated due to system outage)
- Cash Flow Statement 1 July 2018 to 28 February 2019
- Rates & Charges as at 13 March 2019

OPERATING EXPENDITURE ESTIMATES (OPERATING BUDGET)

Overall, operating expenditure to end of February 2019 was \$4,766,142, which represents 95.54% of YTD Budget.

Whilst there are some variations within the individual Program Budgets (refer following comments), YTD expenditure is consistent with Budget.

Strategic Theme - Infrastructure

Sub-Program – Bridges – expenditure to date (\$50,283 – 192.16% of YTD Budget) relates to engineering assessments required for NHVR (Special Purpose Vehicles network assessment) which is a one-off exercise at a cost of \$20,802. This assessment

also relates to the Road Program and the amount expended can be offset against the Road Program Budget.

Sub-Program – Walkways – expenditure to date (\$158,116 – 106.65% of YTD Budget). Costs relate to annual township mowing, spraying and litter collection. Budget to be monitored for remainder of financial year.

Sub-Program – Public Toilets – expenditure to date (\$48,768 – 109.72%). Additional unforeseen costs associated with internal sewerage blockages at Colebrook History Room Toilets.

Sub-Program – Signage – expenditure to date (\$5,501 – 108.93%). Additional costs are associated with the tidy town signage, and traffic management signs relating to tree maintenance.

Strategic Theme – Growth

Nil.

Strategic Theme – Landscapes

Sub-Program – Heritage – expenditure to date (\$229,071 – 113.67%). Expenditure relates to general running expenses, maintenance, insurance costs on Heritage Buildings.

Sub-Program – Natural – expenditure to date (\$141,684 – 116.94%). Expenditure relates to works at the Chauncy Vale Reserve (i.e. safety upgrades) and land care facilitator costs. Costs will be monitored to reduce expenditure in the remainder of the financial year.

Strategic Theme – Lifestyle

Nil.

Strategic Theme – Community

Sub-Program – Capacity – expenditure to date (\$51,683 – 252.73%). Expenditure includes Council's contribution of \$5K to the Green Ponds Progress Association (being its contribution towards the purchase of a community bus) and costs associated with the Heritage Festival and the Kempton Memorial Avenue event.

Strategic Theme – Organisation

Nil.

RECOMMENDATION

THAT the Financial Report be received and the information noted.

Southern Midlands Council

Agenda – 27 March 2019

PUBLIC COPY

DECISION		
Councillor	Vote FOR	Vote AGAINST
Mayor A O Green		
Deputy Mayor E Batt		
CIr A Bantick		
CIr A E Bisdee OAM		
Clr K Dudgeon		
Clr D F Fish		
Clr R McDougall		

			FOR THE P	ERIOD	
			1st JULY 2018 to 28th		2019
		Annual	Year to Date	%	Comments
		Budget	as at 28th FEBRUARY		
Income					
General rates	\$	5,390,741 \$	5,355,813	99.4%	Budget includes Interest & Penalties to be imposed to end of June 2019
User Fees (refer Note 1)	\$	730,602 \$	642,953	88.0%	
Interest	\$	177,000 \$	134,376	75.9%	
Government Subsidies	\$	24,000 \$	11,751	49.0%	Heavy Vehicle Licence Fees & Road Rescue MAIB reimbursements
Contract Income	\$	0\$	0	0.0%	
Other (refer Note 2)	\$	162,000 \$	84,334	52.1%	
Sub-Total	\$	6,484,343 \$	6,229,227	96.1%	
Grants - Operating	\$	3,356,130 \$	1,282,091	38.2%	\$1,277,327 FAGS; \$4,764 ANZAC
Total Income	\$	9,840,473 \$	7,511,319	76.3%	
Expenses					
Employee benefits	\$	(3,914,764) \$	(2,273,180)	58.1%	Less Roads - Resheeting Capitalised
Materials and contracts	\$	(3,042,876) \$	(2,275,277)	74.8%	Less Roads - Resheeting Capitalised, Includes Land Tax
Depreciation and amortisation	\$	(2,855,500) \$	(1,903,762)	66.7%	Percentage Calculation (based on year-to-date)
Finance costs	\$	(30,723) \$	(20,094)	65.4%	
Contributions	\$	(221,180) \$	(110,590)	50.0%	Fire Service Levies
Other	\$	(141,075) \$	(87,000)	61.7%	Incls Rate Discounts
Total expenses	\$	(10,206,118) \$	(6,669,904)	65.4%	
Surplus (deficit) from operations	\$	(365,645) \$	841,415	-230.1%	
Grants - Capital (refer Note 3)	\$	1,669,375 \$	128,005	7.7%	
Sale Proceeds (Plant & Machinery)	Ś	353,000 \$		0.0%	
Net gain / (loss on disposal of non-current assets)		0\$		0.0%	
Surplus / (Deficit)	\$	1,656,730 \$	1,032,967	62.3%	
salking (seller)	¥	1,000,100 y	1,052,507	02.370	1

Southern Midlands Council Agenda – 27 March 2019

NOTES		 		
1. Income - User Fees (Budget \$730,602) includes:				
- All other Programs	\$ 399,869	\$ 360,000	90.0%	Actual Income Received (i.e. excluding Debtors)
- Private Works	\$ 170,733	203,820	119.4%	
- Callington Mill	\$ 160,000	\$ 79,133	49.5%	
	\$ 730,602	642,953		
2. Income - Other (Budget \$162,000) includes:				
- Tas Water Distributions	\$ 152,000	\$ 76,000	50.00%	
- HBS Dividend	\$ 10,000	\$ -	0.0%	
- Other	\$ -	\$ 8,334	0.0%	
	\$ 162,000	\$ 84,334	52.1%	
3. Grant - Capital (Budget \$1,669,375) includes:				
- Swimming Pool	\$ 1,250,000	\$ -	0.0%	
- Kempton Comm Health Centre	\$ 75,000	\$ -	0.0%	Received 30/6/18
- Roads To Recovery Grant	\$ 344,375	\$ 4,146	1.2%	
- Commissariat NSRF Grant	\$ -	\$ 123,859	0.0%	
	\$ 1,669,375	\$ 128,005	7.7%	
4. Grant - Operating (Budget \$1,669,375) includes:				
Operating Grants				
FAGS	\$ 3,356,130	\$ 1,277,327	38.1%	
ANZAC Memorial Grant	\$ -	\$ 4,764		
	\$ 3,356,130	\$ 1,282,091		

Southern Midlands Council Agenda – 27 March 2019

	INFLOWS	INFLOWS	INFLOWS	INFLOWS	INFLOWS	INFLOWS	INFLOWS	INFLOWS	INFLOWS
	(OUTFLOWS)	(OUTFLOWS)	(OUTFLOWS)	(OUTFLOWS)	(OUTFLOWS)	(OUTFLOWS)	(OUTFLOWS)	(OUTFLOWS)	(OUTFLOWS)
	(July 2018)	(August 2018)	(September 2018)	(October 2018)	(November 2018)	· · · · · · · · · · · · · · · · · · ·	(January 2019)	(February 2019)	(Year to Date)
Cash flows from operating activities	(,,	((()	,	(,	()	((,
Payments									
Employee costs	- 285,779.85	- 295,693.96	- 410,844.19	- 269,413.22	- 283,683.04	- 290,906.17	- 194,373.00	- 277,637.38	- 2,308,330.81
Materials and contracts	- 482,830.14	- 220,305.02	- 185,394.11	- 460,711.50	- 272,557.44	- 234,037.43	- 150,807.88	- 248,831.51	- 2,255,475.03
Interest	- 4,426.65	-	-	-	- 3,530.34	- 7,847.96	- 4,288.97	-	- 20,093.92
Other	- 25,671.40	- 41,219.25	- 71,621.86	- 92,680.45	- 29,909.04	- 35,452.97	- 127,530.20	- 25,699.36	- 449,784.53
	- 798,708.04	- 557,218.23	- 667,860.16	- 822,805.17	- 589,679.86	- 568,244.53	- 477,000.05	- 552,168.25	- 5,033,684.29
Receipts									
Rates	114,381.50	1,201,186.32	1,358,690.78	235,199.99	452,880.36	285,301.89	440,823.51	308,115.18	4,396,579.53
User charges	979,934.15	78,692.91	66,852.70	97,915.47	71,652.87	61,926.41	- 57,440.99	64,210.98	1,363,744.50
Interest received	15,678.88	19,293.05	16,295.02	18,406.88	18,528.99	14,239.46	21,354.28	10,579.55	134,376.11
Subsidies		11,751.00	-	-	-	-	-	-	11,751.00
Other revenue grants	-	425,775.75	-	-	429,921.75	-	-	425,834.84	1,281,532.34
GST Refunds from ATO									
Other	7,715.98	65,480.21	45,845.86	6,626.13	129,033.57	- 40,643.48	- 70,504.78	81,407.37	224,960.86
	1,117,710.51	1,802,179.24	1,487,684.36	358,148.47	1,102,017.54	320,824.28	334,232.02	890,147.92	7,412,944.34
Net cash from operating activities	319,002.47	1,244,961.01	819,824.20	- 464,656.70	512,337.68	- 247,420.25	- 142,768.03	337,979.67	2,379,260.05
Cash flows from investing activities									
Payments for property, plant & equipment	- 140,397.25	- 369,085.11	- 311,770.44	- 132,413.29	- 180,280.39	- 590,148.80	- 159,515.48	- 95,630.81	- 1,979,241.57
Proceeds from sale of								-	
property, plant & equipment				909.09	40,909.09	92.89	21.636.36	-	63,547,43
Proceeds from Capital grants	-	-	-	4,764.00	-	-	123,800.00	-	128,564.00
Proceeds from Investments	-	-	-	-	-	-	-	-	
Payment for Investments	-	-	-	-	-	-	-	-	
Net cash used in investing activities	- 140,397.25	- 369,085.11	- 311,770.44	- 126,740.20	- 139,371.30	- 590,055.91	- 14,079.12	- 95,630.81	- 1,787,130.14
Cash flows from financing activities									
Repayment of borrowings	- 6,781.93	-	-	-	- 14,013.38	- 17,144.62	- 6,919.61	-	- 44,859.54
Proceeds from borrowings									
Net cash from (used in)									
financing activities	- 6,781.93	-	-	-	- 14,013.38	- 17,144.62	- 6,919.61	-	- 44,859.54
Net increase/(decrease) in cash held	171,823.29	875,875.90					•		547,270.37
Cash at beginning of reporting year	11,567,278.62	11,739,101.91	12,614,977.81	13,123,031.57	12,531,634.67	12,890,587.67	12,035,966.89	11,872,200.13	11,567,278.62
Cash at end of reporting	11,739,101.91	12,614,977.81	13,123,031.57	12,531,634.67	12,890,587.67	12,035,966.89	11,872,200.13	12,114,548.99	12,114,548.99

SOUTHERN MIDLANDS COUNCIL : OPERATING EXPENDITURE 2018/19

SUMMARY SHEET

PROGRAM	YTD ACTUAL (as at 28 Feb 19)	YTD BUDGET (as at 28 Feb 19)	YTD VARIANCE	YTD VARIANCE %	FULL YEAR BUDGET - REVISED INC. GRANTS & OTHER
INFRASTRUCTURE					
Roads	777,940	917,383	139,443	84.80%	3,176,074
Bridges	50,283	26,168	- 24,115	192.16%	372,719
Walkways	158,116	148,262	- 9,854	106.65%	194,893
Lighting	48,066	57,680	9,614	83.33%	86,520
Irrigation		10	-	-	
Drainage	7,021	18,695	11,674	37.56%	80,042
Waste	550,118	536,787	- 13,331	102.48%	825,181
Public Toilets	48,768	44,448	- 4,320	109.72%	64,173
Communications	-			-	-
Signage	5,501	5,050	- 451	108.93%	7,575
INFRASTRUCTURE TOTAL:	1,645,813	1,754,473	108,660	93.81%	4,807,177
GROWTH					
Residential					_
Residential Business	276,155	282,628	6,473	97.71%	1,173,941
Tourism	31,834	33,967	2,133	93.72%	43,950
Agriculture	51,054	55,501	2,100		45,550
ADALINI TATAL	007.000			07.000	4.047.004
GROWTH TOTAL:	307,990	316,595	8,605	97.28%	1,217,891
LANDSCAPES					
Heritage	229,071	201,531	- 27,540	113.67%	298,546
Natural	141,684	121,157	- 20,527	116.94%	173,266
Cultural	1,406	6,400	4,994	21.97%	9,600
Regulatory	453,300	528,055	74,755	85.84%	792,083
Climate Change		6,698	6,698	-	10,047
LANDSCAPES TOTAL:	825,462	863,841	38,379	95.56%	1,283,542
LIFESTYLE					
Youth	178.054	173,084	- 4,970	102.87%	257,126
Aged	383	1,667	1,284	23.00%	2,500
Childcare	5,130	6,667	1,537	76.95%	7,500
Volunteers	25,283	36.667	11,384	68.95%	40,000
Access	20,200	30,007	1,001	00.0070	40,000
Public Health	3,028	6.729	3,701	45.00%	10.093
Recreation	252,863	326,703	73,840	77.40%	473,710
Animals	61,550	70,368	8,818	87.47%	105.552
Education	1,630	-	- 1,630	-	-
LIFESTYLE TOTAL:	527,921	621,885	93,964	84.89%	896,481
apation and the second					
COMMUNITY					
Retention			(4)	-	-
Capacity	51,683	20,450	- 31,233	252.73%	27,925
Safety	25,432	35,767	10,335	71.11%	56,650
Consultation	10,552	15,867	5,315	66.51%	23,425
COMMUNITY TOTAL:	87,668	72,084	- 15,584	121.62%	108,000
ORGANISATION					
Improvement	63,263	69,989	6,726	90.39%	104,984
Sustainability	1,146,548	1,120,887	- 25,661	102.29%	2,256,362
Finances	161,478	168,923	7,445	95.59%	296,680
	101,410				
ORGANISATION TOTAL:	1,371,288	1,359,799	- 11,489	100.84%	2,658,026
	4,766,142	4,988,677	222,535	95.54%	10,971,117

	RN MIDLANDS							
SUMMARY OF RATES AND CHARGES LEVIED, REMITTED AND COLLECTED								
This Financial Year Last Financial Year								
	13th Ma	rch	2019	13th Ma	arcł	n 2018		
Arrears brought forward as at July 1		\$	419,894.17		\$	379,430.89		
ADD current rates and charges levied		\$	5,297,178.42		\$	5,113,865.33		
ADD current interest and penalty		\$	62,345.53		\$	63,172.34		
TOTAL rates and charges demanded	100.00%	\$	5,779,418.12	100.00%	\$	5,556,468.56		
LESS rates and charges collected	72.37%	\$	4,182,395.14	71.89%	\$	3,994,433.38		
LESS pensioner remissions	3.94%		227,524.96	4.11%	· ·	228,444.16		
LESS other remissions and refunds	0.34%		19,770.59	0.15%	-	8,154.13		
LESS discounts	0.49%	\$	28,524.85	0.47%	\$	26,244.14		
TOTAL rates and charges collected and remitted	77.14%	\$	4,458,215.54	76.62%	\$	4,257,275.81		
UNPAID RATES AND CHARGES	22.86%	\$	1,321,202.58	23.38%	\$	1,299,192.75		

18. MUNICIPAL SEAL

18.1 FORMAL SIGNING/SEALING OF THE DEED OF AGREEMENT – TWIN ARENAS PROJECT – MANGALORE RECREATION GROUND

Author: DEPUTY GENERAL MANAGER (ANDREW BENSON)

Date: 20 MARCH 2019

Attachment(s):

Grant Deed of Agreement Grant Application Supplier Letter from VEC Aboriginal Heritage Assessment Report

Enclosure:

Site Plan

ISSUE

Council are required to enter into a formal Grant Deed in respect of Grant funds received from the State Government.

DETAIL

The following is specific to the project;

GRANT BODY

State Government Department of Premier & Cabinet – Communities Sport & Recreation

Program

2018 / 2019 Sport and Recreation Major Grants Program

APPROVED PURPOSE

To assist in the construction of twin equestrian arenas at the Mangalore Recreation Ground.

Grant Amount

The amount of the grant is thirty six thousand seven hundred and eighty four dollars (\$36,784.00) (excluding GST). paid up front to Council.

SMC PROJECT MANAGER

Andrew Benson, Deputy General Manager

Southern Midlands Council is the land owner of the Mangalore Recreation Ground at 22 Blackbrush Road Mangalore. The ground is used by the Brighton & Southern Midlands Pony Club and the Brighton Equestrian Club, as well as the TasShep Dog Club. All of those Clubs are members of the Mangalore Recreation Ground Management Committee, therefore Council took the lead in submitting this grant application. This takes away from the Clubs the responsibility of Project Management, and financial accountability, placing that responsibility with Council to fulfil those

obligations and leaves the Clubs to do what they do well in the sport & recreation space.

The existing site at the Mangalore Recreation Ground contains one 60m x 20m horse arena (built in 2009) and the rest of the site is a grassed area. The grassed area is comprised of reactive clay material and opens up cracks in the surface during the summer months, some up to approximately 80mm wide and therefore too dangerous for horse events, with the Event Day Risk Management checklist determining that the grounds are unable to be used. There is also an area that becomes saturated during the winter months at the SE corner of the site.

Council developed a ten year development plan for the Mangalore Recreation ground back in 2009 and by enlarge that Plan has been achieved. This twin arenas project is the start on the next phase of the site development.

The Mangalore Recreation Ground Management Committee has been in the process of researching / planning a response to the dilemma of the ground condition for some time. An agricultural assessment was undertaken of the soil conditions to address the issue of the ground cracking, thinking that ploughing, bringing in new topsoil then installing a bore pump / irrigation could be undertaken to get the ground condition consistent and acceptable. This took some time to get the results and finally the experts advised that such actions would not be able to remedy the issue of poor ground condition.

Preliminary plans for a new arena were in their infancy and they were refined by Greg Blackwell (in kind) to create the twin arenas project when discussions were held with the civil construction firm, VEC who are upgrading the Midland Highway at Mangalore. VEC Project Manager Tom de Meillon mentioned that they had some suitable base course material that they could divert to the Recreation Ground from the old Midland Highway road pavement. He said that they would be willing to provide that material plus some plant & equipment to undertake the construction works of the twin arenas as a contribution to the project (refer to attached letter from VEC).

The construction of the proposed twin arenas with a base course of compacted min. 300mm depth base course along with a 75mm gravel course then a 75mm washed coarse river sand surface course would provide another all year riding surface that would add a 200% increase to the existing arena. Subsoil drainage would also be installed to ensure that the new twin arenas and the adjoining areas are well drained.

The opportunity from VEC to provide the material for the base of the twin arenas was an opportunity too good to miss however, the twin arenas construction sequence needed to take advantage of that opportunity to fit into VEC's Midland Highway construction program, otherwise the opportunity would be lost. Therefore the works needed to start as soon as the grant application was lodged.

The contribution by VEC certainly represents tremendous value for money at \$6.10/m³ (in kind), as to purchase the same material alone from a quarry would be \$22.00/m³. If Council had to purchase all of the material from the quarry it would be \$33,000, plus additional cartage of say \$10.00/m³ (which would equate to a further \$15,000).

In effect the VEC materials contribution could be valued at \$48,000, rather than the \$9,150 as shown in their in-kind value statement. Without this type of contribution by VEC, plus the potential of the remaining 50% Grant funding through the State Government contribution, the project would never have gotten off the ground. This project will succeed because the timing is right and Council will have seized the day. Imagine how many lamingtons the Clubs would have to have sold to make up \$48,000!

Unfortunately, when the twin arenas construction stage started some aboriginal heritage was discovered on the site, which required a stop to the works. This required an archaeological dig with fifteen test pits and an Aboriginal Heritage Assessment Report being prepared by an Aboriginal Heritage Tasmania (AHT) Consulting Archaeologist. That report has been prepared and reviewed by AHT. A Permit Application has been submitted to the Aboriginal Heritage Council for consideration of the issuing of a Permit to cover over the 'findings' and resume the construction. That meeting of the Council will be on the 29th March 2019. The VEC material has been stockpiled on site during the archaeological assessment period.

CONCLUSION

The process for Grant funds being received is the signing and sealing of the relevant Grant Deeds. The Deed of Agreement was required to be signed and returned to the Department of Premier & Cabinet as a matter of urgency to enable the funds to be transferred out of State Government coffers.

Human Resources & Financial Implications - As detailed within grant application.

Community Consultation & Public Relations Implications - Consultation has been undertaken with the Mangalore Recreation Ground Management Committee and their respective Club Members in respect of this project.

Website Implications - Brief project outline to be prepared for the SMC website.

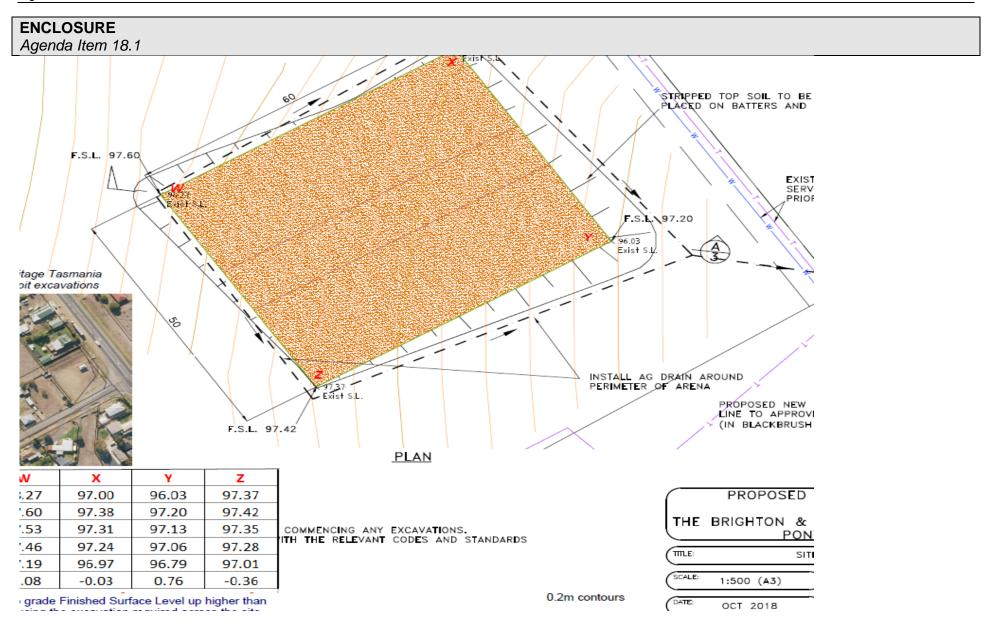
Policy Implications – N/A.

RECOMMENDATION

THAT Council

- 4. Receive and note the Report; and
- 5. Sign and Seal the Grant Deed of Agreement between the State Government and the Southern Midlands Council for the Twin Arenas Project at the Mangalore Recreation Ground for the sum of \$36,784.00.

DECISION		
Councillor	Vote FOR	Vote AGAINST
Mayor A O Green		
Deputy Mayor E Batt		
CIr A Bantick		
CIr A E Bisdee OAM		
CIr K Dudgeon		
Clr D F Fish		
CIr R McDougall		



19. CONSIDERATION OF SUPPLEMENTARY ITEMS TO THE AGENDA

Council to address urgent business items previously accepted onto the agenda.

RECOMMENDATION

THAT in accordance with Regulation 15 of the Local Government (Meeting Procedures) Regulations 2015, the following items are to be dealt with in Closed Session.

Matter	Local Government (Meeting Procedures) Regulations 2015 Reference
Closed Council Minutes - Confirmation	15(2)
Applications for Leave of Absence	15(2)(h) Applications by councillors for a leave of absence
Property Matter – Tunnack	15(2)(g)
Property Matter - Oatlands	15(2)(c)

DECISION		
Councillor	Vote FOR	Vote AGAINST
Mayor A O Green		
Deputy Mayor E Batt		
CIr A Bantick		
CIr A E Bisdee OAM		
CIr K Dudgeon		
Clr D F Fish		
CIr R McDougall		

RECOMMENDATION

THAT in accordance with Regulation 15(2) of the *Local Government (Meeting Procedures) Regulations 2015*, Council move into Closed Session and the meeting be closed to members of the public.

DECISION (MUST BE BY ABSOLUTE MAJORITY)						
Councillor	Vote FOR	Vote AGAINST				
Mayor A O Green						
Deputy Mayor E Batt						
Clr A Bantick						
CIr A E Bisdee OAM						
Clr K Dudgeon						
Clr D F Fish						
Clr R McDougall						

CLOSED COUNCIL AGENDA

20. BUSINESS IN "CLOSED SESSION"

Regulation 15 of the Local Government (Meeting Procedures) Regulations 2015 provides that Council may consider certain sensitive matters in Closed Meeting.

The following matters have been listed in the Closed Meeting section of the Council Agenda in accordance with Regulation 15 of the Local Government (Meeting Procedures) Regulations 2015.

20.1 CLOSED COUNCIL MINUTES - CONFIRMATION

Item considered in Closed Session in accordance with Regulation 15 (2) of the Local Government (Meeting Procedures) Regulations 2015.

20.2 APPLICATIONS FOR LEAVE OF ABSENCE

Item considered in Closed Session in accordance with Regulation 15 (2)(h) of the Local Government (Meeting Procedures) Regulations 2015.

20.3 PROPERTY MATTER - TUNNACK

Item considered in Closed Session in accordance with Regulation 15 (2)(g) of the Local Government (Meeting Procedures) Regulations 2015.

20.4 PROPERTY MATTER - OATLANDS

Item considered in Closed Session in accordance with Regulation 15 (2)(c) of the Local Government (Meeting Procedures) Regulations 2015.

RECOMMENDATION

THAT Council move out of "Closed Session".

DECISION							
Councillor	Vote FOR	Vote AGAINST					
Mayor A O Green							
Deputy Mayor E Batt							
CIr A Bantick							
CIr A E Bisdee OAM							
Clr K Dudgeon							
Clr D F Fish							
CIr R McDougall							

OPEN COUNCIL AGENDA

21. CLOSURE