

AGENDA ORDINARY COUNCIL MEETING

Wednesday, 26th October 2022 10.00 a.m.

Oatlands Municipal Offices 71 High Street, Oatlands

INDEX

1.	PRAYERS	6
1.	ACKNOWLEDGEMENT OF COUNTRY	6
3.	ATTENDANCE	6
4.	APOLOGIES	6
5.	MINUTES	6
5.1 5.2	ORDINARY COUNCIL MEETING	6
5.2 5.3 5.3	2.2 Special Committees of Council - Endorsement of Recommendations	7 993)7 7
6.	NOTIFICATION OF COUNCIL WORKSHOPS	8
7.	COUNCILLORS - QUESTION TIME	9
7.1 7.2	QUESTIONS (ON NOTICE)QUESTIONS WITHOUT NOTICE	9 10
8.	DECLARATIONS OF PECUNIARY INTEREST	11
9.	CONSIDERATION OF SUPPLEMENTARY ITEMS TO THE AGENDA	12
10.	PUBLIC QUESTION TIME (SCHEDULED FOR 10.30 A.M.)	13
10.1	PERMISSION TO ADDRESS COUNCIL	13
11. GOV	MOTIONS OF WHICH NOTICE HAS BEEN GIVEN UNDER REGULATION 16 (5) (ERNMENT (MEETING PROCEDURES) REGULATIONS 2015	
12. AND	COUNCIL ACTING AS A PLANNING AUTHORITY PURSUANT TO THE LAND US APPROVALS ACT 1993 AND COUNCIL'S STATUTORY LAND USE PLANNING SC	
12.1	DEVELOPMENT APPLICATIONS	15
12.2	SUBDIVISIONS	
12.3	MUNICIPAL SEAL (PLANNING AUTHORITY)	16
12.3.		
	PLANS & RELATED DOCUMENTS	
12.4	PLANNING (OTHER)	
	P.4.1 Proposed Amendments to the Southern Midlands Local Provision Schedule (LIP.4.2 Petition to Amend Sealed Plan Number 183609 – Remove Burdening Easeme	,
Cr	reek Road, Broadmarsh (Peter Worrall obo E & P Geard)	32
13.	OPERATIONAL MATTERS ARISING (STRATEGIC THEME – INFRASTRUCTURE	E)34
13.1	Roads	
	3.1.1 Department of State Growth (State Roads Division) – Mood Food, Midland	
	empton (Safety Audit)	
13.2 13.3	BRIDGES	
13.4	LIGHTING	
13.5	BUILDINGS	
13.6	SEWERS / WATER	
13.7	DRAINAGE	
13.8	WASTE	
13.9	INFORMATION, COMMUNICATION TECHNOLOGY	
13.10		
13	3.10.1 Manager – Infrastructure & Works Report	
14.	OPERATIONAL MATTERS ARISING (STRATEGIC THEME – GROWTH)	
14.1	RESIDENTIAL	
14.2	Tourism	
14.3	Business	47

14.4	INDUSTRY	47
15.	OPERATIONAL MATTERS ARISING (STRATEGIC THEME -LANDSCAPES)	48
15.1	HERITAGE	48
15.1	.1 Heritage Project Program Report	48
15.2	Natural	
15.2	.1 NRM Unit – General Report	51
15.3	CULTURAL	
15.4	REGULATORY (DEVELOPMENT)	
15.5	REGULATORY (PUBLIC HEALTH)	
15.6	REGULATORY (ANIMALS)	
15.6	0 1	
15.7	ENVIRONMENTAL SUSTAINABILITY	58
16.	OPERATIONAL MATTERS ARISING (STRATEGIC THEME – COMMUNITY)	59
16.1	COMMUNITY HEALTH AND WELLBEING	59
16.2	RECREATION	59
16.3	ACCESS	
16.4	VOLUNTEERS	
16.5	FAMILIES	
16.6	EDUCATION	
16.7	CAPACITY & SUSTAINABILITY	
16.8	SAFETY	
16.9	CONSULTATION & COMMUNICATION	60
17.	OPERATIONAL MATTERS ARISING (STRATEGIC THEME – ORGANISATION)	61
17.1	IMPROVEMENT	61
17.2	SUSTAINABILITY	61
17.2	.1 Tabling of Documents	61
17.2	.2 Elected Member Statements	61
17.2	.3 Local Government Shared Services – Quarterly Update – Information Only	62
17.2	.4 SMC External Grant Projects – Quarterly Update	64
17.3	FINANCES	72
17.3	.1 Monthly Financial Statement	72
17.3	.2 Monthly Oatlands Aquatic Centre Capital Expenditure Report	87
18.	MUNICIPAL SEAL	92
18.1	MUNICIPAL SEAL - FORMAL SIGNING/SEALING OF THE DEED OF VARIATION FOR THE OATL	
	GRANT FUNDS FROM THE STATE GOVERNMENT	
19.	CONSIDERATION OF SUPPLEMENTARY ITEMS TO THE AGENDA	-
20.	BUSINESS IN "CLOSED SESSION"	
20.1	CLOSED COUNCIL MINUTES - CONFIRMATION	
20.2	APPLICATIONS FOR LEAVE OF ABSENCE	
20.3	AUDIT PANEL MINUTES	
20.3	,	
20.3		
20.4	TENDER – ANNUAL ROAD STABILISATION PROGRAM	
20.5		
21.	CLOSURE	97



Dear Sir/Madam

NOTICE OF MEETING

Notice is hereby given that the next ordinary meeting of Council will be held on

Date: Wednesday 26th October 2022

Time: 10.00 a.m.

Venue: Oatlands Municipal Offices, 71 High Street, Oatlands

The Local Government Act 1993 section 65 provides the following:

- 1. A general manager must ensure that any advice, information or recommendation given to the council or a council committee is given by a person who has the qualifications or experience necessary to give such advice, information or recommendation.
- 2. A council or council committee is not to decide on any matter which requires the advice of a qualified person without considering such advice unless –
- (a) the general manager certifies, in writing
 - (i) that such advice was obtained; and
 - (ii) that the general manager took the advice into account in providing general advice to the council or council committee; and
- (b) a copy of that advice or, if the advice was given orally, a written transcript or summary of that advice is provided to the council or council committee with the general manager's certificate.

I therefore certify that with respect to all advice, information or recommendation provided to the Council in or with this Agenda:

- (1) The advice, information or recommendation is given by a person who has the qualifications or experience necessary to give such advice, information or recommendation; and
- (2) Where any advice is directly given by a person who does not have the required qualification or experience, that person has obtained and taken into account in that person's general advice, the advice from an appropriately qualified or experienced person.

Councillors please note:

- Public Question Time will be held at 10.30 a.m. members of the public are invited to attend.
- A representative(s) from the "Gardner's of 7120" will attend the meeting to enable Council to acknowledge the recent donation made by the group.

Yours faithfully

TF Kirkwood

GENERAL MANAGER

OPEN COUNCIL AGENDA

1. PRAYERS

Reverend Dennis Cousens to recite prayers.

1. ACKNOWLEDGEMENT OF COUNTRY

We acknowledge the Traditional Custodians of the land on which we meet today, and recognise their continuing connection to the land, water and to community. We pay respects to Elders past, present and emerging.

3. ATTENDANCE

4. APOLOGIES

5. MINUTES

5.1 Ordinary Council meeting

The Minutes (Open Council Minutes) of the previous meeting of Council held on the 28th September 2022, as circulated, are submitted for confirmation.

DECISION		
Councillor	Vote FOR	Vote AGAINST
Mayor A O Green		
Deputy Mayor E Batt		
Clr A Bantick		
CIr A E Bisdee OAM		
Clr K Dudgeon		
Clr D F Fish		
Clr R McDougall		

5.2 Special Committees of Council Minutes

5.2.1 Special Committees of Council - Receipt of Minutes

The Minutes of the following Special Committees of Council, as circulated, are submitted for receipt:

- Oatlands Community Shed AGM Minutes 26th September 2022
- Arts Advisory Committee Minutes 29th September 2022

RECOMMENDATION

THAT the minutes of the above Special Committees of Council be received.

DECISION		
Councillor	Vote FOR	Vote AGAINST
Mayor A O Green		
Deputy Mayor E Batt		
Clr A Bantick		
Clr A E Bisdee OAM		
Clr K Dudgeon		
Clr D F Fish		
Clr R McDougall		

5.2.2 Special Committees of Council - Endorsement of Recommendations

The recommendations contained within the minutes of the following Special Committees of Council are submitted for endorsement:

- Oatlands Community Shed AGM Minutes 26th September 2022
- Arts Advisory Committee Minutes 29th September 2022

RECOMMENDATION

THAT the recommendations contained within the minutes of the above Special Committees of Council be endorsed.

DECISION		
Councillor	Vote FOR	Vote AGAINST
Mayor A O Green		
Deputy Mayor E Batt		
Clr A Bantick		
Clr A E Bisdee OAM		
Clr K Dudgeon		
Clr D F Fish		
Clr R McDougall		

- 5.3 Joint Authorities (Established Under Division 4 of the *Local Government Act 1993*)
- 5.3.1 Joint Authorities Receipt of Minutes

Nil.

5.3.2 Joint Authorities - Receipt of Reports (Annual & Quarterly)

6. NOTIFICATION OF COUNCIL WORKSHOPS

In accordance with the requirements of the *Local Government (Meeting Procedures)* Regulations 2015, the Agenda is to include details of any Council workshop held since the last meeting.

No workshops have been held since the last Ordinary Meeting.

RECOMMENDATION

THAT the information be received.

DECISION				
Councillor	Vote FOR	Vote AGAINST		
Mayor A O Green				
Deputy Mayor E Batt				
Clr A Bantick				
CIr A E Bisdee OAM				
Clr K Dudgeon				
Clr D F Fish				
Clr R McDougall				

7. COUNCILLORS – QUESTION TIME

7.1 Questions (On Notice)

Regulation 30 of the *Local Government (Meeting Procedures) Regulations 2015* relates to Questions on notice. It states:

- (1) A councillor, at least 7 days before an ordinary council meeting or a council committee meeting, may give written notice to the general manager of a question in respect of which the councillor seeks an answer at that meeting.
- (2) An answer to a question on notice must be in writing.

Question received from Clr R McDougall – 17th October 2022

Could we have an update on the progress of the restoration of the Jericho Avenue of Honour?

Response – Manager – Heritage Projects

Stephanie Burbury has provided the content for the bronze plaques to be produced (27 in total). Plinths are in-hand for mounting these, to be placed between the tree guards and road reserve. Four trees have died and require replacement. We are just finalising quotes for the fabrication of bronze plaques – final size may be dictated by budget availability (A4 desirable, but may need to be downsized based on initial estimate) – but it appears achievable within current budget. It is hoped that these will go to production later in the year, and installation (by volunteers with Council assistance) will occur early 2023.

7.2 Questions Without Notice

Section 29 of the *Local Government (Meeting Procedures) Regulations 2015* relates to Questions without notice.

It states:

"29. Questions without notice

- (1) A councillor at a meeting may ask a question without notice -
- (a) of the chairperson; or
- (b) through the chairperson, of -
- (i) another councillor; or
- (ii) the general manager.
- (2) In putting a question without notice at a meeting, a councillor must not –
- (a) offer an argument or opinion; or
- (b) draw any inferences or make any imputations except so far as may be necessary to explain the question.
- (3) The chairperson of a meeting must not permit any debate of a question without notice or its answer.
- (4) The chairperson, councillor or general manager who is asked a question without notice at a meeting may decline to answer the question.
- (5) The chairperson of a meeting may refuse to accept a question without notice if it does not relate to the activities of the council.
- (6) Questions without notice, and any answers to those questions, are not required to be recorded in the minutes of the meeting.
- (7) The chairperson of a meeting may require a councillor to put a question without notice in writing.

An opportunity is provided for Councillors to ask questions relating to Council business, previous Agenda items or issues of a general nature.

8. DECLARATIONS OF PECUNIARY INTEREST

In accordance with the requirements of Part 2 Regulation 8 of the *Local Government* (*Meeting Procedures*) Regulations 2015, the chairman of a meeting is to request Councillors to indicate whether they have, or are likely to have, a pecuniary interest in any item on the Agenda.

Accordingly, Councillors are requested to advise of a pecuniary interest they may have in respect to any matter on the agenda, or any supplementary item to the agenda, which Council has resolved to deal with, in accordance with Part 2 Regulation 8 (6) of the *Local Government (Meeting Procedures) Regulations 2015*.

9. CONSIDERATION OF SUPPLEMENTARY ITEMS TO THE AGENDA

In accordance with the requirements of Part 2 Regulation 8 (6) of the *Local Government* (Meeting Procedures) Regulations 2015, the Council, by absolute majority may decide at an ordinary meeting to deal with a matter that is not on the agenda if the General Manager has reported –

- (a) the reason it was not possible to include the matter on the agenda; and
- (b) that the matter is urgent; and
- (c) that advice has been provided under section 65 of the Act.

RECOMMENDATION

THAT the Council resolve by absolute majority to deal with any supplementary items not appearing on the agenda, as reported by the General Manager in accordance with the provisions of the *Local Government (Meeting Procedures) Regulations 2015.*

DECISION		
Councillor	Vote FOR	Vote AGAINST
Mayor A O Green		
Deputy Mayor E Batt		
Clr A Bantick		
Clr A E Bisdee OAM		
Clr K Dudgeon		
Clr D F Fish		
Clr R McDougall		

10. PUBLIC QUESTION TIME (SCHEDULED FOR 10.30 A.M.)

In accordance with the requirements of Part 2 Regulation 8 of the *Local Government* (*Meeting Procedures*) Regulations 2015, the agenda is to make provision for public question time.

In particular, Regulation 31 of the *Local Government (Meeting Procedures) Regulations* 2015 states:

- (1) Members of the public may give written notice to the General Manager 7 days before an ordinary meeting of Council of a question to be asked at the meeting.
- (2) The chairperson may -
- (a) address questions on notice submitted by members of the public; and
- (b) invite any member of the public present at an ordinary meeting to ask questions relating to the activities of the Council.
- (3) The chairperson at an ordinary meeting of a council must ensure that, if required, at least 15 minutes of that meeting is made available for questions by members of the public.
- (4) A question by any member of the public under this regulation and an answer to that question are not to be debated.
- (5) The chairperson may -
- (a) refuse to accept a question; or
- (b) require a question to be put on notice and in writing to be answered at a later meeting.
- (6) If the chairperson refuses to accept a question, the chairperson is to give reasons for doing so.

Councillors are advised that, at the time of issuing the Agenda, no Questions on Notice had been received from a member of the Public.

10.1 Permission to Address Council

11. MOTIONS OF WHICH NOTICE HAS BEEN GIVEN UNDER REGULATION 16 (5) OF THE LOCAL GOVERNMENT (MEETING PROCEDURES) REGULATIONS 2015

12. COUNCIL ACTING AS A PLANNING AUTHORITY PURSUANT TO THE LAND USE PLANNING AND APPROVALS ACT 1993 AND COUNCIL'S STATUTORY LAND USE PLANNING SCHEME

Session of Council sitting as a Planning Authority pursuant to the Land Use Planning and Approvals Act 1993 and Council's statutory land use planning schemes.

12.1 Development Applications

Nil.

12.2 Subdivisions

12.3 Municipal Seal (Planning Authority)

12.3.1 Councillor Information: - Municipal Seal Applied Under Delegated Authority to Subdivision Final Plans & Related Documents

AUTHOR: SENIOR PLANNING OFFICER (JACQUI TYSON)

DATE: 19 OCTOBER 2022

APPLICATION OF MUNICIPAL SEAL

The following final plans and related documents, pertaining to subdivisions, boundary adjustments and the like within Southern Midlands have had the Municipal Seal applied by delegated officers in the period 18th January 2022 to the 19th October 2022.

Owner	PID	Address	Description	Date
K Gangell	9533616	1447 Tea Tree Road, Campania	Boundary reorganisation	8/02/2022
N & J Snare	2215187	127 Winstead Road, Bagdad	Subdivision (4 lots)	8/02/2022
R & J Scaife, A & K Glover, J French	9794674	28 Hall Street and Chevalier Street, Campania	Subdivision (4 additional lots)	8/02/2022
C & D Charlton and M Frohmader	7797649 & 5041792	61 & 139 Williams Road, Tea Tree	Boundary reorganisation	12/04/2022
St Peters Pass Pty Ltd	9729724	6820 Midland Highway, Oatlands	Subdivision (1 lot & balance)	26/04/2022
A & M Bessier, RT & JA Wilson Pty Ltd	7820933 & 9245014	79 Ballyhooly Road & 76 Goodwins Road, Mangalore	Boundary reorganisation	8/06/2022
J Webb	9966795 & 7780396	160 Mud Walls Road, Colebrook	Boundary reorganisation	19/07/2022
P & E Geard	3447254, 3241774 & 9843416	50 Grahams Creek Road, Broadmarsh & Elderslie Road, Elderslie & 1288 Elderslie Road, Broadmarsh	Boundary reorganisation	21/07/2022
Southern Midlands Council	9562960	18 Church Street, Oatlands	Subdivision (1 lot & balance)	09/08/2022
Oakmore Pty Ltd	7752934	195 Main Street Kempton	Stage 2	13/09/2022
			Subdivision (14 lots)	

B & R Whelan and P & M Lennon	7721011, 5042023, 7642807	1181 Elderslie Road, Broadmarsh, 1175 Elderslie Road, Broadmarsh & Storeys Road Broadmarsh	Reorganisation of boundaries	28/09/2022
----------------------------------	---------------------------------	---	------------------------------	------------

RECOMMENDATION

THAT the information be received.

DECISION		
Councillor	Vote FOR	Vote AGAINST
Mayor A O Green		
Deputy Mayor E Batt		
Clr A Bantick		
Clr A E Bisdee OAM		
Clr K Dudgeon		
Clr D F Fish		
Clr R McDougall		

12.4 Planning (Other)

12.4.1 Proposed Amendments to the Southern Midlands Local Provision Schedule (LPS).

AUTHOR: DAVID CUNDALL (PLANNING CONSULTANT)

DATE: 19 OCTOBER 2022

Attachment(s):

- 1. Certified Amendments for 2022/1 RZ Rural Zone to Landscape Conservation Zone (Swanston Area) and 2022/2 RZ Future Major Road Overlay (to existing Bagdad Bypass)
- 2. Representations (4)

Substantial Modifications Southern Midlands Local Provisions Schedule – 2022/1 RZ Rural Zone to Landscape Conservation Zone (Swanston Area) and 2022/2 RZ Future Major Road Overlay (to existing Bagdad Bypass)

SUMMARY

The purpose of this report is to review the representations received following the exhibition of two (2) proposed amendments to the Southern Midlands Local Provision Schedule (LPS).

These are:

- 1. 2022/1 RZ Amendment to change the Rural Zone to Landscape Conservation Zone (Swanston Area); and
- 2. 2022/2 RZ Amendment to apply the Future Major Road Overlay to the existing Bagdad Bypass

These amendments were directed to be advertised by the Tasmanian Planning Commission (TPC) as part of the Local Provisions Schedule process.

BACKGROUND

As Council would recall, the LPS forms a part of the overall Tasmanian Planning Scheme (TPS).

The scheme is thus comprised of the State Planning Provisions (SPPs) and the Local Provisions Schedules (LPSs).

The SPPs were prepared by the State Government (declared by the Minister February 2017) and the LPS was endorsed by Council at the November 2018 Council meeting.

It was then finalised for implementation in June 2022 subsequent to hearings and directions from the TPC.

The content of the LPS consists of two parts:

A. Zone maps and overlay maps; and

B. Written ordinance

The overlay maps and zone maps spatially define the application of the zones, specific area plans and the application of certain planning scheme codes.

15 of the 29 Councils (as of the date of this report) now have the TPS in effect. The remaining 14 Council's are still in various stages of hearings, directions and modifications to their respective LPS.

In April 2022, Council completed the hearings into the Southern Midlands LPS. A final directions notice from the TPC was then issued on the 21st April 2022 that directed Council to undertake a series of modifications to the LPS as part of the final implementation process. These directions were in two (2) parts:

- Minor type modifications pursuant to Section 35K of the Land Use Planning and Approvals Act 1993 (the Act). These minor modifications included correction of mapping and wording and some changes to zoning in response to representations; and
- 2. Substantial modifications pursuant to Section 35KB (1) of the Act, the TPC directed the Southern Midlands Planning Authority to also prepare "substantial" amendments to the LPS under Part 3B of the Act. The reason for the substantial modifications was there may be a public interest in these amendments.

The minor modifications were undertaken by Council Officers and did not require a further decision of Council or further public notification as they were minor and technical in nature and also consistent with previous decisions of Council under Section 35F (and considered by Council in October 2021 decision).

The substantial modifications however were considered, by the TPC, to be modifications that ought be to subject to a separate amendment to the LPS and to follow a planning scheme amendment process. This includes public notification and a final Council decision and report to the TPC pursuant to Section 40K of the Act.

The substantial modifications are the subject and purpose of this report.

The substantial modifications were exhibited from Saturday 10th September 2022 – 17th October 2022 in accordance with the statutory requirements. Four (4) representations were received. The exhibition process included notification of all affected landowners and State Agencies.

All landowners were also notified, by Council Officers, in the lead up to the formal exhibition out of courtesy and to gauge the level of interest in the proposed LPS changes.

The four (4) representations were:

- 1. Dr Miles Jakeman Support for the Landscape Conservation Zone amendments
- Conservation Landholders Tasmania Support for the Landscape Conservation Zone amendments
- 3. TasWater No objection to the Landscape Conservation Zone amendments
- 4. TasWater Not objection to the Future Major Road Overlay (Bagdad Bypass) amendments

This report will address the merits of those representations and provide a recommendation to Council.

Council are reminded that any alternative decision by Council will require a full statement of reasons to maintain the integrity of the Planning approval process and to comply with the requirements of the *Judicial Review Act* and the *Local Government (Meeting Procedures) Regulations 2015.*

STATUTORY REQUIREMENTS

Pursuant to Section 40K of the Act, the Council is required to consider the merits of any representation and provide the Tasmanian Planning Commission (TPC) with:

- a) a copy of each representation made under section 40J in relation to the draft amendment before the end of the exhibition period in relation to the draft amendment, or, if no such representations were made before the end of the exhibition period, a statement to that effect; and
- b) a copy of each representation, made under section 40J in relation to the draft amendment after the end of the exhibition period in relation to the draft amendment, that the planning authority, in its discretion, includes in the report; and
- c) a statement of the planning authority's opinion as to the merit of each representation included under paragraph (a) or (b) in the report, including, in particular, as to
 - a. whether the planning authority is of the opinion that the draft amendment ought to be modified to take into account the representation; and
 - b. the effect on the draft amendment, and the LPS to which it relates, as a whole, of implementing the recommendation; and
- d) a statement as to whether it is satisfied that the draft amendment of an LPS meets the LPS criteria; and
- e) any recommendations in relation to the draft amendment that the planning authority thinks fit.

AMENDMENTS IN DETAIL

Each amendment is dealt with, in turn, under the following sub-headings.

2022/1 RZ - Amendment to change the Rural Zone to Landscape Conservation Zone

It is proposed to rezone land from the Rural Zone to the Landscape Conservation Zone at the following properties:

Tooms Lake Road, Tooms Lake (CT 249021/3); Lot 2 Swanston Road, Swanston (CT 148082/2); Lot 1 Swanston Road, Swanston (CT 148082/1); Lot 1 Swanston Road, Swanston (CT 172825/1); 240 Daniels Road, Swanston (CT 210926/1 and 212336/1); Swanston Road, Swanston (CT 148656/2 and 127756/3)

The reason for the amendment is described in the decision of the TPC dated 21st April 2022. The TPC considered the Landscape Conservation Zone to be the most appropriate zone and is consistent with Section 8A Guidelines used to prepare the LPS. The conservation values of the land were also further identified by the persons whom lodged a representation (notably the Conservation Landholders Tasmania). This was a subject and outcome of the hearings into the LPS.

The area of land is provided in Figure 1 of this report. This is relatively remote area of land.

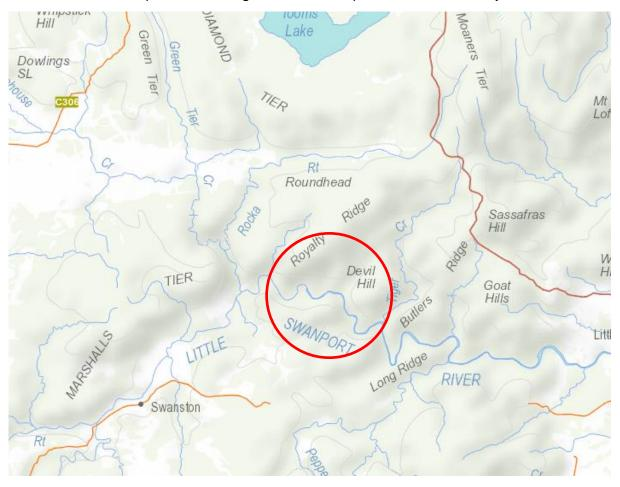


Figure 1: General Location of the rezoning in Swanston area.

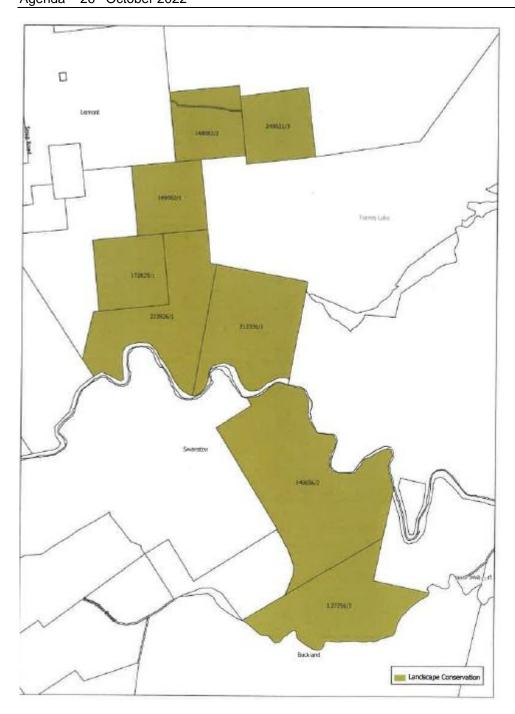


Figure 2: Scheme Amendment Diagram (and titles)

The suitability of the Landscape Conservation Zone and the purpose of the Landscape Conservation Zone was discussed at length in reaching the October 2021 decision on the representations received during the LPS exhibition.

Exerts from the minutes of the October 2021 meeting are provided as follows:

What is the Landscape Conservation Zone?

This zone is a new zone.

The zone was available in the suite of zones available to Council in the State Planning Provisions (SPPs). The Ministerial guidelines for the application of the zones, Guideline No.1 provide four criteria:

- LCZ 1 The Landscape Conservation Zone should be applied to land with landscape values that are identified for protection and conservation, such as bushland areas, large areas of native vegetation, or areas of important scenic values, where some small scale use or development may be appropriate.
- LCZ 2 The Landscape Conservation Zone may be applied to:
- a) large areas of bushland or large areas of native vegetation which are not otherwise reserved, but contains threatened native vegetation communities, threatened species or other areas of locally or regionally important native vegetation;
- b) land that has significant constraints on development through the application of the Natural Assets Code or Scenic Protection Code; or
- c) land within an interim planning scheme Environmental Living Zone and the primary intention is for the protection and conservation of landscape values.
 - LCZ 3 The Landscape Conservation Zone may be applied to a group of titles with landscape values that are less than the allowable minimum lot size for the zone.
 - LCZ 4 The Landscape Conservation Zone should not be applied to:
- a) land where the priority is for residential use and development (see Rural Living Zone); or
- b) State-reserved land (see Environmental Management Zone).

The Landscape Conservation Zone was not applied to the Southern Midlands draft LPS. The zone is a challenging zone to manage from a strategic policy position. There are varying land uses, interests and ideology in the community with regard to the conservation of native vegetation through the planning system.

The application of the zone on a 'whole of local government area' basis brings challenges strategically in identifying landscapes of important scenic value without first undergoing a detailed analysis of such landscapes and determination of the values within such landscapes.

A landscape study and analysis is something that should be undertaken with meaningful landowner and community consultation; and is not an exercise that should be 'rushed' in order to prepare the LPSs.

It is therefore simpler for the draft LPS to be exhibited with the transitional interim planning scheme zoning on a 'like for like' basis and allow for the landowners to lodge their representation on this zone. It would appear the landowners have made an informed decision through their contact with the Conservation Landholders Tasmania.

The Planning Authority should be able to determine a suitable zoning on a 'case by case' basis for the zone.

The purpose of the Landscape Conservation Zone is to

- To provide for the protection, conservation and management of landscape values.
- To provide for compatible use or development that does not adversely impact on the protection, conservation and management of the landscape values.

There are many land uses that can still continue and commence in the zone. The Use Table (Table 1) provides the different uses that are allowable in the zone. Farms that are included in the zone may continue to farm within the zone. The application of the zone does not prevent grazing or holding of stock in bush runs (for example).

There are challenges in split zoning or 'spot zoning' titles. This can lead to an inconsistent application of zoning and therefore not an orderly application of the zones consistent with the objectives of the Act. Also split zoning should be well informed and be applied with a high level of information including ground truthing and consultation with the landowner. There is a risk also that split zoned property may unnecessarily inhibit a dominant land use i.e. what is allowable on one part of the property may be prohibited on another part of the property. This is leads to an inconsistent and potentially ad-hoc or unstable application of zoning and future land use and can make planning assessment complicated.

[Exert from October 2021 Council Meeting]

2022/2 RZ - Apply the Future Major Road Overlay to existing Bagdad Bypass

The overlay was identified by the Department of State Growth as necessary to implement the provisions of the C3.0 Road and Railway Assets code by applying the Future Major Road overlay to the Bagdad Bypass.

The land, dedicated to the Bagdad Bypass, was transitioned from the previous *Southern Midlands Interim Planning Scheme 2015* to the *Tasmanian Planning Scheme – Southern Midlands* through the LPS process. The land is now described as the SOU-P1.0 Particular Purpose Zone - Future Road Corridor Zone.

Although the current zoning for the Bagdad Bypass provides particular standards and restrictions for use and development of the land it does not allow for the standards of the C3.0 Road and Railway Assets Code that are written to provide further standards for use and development of land within a future major road.

The Bagdad Bypass land is in effect a future major road and therefore it stands to reason that the standards of the C3.0 Road and Railway Assets Code which are applicable to any other future major road in the state should then apply to the Bagdad Bybass.

The standards of the code relate to the construction of habitable buildings and subdivision to mitigate land use conflict.

The Future Major Road Overlay map is provided in Figure 3.

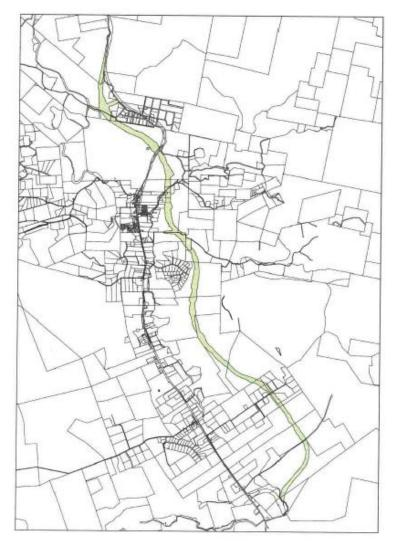


Figure 3 – Bagdad Bypass with the Future Major Road Overlay

COMMUNITY ENGAGEMENT

The community would be aware of the recent changes and implementation of the *Tasmanian Planning Scheme – Southern Midlands* through various media and engagement with Local Government and the Planning system. The LPS process has been in motion for the past 5 + years and Council have been regularly updated and have guided the process and changes at key stages of the process (through workshops and Council decisions).

The substantial modifications largely impact only those landowners within either the Future Major Road Overlay or the Swanston Landscape Conservation Zone as identified in this report and the amendment instrument.

Council Officers contacted the landowners prior to the exhibition process to inform them of the directions of the Planning Commission and to allow additional time for landowners to discuss any concerns or particular details with Council Officers (or Elected Members). The early communication was also a means of gauging the level of interest (or concern) that the community may have in regard to the amendment. Officers could then prepare for further dedicated engagement such as a 'drop-in session' or face to face meetings and/or site visits.

Officers received some calls and interest and then proceeded to the formal notification of the amendment. This included notification of all landowners within the amendment area.

Officers received further enquiries but only received four (4) representations. Two (2) of which were from TasWater to communicate they had no objection to the changes and the other two (2) were regarding the same parcels of land in Swanston.

Comment on the representations is provided in Table 1 of this report.

Representati on	Content Summary	Council Officer Comment
TasWater (Bagdad)	No objection to the amendment	TasWater were notified as a state agency in accordance with the requirements of the Act. No further comment from Council Officers is required other than to record and note the response.
TasWater (Swanston)	No objection to the amendment	TasWater were notified as a state agency in accordance with the requirements of the Act. No further comment from Council Officers is required other than to record and note the response.
Dr Miles Jakeman	Dr Jakeman is the director of the Wildlife Reserve Pty Ltd (a charity to acquire and manage land with significant biodiversity value and preserve for future generations. The Wildlife Reserve Pty Ltd owns three titles at Swanston (CT 212336/1, 148656/2 and 127756/3) which are subject to Southern Midlands LPS Draft Amendment 2022/01 RZ to rezone eight adjoining covenanted titles at Tooms Lake and Swanston from Rural to Landscape Conservation. Dr Jakeman on behalf of Wildlife Reserve Pty Ltd supports the rezoning. Dr Jakeman then supports the further rezoning of the titles 148656/1 and 234335/1 which are not included in the amendment. These titles are not currently covenanted for biodiversity values. They are both owned by Wildlife Reserve Pty Ltd. The Conservation Landholders Tasmania (CLT) have also lodged a representation in support of changing the zoning from the Rural Zone to the Landscape Conservation Zone.	The support for the rezoning of the three titles (CT 212336/1, 148656/2 and 127756/3) which are included in the amendment is noted. The other two (2) titles also in the ownership of the Wildlife Reserve Pty Ltd are adjoining the amendment area. The two (2) titles are within the Rural Zone and are mostly covered by the Priority Vegetation Overlay (in recognition of the threatened vegetation communities). The titles largely have the qualities to support the application of the Landscape Conservation Zone. The titles are further discussed in the response to the CLT rep. Per Section 40K (c) Officers support a modification to the amendment to include the titles CT 148656/1 and CT234335/1 in the amendment to rezone the land from the Rural Zone to the Landscape Conservation Zone.

Conservation Landholders Tasmania (CLT) In summary the CLT claim that the TPC, due to oversight, have not directed Council to prepare and exhibit an amendment to rezoning the two (2) owned by the Wildlife Reserve Pty Ltd (CT 148656/1 and CT234335/1)



The TPC, in its decision of the 21st April 2022 (in the directions to Council to amend the LPS) gave the reasons for excluding some titles from the Consevation Landscape Zone. These were:

- Lack of written agreement from the landowner
- Avoidance of spot zoning isolated titles (that are not contiguous to a collective of Landscape Conservation or Environmental Management Zone)

The CLT thus put forward that the two titles are contiguous the Landscape Conservation Zone in the amendment and have the support of the landowners. The CLT otherwise support the rezoning of the titles included in the exhibited amendment.

The support for the amendment is noted.

The CLT, in the body of the representation have provided further evidence on page 5 of the values and topography of the site.

Officers agree that the land has similar/same qualities to the other titles identified for rezoning in the amendment.

The qualities of the land also comply with the Section 8A guidelines for the LPS.

These are listed as follows: LCZ 1 The Landscape Conservation Zone should be applied to land with landscape values that are identified for protection and conservation. such as bushland areas, large areas of native vegetation, or areas of important scenic values, where some small scale use or development may be appropriate. LCZ 2 The Landscape Conservation Zone may be applied to: (a) large areas of bushland or large areas of native vegetation which are not otherwise reserved, but contains threatened native vegetation communities, threatened species or other areas of locally or regionally important native vegetation; (b) land that has significant constraints on development through the application of the Natural Assets Code or Scenic Protection Code: or (c) land within an interim planning scheme Environmental Living Zone and the primary intention is for the protection and conservation of landscape values. LCZ 3 The Landscape Conservation Zone may be applied to a group of titles with landscape values that are less than the allowable minimum lot size for the zone.

LCZ 4 The Landscape Conservation

Zone should not be applied to: (a) land where the priority is for residential use and development

(see Rural Living Zone);

or

(b) State-reserved land (see Environmental Management Zone). Note: The Landscape Conservation Zone is not a replacement zone for the Environmental Living Zone in interim planning schemes. There are key policy differences between the two zones. The Landscape Conservation Zone is not a large lot residential zone, in areas characterised by native vegetation cover and other landscape values. Instead, the Landscape Conservation Zone provides a clear priority for the protection of landscape values and for complementary use or development, with residential use largely being discretionary. Together the Landscape Conservation Zone and the Environmental Management Zone, provide a suite of environmental zones to manage use and development in natural areas. [Extract from Section 8A Guidelines] Per Section 40K (c) Officers support a modification to the amendment to include the titles CT 148656/1 and CT234335/1 in the amendment to rezone the land from the Rural Zone to the Landscape Conservation Zone.

The two (2) were previously recommended for the Landscape Conservation Zone in the October 2021 decision of the Council.

Table 1: Statement and assessment on the Representations

LPS Criteria

Section 40K of the Act provides that the Planning Authority is to provide a statement as to whether it is satisfied that the draft amendment of an LPS meets the LPS Criteria.

The LPS criteria is provided in Section 34 (2) of the Act as follows:

The LPS criteria to be met by a relevant planning instrument are that the instrument –

- a) contains all the provisions that the SPPs specify must be contained in an LPS;
 and
- b) is in accordance with section 32; and
- c) furthers the objectives set out in Schedule 1; and

- d) is consistent with each State policy; and
- (da) satisfies the relevant criteria in relation to the TPPs; and
- e) as far as practicable, is consistent with the regional land use strategy, if any, for the regional area in which is situated the land to which the relevant planning instrument relates; and
- f) has regard to the strategic plan, prepared under section 66 of the Local Government Act 1993, that applies in relation to the land to which the relevant planning instrument relates; and
- g) as far as practicable, is consistent with and co-ordinated with any LPSs that apply to municipal areas that are adjacent to the municipal area to which the relevant planning instrument relates; and
- h) has regard to the safety requirements set out in the standards prescribed under the Gas Safety Act 2019.

The Strategic implications and assessment of the proposal against the objectives of Schedule 1 of the Act are considered below.

- a) to promote the sustainable development of natural and physical resources and the maintenance of ecological processes and genetic diversity; and to provide for the fair, orderly and sustainable use and development of air, land, and water; and
- b) to encourage public involvement in resource management and planning; and
- c) to facilitate economic development in accordance with the objectives set out in paragraphs (a), (b) and (c); and
- d) to promote the sharing of responsibility for resource management and planning between the different spheres of Government, the community and industry in the State

The rezoning of the land from the Rural Zone to the Landscape Conservation Zone was previously considered by Council at the October 2021 meeting and decision on the representations on the draft LPS. These were then the subject of the hearings into the LPS held in February 2022. The landowners are aware of this rezoning proposal and support this rezoning. The proposal is compliant with the Section 8A guidelines and is otherwise considered to be a good planning outcome consistent with the objectives of the Act.

The reasons for supporting the amendment as provided in the Section 35F report to Council (and to the TPC) in October 2021 were provided as follows:

- A. The application of the Landscape Conservation Zone for the land is consistent with the purpose of the Zone and the Guideline No. 1 Local Provisions Schedule (LPS): zone and code application, June 2018 for application of the Zones.
- B. Modifications provide for an appropriate satisfaction of the LPS criteria at section 34(2) of LUPAA
- C. There is no effect on the draft LPS as a whole resulting from implementing the recommendation. Satisfaction of the LPS criteria at section 34(2) of LUPAA is maintained.

The application of the Future Major Road Overlay is also consistent with the objectives of the Act and the LPS criteria. The landowners have been notified and no objections have been received. The overlay provides for the further strategic protection of a major bypass and also to avoid, as far as practicable, future land use conflict.

Both amendments are consistent with the Objectives of the Act (and Resource Management and Planning System Tasmania) and meet the LPS Criteria.

FINANCIAL IMPLICATIONS

No specific financial implications are predicted from the recommendations contained in this report.

RISK IMPLICATIONS

In general terms, the risk considerations associated with this phase of the draft LPS process are those generally typical to Council's role as a planning authority under the Act and the associated statutory processes thereunder.

CONCLUSION

This report has considered the substantial modifications to the Southern Midlands LPS as directed by the Tasmanian Planning Commission in its decision of the 21st April 2022.

The decision directed Council to exhibit amendments to the LPS for the application of the Future Major Road Overlay to the Bagdad Bypass (which is mapped as the SOU-P1.0 Particular Purpose Zone - Future Road Corridor Zone) and the rezoning of the land at Swanston (and as identified in the Amendment instrument) from the Rural Zone to the Landscape Conservation Zone.

Assessment of the amendments and reasoning for the amendments is provided together with a brief statement on their compliance with the Section 34 LPS Criteria as required by Section 40K of the Act.

It is acknowledged that ordinarily a detailed statement would be provided for scheme amendments. However the direction to substantially modify the LPS stems from decisions made by Council at the October 2021 meeting and as otherwise directed by the Tasmanian Planning Commission. Accordingly the circumstances in which this report is prepared differ greatly from other motions of Council to initiate a Planning Scheme Amendment. Council has not, in effect, initiated the amendment by its own motion or as requested by an application to Council. A significant amount of additional information would be ordinarily provided to assess a planning scheme amendment.

In this case the suitability of the amendments in accordance with the Act have, in a sense, been previously considered to be compliant with the LPS Criteria.

Four (4) representations were received. Two (2) of which provided no objection to the amendments from TasWater. The other two (2) have focussed on two titles at Swanston that adjoin the titles subject to the amendment.

The representations seek that these two titles CT 148656/1 and CT234335/1 should be rezoned from the Rural Zone to the Landscape Conservation Zone. Officers support this representation as the properties were previously considered as suitable for the Landscape Conservation Zone in the Section 35F report to Council in October 2021 and otherwise have the qualities of the Landscape Conservation Zone.

The recommendation is to both amend the planning scheme as provided in the amendments 2022/1 RZ and amendment 2022/2 and per Section 40K (c) to include the two (2) titles CT

148656/1 and CT234335/1 in the amendments 2022/1 RZ to rezone the land from the Rural Zone to the Landscape Conservation Zone.

RECOMMENDATION

- A. That council resolves, under Section 40K of the Land Use Planning and Approvals Act 1993 to advise the Tasmanian Planning Commission regarding draft amendment 2022/1 RZ and amendment 2022/2 RZ that:
 - a) The draft amendment 2022/2 RZ ought to be modified to take into account the representation to include the titles CT 148656/1 and CT234335/1 at Swanston Road, Swanston to be rezoned from the Rural Zone to the Landscape Conservation Zone; and
 - b) It is satisfied that both draft amendments meet the LPS criteria as provided in Section 34; and
 - c) No further modifications to 2022/1 RZ or 2022/2 RZ should be made.
- B. That the details and conclusions included in the Associated Report be recorded as the reasons for Council's decision in respect of this matter.

DECISION				
Councillor	Vote FOR	Vote AGAINST		
Mayor A O Green				
Deputy Mayor E Batt				
Clr A Bantick				
Clr A E Bisdee OAM				
Clr K Dudgeon				
Clr D F Fish				
Clr R McDougall				

12.4.2 Petition to Amend Sealed Plan Number 183609 – Remove Burdening Easement – 50 Grahams Creek Road, Broadmarsh (Peter Worrall obo E & P Geard)

AUTHOR: SENIOR PLANNING OFFICER (JACQUI TYSON)

DATE: 19 OCTOBER 2022

Attachment(s):

1. Petition to Amend Sealed Plan

2. Title Documents

INTRODUCTION

Council is in receipt of a petition to amend the Sealed Plan Number 183609 to remove a Right of Carriageway (burdening easement) that appears on that plan.

The Sealed Plan 183609 is carried forward into the current Certificate of Title for the property, Certificate of Title 171462 Folio 1.

DETAIL

A petition to amend the Sealed Plan described above has been received from a representative of the land owners to remove a Right of Carriageway.

Both of the affected titles (benefitting and burdened by the easement) are in the same ownership and form part of the property 50 Grahams Creek Road, Broadmarsh.

No other party is impacted by the proposal.

STATUTORY PROCESS

Under Section 103 of the Local Government (Building & Miscellaneous Provisions) Act 1993 (the LGBMP Act) a person may apply 'by petition' to the Council to amend a Sealed Plan.

The person is to serve a copy of the petition on all persons appearing by the registers under the Land Titles Act 1980 and the Registration of Deeds Act 1935 to have an estate or interest at law affected by the proposed amendment.

The other parties to the Sealed Plan (one other lot owner and the subdivider) have been notified of the petition and have not objected to the proposed change within the statutory time limit of 28 days.

ASSESSMENT

The proposed amendment to the Sealed Plan will remove an unnecessary easement in the form of a Right of Carriageway between two titles in the same ownership.

No other party is impacted.

It is recommended Council sign and seal the Instrument Form in accordance with the Solicitor's advice for lodgement at the Lands Titles Office.

RECOMMENDATION

THAT in accordance with Section 103 of the *Local Government (Building & Miscellaneous Provisions) Act 1993* Council Sign and Seal an 'Instrument Form' to be lodged at the Land Titles Office with a Request to Amend Sealed Plan 183609 to remove the burdening easement as proposed.

DECISION		
Councillor	Vote FOR	Vote AGAINST
Mayor A O Green		
Deputy Mayor E Batt		
Clr A Bantick		
Clr A E Bisdee OAM		
Clr K Dudgeon		
Clr D F Fish		
Clr R McDougall		

[THIS CONCLUDES THE SESSION OF COUNCIL ACTING AS A PLANNING AUTHORITY]

13. OPERATIONAL MATTERS ARISING (STRATEGIC THEME – INFRASTRUCTURE)

13.1 Roads

Strategic Plan Reference 1.1

Maintenance and improvement of the standard and safety of roads in the municipal area.

13.1.1 Department of State Growth (State Roads Division) – Mood Food, Midland Highway, Kempton (Safety Audit)

AUTHOR: GENERAL MANAGER (TIM KIRKWOOD)

DATE: 15 OCTOBER 2022

Enclosure:

Department of State Growth (State Roads Division) - Letter dated 5th October 2022

ISSUE

Report to Council on the outcomes of the Safety Audit conducted at Mood Food, Midland Highway, Kempton – refer attached letter dated 5th October 2022.

BACKGOUND

The preparation of this Safety Audit was an outcome of a Council Workshop held 20th April 2022. The Department of Sate Growth was represented at the Workshop by the Manager – State Roads (Denise McIntyre).

The discussion of this issue at the workshop followed a local community meeting held at Kempton in late March 2022. The community meeting concluded with a request that the Council negotiate with State Government / State Growth to achieve the following main points of agreement (or better):

- 1 Reduce the Midlands Highway speed limit from 110kph to 80 kph from a point just south of the north exit from Kempton to a point just north of Mood Food
- 2 Build a Walking/Bike track from Kempton to Mood Food
- 3 Change the exit / entrances from Mood Food and North Kempton to ensure the safety of motorists and pedestrians and one strong suggestion as to how this may be done was as per point 4
- 4 Construct a new service lane all the way to Mood Food from the north Kempton exit and considerably widen the service road at Mood Food itself.

DETAIL

In reference to the letter, it confirms that the Department's Traffic Engineering officers have undertaken a review of the four options presented at the workshop. These are referred to in the correspondence.

With regard to the construction of a walking / bike track from Kempton to Mood Food, it is confirmed that this is a Council decision that has been addressed separately in conjunction with the transfer of the old Midland Highway section from the municipal boundary at Pontville through to the Mangalore roundabout.

However, it should be acknowledged that the exact location of this walking / bike track would be influenced by the other potential treatment options mentioned in this letter.

In relation to the other options:

Suggestion 1: Reduced Speed Limit – option not recommended for the reasoning provided.

Suggestion 2: Walking / bike track between Kempton and Mood Food - refer comment above.

Suggestion 3 – Safety Improvements at the Mood Food and north Kempton junctions.

The letter indicates that the construction of a north bound 'left turning' deceleration lane would be effective as it creates separation and improved sight distance for vehicles turning right out of Mood Food heading south. It confirms that this has been effective in other locations. However it concludes by stating that it is not proposed to carry out any works (at this stage) and the safety performance of the current situation will be monitored.

From a Council perspective, this was considered to be a relatively cost-effective solution and to some extent would address concerns raised within the community.

It is recommended that Council continue to lobby for these works (i.e. as per the diagram on top of Page 4) to be undertaken as a priority.

The remaining comments provided under Suggestion 3 should be noted but any proposal to prevent southbound vehicles entering Mood Food would be strongly opposed by the owners of Mood Food.

Suggestion 4: Construct a new service lane to Mood Food from the north Kempton junction - option not recommended for the reasoning provided.

The letter concludes that the Department will continue to monitor the performance of this intersection to maximise its safety and performance. It also proposes that Council could do further work to understand the origin of trips making the journey ahead of any further exploration of treatments. In so far as the latter is concerned, it is unclear as to how (and why) this is a Council responsibility and what would be the objective of this work other than determining vehicle movements.

Human Resources & Financial Implications – Not applicable at this point in time from a Council perspective.

Community Consultation & Public Relations Implications – To be considered.

Policy Implications – N/A.

Priority - Implementation Time Frame – To be determined.

RECOMMENDATION

THAT:

- 1. The information be received;
- 2. Based on the response received, Council determine that the minimum upgrade of this location should include the extent of works that are shown in the Diagram within the Department's letter (top of page 4);
- 3. That in the first instance, Council respond to the Department consistent with the above determination; and
- 4. That an update be provided to the community via the next Council Newsletter.

DECISION		
Councillor	Vote FOR	Vote AGAINST
Mayor A O Green		
Deputy Mayor E Batt		
Clr A Bantick		
Clr A E Bisdee OAM		
Clr K Dudgeon		
Clr D F Fish		
Clr R McDougall		

ENCLOSURE

Agenda Item 13.1.1

Department of State Growth

STATE ROADS DIVISION

Enquiries: Donald Howatson Ph: (03) 6166 3327

Email: donald.howatson@stategrowth.tas.gov.au

Our Ref: D22/178417

Tasmanian Government

Mr Tim Kirkwood General Manager Southern Midlands Council

By email: mail@southernmidlands.tas.gov.au

Dear Tim

Thank you for your invitation to Council's workshop held on Wednesday, 20 April 2022 at your offices in Oatlands to discuss your concerns around the Mood Food Kempton crash history. I apologise for the delay in responding to you.

The Department's Traffic Engineering officers have undertaken a review of the four options presented at the workshop and I can provide detailed feedback below assessing these options. For clarity, the four options presented were to:

- Reduce the Midland Highway speed limit from 110 km/h to 80 km/h from a point just south of the north exit from Kempton to a point just north of Mood Food.
- 2. Build a walking / bike track from Kempton to Mood Food.
- Change the exit / entrances from Mood Food and north Kempton to ensure the safety of motorists and pedestrians and one strong suggestion as to how this may be done was as per point 4.
- Construct a new service lane all the way to Mood Food from the north Kempton exit
 and considerably widen the service road at Mood Food itself.

Suggestion 1: Reduced speed limit

One of the suggestions raised at the Council workshop was to reduce the speed limit along the Midland Highway from 110 km/h to 80 km/h from a point just south of the north exit from Kempton to a point just north of Mood Food. This would result in a speed limit that extended for about 1.4 kilometres.

The 2008 edition of Australian Standard AS1742, Part 4: Speed controls set out general principles which should be followed in setting speed limits and these are contained in the current Tasmanian Speed Zoning Guidelines.

The principles include:

- · speed limits should be realistic and credible;
- the number of speed limit changes should be limited because drivers can become confused / antagonised by excessive 'chop and change'; and

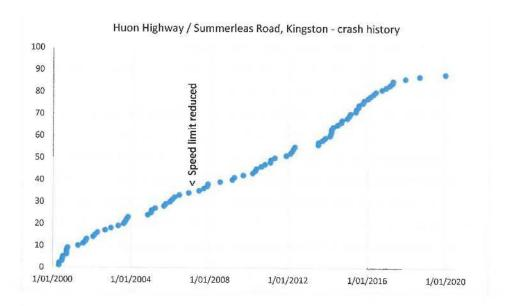
Salamanca Building, Parliament Square 4 Salamanca Place, Hobart - GPO Box 536 HOBART TAS 7001

 speed limits should not be used for isolated hazards, such as intersections, rail level crossings or isolated curves.

Notwithstanding this advice, there are two isolated intersections where the Department has previously reduced the speed limit in response to safety concerns.

More than twenty years ago, following a fatal crash at the Illawarra Road / Poatina Road junction, just north of Longford, the speed limit along Illawarra Road in the vicinity of the junction was reduced from 100 km/h to 80 km/h and a permanent speed camera was installed. This did not have a significant impact on the frequency of crashes at the junction. Indeed, there was a second fatal crash in May 2005 and a roundabout was subsequently constructed which has successfully addressed the crash problem.

Similarly, following ongoing safety concerns, the speed limit along the Huon Highway, through the Summerleas Road intersection, was reduced from 100 to 80 km/h in 2006. The graph below shows that the frequency of crashes remained unaltered. Analysis indicates that the severity of the crashes actually increased slightly but this is not considered to be statistically significant. The crash problem was ultimately resolved by the construction of a grade-separated interchange.



Tasmanian experience does not support the suggestion that the safety of isolated intersections can be improved by installing a lower speed limit.

For example, reducing the speed limit from 110 to 90 km/h on a 1.7 kilometre long section of the Bass Highway at Leith did not proceed.

It is noted that some other jurisdictions have been treating isolated intersections with lower speed limits. The very low cost of the treatment can make it an attractive option. However, it sets a precedent which would make it difficult to explain why a reduced speed limit shouldn't be introduced at other intersections. Especially if the other locations had recently experienced

Department of Infrastructure, Energy and Resources - Roads and Traffic Division 10 Murray Street Hobart 7000 PO Box 936 GPO HOBART TAS 7001

serious crashes. Over time, highways could end up with a series of lower speed limits through isolated intersections, resulting in excessive 'chop and change.'

Suggestion 2: Walking / bike track between Kempton and Mood Food

The Mood Food service station is located 2 kilometres from the centre of the built-up area of Kempton. It is not known how many Kempton residents would undertake a 4 kilometre round trip via foot or bicycle to visit the Mood Food service station.

While the Department does provide pedestrian and cycling facilities as a component of larger upgrades, particularly in urban settings, it does not normally undertake them as stand-alone projects. The construction of a walking / bike track linking between Kempton and Mood Food would be a matter for Southern Midlands Council to consider and I understand this is a priority for Council.

Suggestion 3: Safety improvements at the Mood Food and north Kempton junctions

The Mood Food access has a right turn lane for southbound traffic and a left turn deceleration lane for northbound traffic.

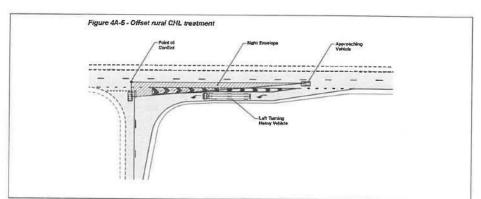
Motorists waiting to turn right out of Mood Food can have their sight distance to northbound through traffic obscured by vehicles in the left turn lane. This is a particular issue when heavy vehicles are using the left turn lane and observations indicate that there are a significant number of heavy vehicles turning into the Mood Food access.

This type of problem was recently experienced at the Bass Highway / Gilbert Street junction at Latrobe where the construction of a left turn deceleration lane led to a dramatic increase in the number of 'right near' type crashes where a vehicle turning right out of the side road was hit by a vehicle approaching from the right.

Queensland Main Roads produces supplements to the Austroads Guides. One of their publications – Road Planning and Design Manual – Edition 2, Volume 3 provides the following advice.

Significant numbers of vehicles, particularly heavy vehicles making a left turn from the major road at an intersection with an AUL/AUL(s)/CHL/CHL(s), may restrict the sight distance for vehicles turning out of the minor road, particularly right turning vehicles.

In this situation, offsetting the left turn lane from the adjacent through lane on the minor road improves the sight distance for vehicles turning out of the minor road. In particular sight distance to vehicles following a left turning vehicle can be substantially improved. An offset left turn lane should therefore be considered at an intersection where sight distance past left turning vehicles may improve the intersection safety.



This type of treatment, with a chevron providing separation between the left-turn deceleration lane and the adjacent through lane, was retro-fitted at the Bass Highway / Gilbert Street junction and there have been no further crashes since its implementation.

At this stage, it is not proposed to carry out any works to offset the left turn lane into the Mood Food access. However, its safety performance will continue to be monitored and if a pattern of crashes develops involving right turners being hit by northbound through traffic, alterations will need to be considered.

The junction at the northern end of Kempton predominantly caters for right-in and left-out movements — the left-in and right-out movements mainly occur another junction at the southern end of Kempton. Consequently, the junction at the northern end of Kempton has a right turn lane for southbound traffic but does not have a left turn deceleration lane for northbound traffic. Further, moving all traffic via a service road to use this junction may be a marginal improvement due to lower confusion, however the consequence of any crashes occurring due to picking gaps in traffic is still high.

The safety of the Mood Food and north Kempton junctions relies on motorists identifying gaps in high-speed through-traffic in order to undertake turning movements. The junctions already have separate lanes for turning traffic and the only way to make them safer would be to change the form of traffic control.

The installation of roundabout control would make it safer for turning traffic but would have a substantial impact on the efficient flow of through-traffic. It is noted that roundabouts on high-speed roads typically generate a number of loss-of-control type crashes associated with motorists attempting to travel through the roundabout too quickly. However, because roundabouts reduce vehicle operating speeds the severity of these crashes tends to be less severe than angle collisions at a junction on a high-speed road.

Grade-separation would comprehensively resolve the safety issues but would be prohibitively expensive and there is no funding source for such an approach.

Banning the right turn at this junction and moving to a left-in, left-out treatment would significantly improve safety. The consequence is by banning right turns, would be a limit to the level of access to Mood Food. This is not something being considered at this stage but may be worth continuing discussions between Council and Mood Food should there continue to be concerns at this site.

Department of Infrastructure, Energy and Resources - Roads and Traffic Division 10 Murray Street Hobart 7000 PO Box 936 GPO HOBART TAS 7001

Suggestion 4: Construct a new service lane to Mood Food from the north Kempton junction

The possibility of combining the Mood Food and north Kempton junctions was examined during the design of the Midland Highway safety upgrades. The owner of Mood Food was understandably concerned about any changes that would reduce ease of access to the service station.

Closing off the Mood Food access and redirecting the traffic through the north Kempton junction would require the construction of a left turn deceleration lane at that location. It is unlikely to deliver a safety improvement and could just transfer the existing crashes at the Mood Food access to the north Kempton junction.

Similarly, replacing the two junctions with a new one in the middle would be unlikely to deliver any safety improvement if it still relied on motorists identifying gaps in high-speed through-traffic.

Noting we have not adopted a solution as proposed at the workshop, the Department will continue to monitor the performance of this intersection to maximise its safety and performance.

As noted above, the simple solution is to ban right turns and to promote left-in left-out noting this would have significant impacts on Mood Food's business. Further work could be done by Council to understand the origin of trips making the journey ahead of any further exploration of treatments. Additionally, there are possibly improvements that could be made within the Mood Food site, which could improve visibility of vehicles entering and leaving the site. This would be the responsibility of the business.

We will keep you updated should anything change and I am more than happy to discuss further.

Yours sincerely

Denise McIntyre

Disconfire

GENERAL MANAGER, STATE ROADS

5 October 2022

Department of Infrastructure, Energy and Resources - Roads and Traffic Division 10 Murray Street Hobart 7000 PO Box 936 GPO HOBART TAS 7001

13.2 Bridges

Strategic Plan Reference 1.2

Maintenance and improvement of the standard and safety of bridges in the municipality.

Nil.

13.3 Walkways, Cycle ways and Trails

Strategic Plan Reference 1.3

Maintenance and improvement of the standard and safety of walkways, cycle ways and pedestrian areas to provide consistent accessibility.

Nil.

13.4 Lighting

Strategic Plan Reference 1.4

Ensure adequate lighting based on demonstrated need / Contestability of energy supply.

Nil.

13.5 Buildings

Strategic Plan Reference 1.5

Maintenance and improvement of the standard and safety of public buildings in the municipality.

Nil.

13.6 Sewers / Water

Strategic Plan Reference(s) 1.6

Increase the capacity of access to reticulated sewerage services / Increase the capacity and ability to access water to satisfy development and Community to have access to reticulated water.

Nil.

13.7 Drainage

Strategic Plan Reference 1.7

Maintenance and improvement of the town storm-water drainage systems.

Southern Midlands Council

Agenda – 26th October 2022

13.8 Waste

Strategic Plan Reference 1.8

Maintenance and improvement of the provision of waste management services to the Community.

Nil.

13.9 Information, Communication Technology

Strategic Plan Reference 1.9

Improve access to modern communications infrastructure.

13.10 Officer Reports – Infrastructure & Works

13.10.1 Manager – Infrastructure & Works Report

AUTHOR: MANAGER INFRASTRUCTURE & WORKS (DAVID RICHARDSON)

DATE: 19 OCTOBER 2022

Enclosure(s):

Capital Works Program 2022-2023 Projected Timeline

Roads Program

Council's graders have been working on various roads with the bus routes being the priority roads for grading as required. The focus has been to prioritise the higher traffic usage areas of roads. General road maintenance and repairs will continue, including works on pavement repairs and table drain clearing. A number of roads have again been affected by the recent rain event and council's crews are working to repair the roads on a priority basis. The northern part of the municipality experienced some damage to infrastructure as a result of the catchments overtopping due to high rainfall in the upper catchment areas.

Road Rehabilitation Programme 2021/22

Drainage works and road repair works continue throughout the municipality as required. Council's annual road stabilization tender is now closed. The annual road re-sealing programme is currently being prioritised for tendering. Woodsdale Road and York Plains Road are having pavement repairs completed throughout September and October.

Flood Damage Repairs

Storm water drainage repairs continue on a priority basis.

Campania Recreation Ground drainage and batter rehabilitation works are completed. The ground will now have vert-drain and topdressing works completed as soon as weather and ground conditions permit

Current Capital Work

Oatlands Aquatic Centre

Car park construction works continuing including landscaping and irrigation works on target to complete carpark in the coming weeks.

Kempton School crossing

Footpath and kerb works have commenced at Old Hunting Ground Road.

Parks and Reserves

General maintenance of parks and reserves will continue with a focus on ensuring growth is maintained at an acceptable level.

Sports fields are receiving some spring renovation works to improve the quality of playing surfaces throughout the municipality.

Bridge Works

A number of bridges will require some minor rectification works over the coming period.

Planned Works

The following capital works are planned for the coming period

- Oatlands Aquatic Centre car-park finalise construction and landscaping;
- Repair various road pavements and drainage;
- Drainage and pavement repairs Woodsdale Road and York Plains Road;
- Undertake various bridge maintenance repairs;
- Kempton School crossing and associated works;
- Preparation Works for Council insitu- road stabilization programme;
- Commence construction of dog enclosure Kempton;
- Commence pole and light replacement works Kempton recreation ground.

QUESTIONS WITHOUT NOTICE TO MANAGER, INFRASTRUCTURE & WORKS

RECOMMENDATION

THAT the Infrastructure & Works Report be received and the information noted.

DECISION		
Councillor	Vote FOR	Vote AGAINST
Mayor A O Green		
Deputy Mayor E Batt		
Clr A Bantick		
Clr A E Bisdee OAM		
Clr K Dudgeon		
Clr D F Fish		
Clr R McDougall		

ENCLOSURE

Agenda Item 13.10.1

Capital Works Program 2022-2023 Projected Timelines as at 30 September 2022

Total Project 2022 20									123				
Project	Total Project Cost	\vdash		20				1 1 1 1					
•	(\$)	July	Aug	Sept	Oct	Nov	Dec	Jan	Feb	Mar	April	May	June
Roads Resheeting - Gravel Roads	500,000												
Oatlands - Inerlaken Road Resheeting 5km	100,000												
Mangalore - Blackbrush Road Resheeting 3km	50,531												
Elderslie - Bluff Road Resheeting 2km	30,000												
Bagdad - East Bagdad Road 1.5km	20,000												
Road Resealing - Sealed Roads	270,000								1				
Woodsdale - Woodsdale Road	50,000												
Parattah - Inglewood Road	130,000												
Road Reconstruction & Seal													
Campania - Native Corners Road (to complete section)	260,000												
Elderslie - Pelham Road (Stabilisation and drainage)	200,000												
Oatlands - South Parade (including Kerb, Channel and Footpath)	170,000												
Stonor - Stonor Road (stabilise - two sections)	245,000												
Woodsdale Road (Whitefoord - four sections)	255,000												
York Plains - York Plains Road A (pavement failures) (500 metres)	82,500												
York Plains - York Plains Road B (Starting 5km from Midland Hway)	130,000												
Construct & Seal (Unsealed Roads)													
Campania - Hall Street (Seal and stormwater upgrade)	70,000												
Mangalore - Ballyhooly Road (approx. 500 metres)	90,000												
Minor Seals													
Oatlands - Bentwick Street	40,000												
Dust Suppressants	37,777												
Junction / Road Realignment / Other													
Campania - Town gateway/Streetscape - pending outcome community consultation	40,000												
Campania - Estate Road (vicinity Mallow property)	49,000												
Campania - Main Intersection/Carpark Design Concept	50,000			Consu	Itation								
Campania - Reeve St / Clime Street (includes Footpath)	70,000												
Campania - Reeve St Junction/footpath/kerb & channel VRUP	200,000												
Colebrook - Junction Craigbourne Road and Colebrook Road	24,000												
Elderslie - Bluff Road Intersection Upgrade	150,000												
Elderslie - Elderslie Road Widening Investigation & Trial (Sth Blackbrush Rd)	40,000												
Elderslie - Pelham Rd / Clifton Vale Rd (junction upgrade)	65,000												
Mt Seymour - Junction Blackgate Road and Tunnack Road	24,000												
Oatlands - Hasting Street Junction	15,000												
Runnymede quarry - Rehabilitation	20,000												
Tea Tree - Grices Road (Tree removal, set-back of embankment, drainage)	15,000												
Tunnack - Link Road Landslip	25,000												
Bridges													
Interlaken Road (Dulv Rvlt - Bridge No 3861) - Widening	42,218												
Jones Road Broadmarsh (Jordan River - Bridge 5083) - Flood Damage	80,000												
York Plains Road (Kitty's Rivulet - Bride No 457)	60,000												

14. OPERATIONAL MATTERS ARISING (STRATEGIC THEME – GROWTH)

14.1 Residential

Strategic Plan Reference 2.1

Increase the resident, rate-paying population in the municipality.

Nil.

14.2 Tourism

Strategic Plan Reference 2.2

Increase the number of tourists visiting and spending money in the municipality.

Nil.

14.3 Business

Strategic Plan Reference 2.3

Increase the number and diversity of businesses in the Southern Midlands / Increase employment within the municipality / Increase Council revenue to facilitate business and development activities (social enterprise).

Nil.

14.4 Industry

Strategic Plan Reference 2.4

Retain and enhance the development of the rural sector as a key economic driver in the Southern Midlands / Increase access to irrigation water within the municipality.

15. OPERATIONAL MATTERS ARISING (STRATEGIC THEME - LANDSCAPES)

15.1 Heritage

Strategic Plan Reference - Page 22

- 3.1.1 Maintenance and restoration of significant public heritage assets.
- 3.1.2 Act as an advocate for heritage and provide support to heritage property owners.
- 3.1.3 Investigate document, understand and promote the heritage values of the Southern Midlands.

15.1.1 Heritage Project Program Report

AUTHOR: MANAGER HERITAGE PROJECTS (BRAD WILLIAMS)

DATE: 27 OCTOBER 2022

ISSUE

Report from the Manager, Heritage Projects on various Southern Midlands Heritage Projects.

DETAIL

During the past month, Southern Midlands Council Heritage Projects have included:

- Support & administration of the Artist in Residence Program. Fully booked until September 2023.
 - The September Artist was Carol Barnett. Carol was very engaging & involved in the community throughout her stay. As her paintings involved many layers of oil-based paint that needed to dry in between, her pieces were not complete for an exhibition. Carol will return to exhibit at a later date when the series (inspired by her stay) is complete. She will use the Supreme Court as her venue. Carol specialises in landscapes, particularly in capturing big sky moments.
 - The current Artist in Residence is Donna Caffrey. Donna's art practice involves study and playing with paint, clay, collage, textiles and threads. She combines different mediums and methods of presentation. Her current focus is mixed media collage using textiles and paper with an emphasis on sustainable practice.
 - "The tactile experience of clay, the tearing, cutting and laying of papers, the feel of fabric in my hand and meditative stitching takes me to my 'happy place'. Through these mediums I capture a time, a moment, images and feelings of a place and of my place in the world. Social comment, elements of space, horizons and distance variously appear in my work be they urban, rural or outer space. The face is a regular motif in my work. During the course of the residency I plan to delve in books, scrolls and wall hangings in a mixed media fabric format.

- At the same time as I undertake my residency a friend will be undertaking a residency in Iceland. We plan to record our experiences in a blog "Poles Apart" which will be hosted by Charles Sturt University. We be inviting others to respond to it including members of the Oatlands community and the artists and the community in Iceland where my fiend will be. This will be used as basis of a further exhibition and those who followed the blog will be invited to participate using mediums of their choice. The exhibition will take place in a venue in Albury/Wodonga and I hope to host a virtual exhibition on my website."
- o Donna opens the studio to the public every Thursday Saturday 11am-3pm.
- An invitation has been extended to all Councillors & staff to Donna's upcoming exhibition & her thank you drinks & nibbles being held on the evening of Thursday 27th October - Abstractions and Distractions - Mixed media works with a focus on textiles and threads
 - Wednesday 26 October, 11.30 am 3 pm
 - Thursday 27 October, 11.30 am 3 pm and 5.30 pm 7.00pm
- Participation in the Arts Advisory Committee meeting and review of strategic plans associated with the committee.
- Survey has been completed of the Roche Hall and Council Chambers sites. Extant recording of the buildings is forthcoming as the base planning document for a range of initiatives (e.g. access upgrade etc.).
- Finalising draft Tasmanian Heritage Register datasheet for Melton Mowbray Hotel/Trough with Heritage Tasmania. Survey of land has been done in preparation for development application pending final stakeholder consultation in November.
- Development of a 'Performing Artist in Residence' program complementary to the Artist in Residence Program.
- Finalising a display on Oatlands Recreational History for installation in the new aquatic centre.
- Continued 'Oatlands True Crime' series in conjunction with MidFM.
- Assistance with design process for Callington park toilets.
- Further reconnaissance work on streetscape analysis leading into the design guidelines pursuant to the Oatlands Structure Plan.
- Oatlands Supreme Court House lighting upgrade is complete.
- The Court House will be the venue for the second AUSTA Chamber Music Day on October 30th, 9-4pm. This will be advertised through social media.
- A promotional segment on the Oatlands Key system was filmed for The Today Show, which unfortunately appears to have landed on the cutting-room floor.
- Brad has been on leave for most of October.

RECOMMENDATION

THAT the Heritage Projects Report be received and the information noted.

DECISION		
Councillor	Vote FOR	Vote AGAINST
Mayor A O Green		
Deputy Mayor E Batt		
Clr A Bantick		
CIr A E Bisdee OAM		
Clr K Dudgeon		
Clr D F Fish		
Clr R McDougall		

15.2 Natural

Strategic Plan Reference - page 23/24

3.2.1 Identify and protect areas that are of high conservation value.3.2.2 Encourage the adoption of best practice land care techniques.

15.2.1 NRM Unit – General Report

AUTHOR: NRM PROGRAMS MANAGER (MARIA WEEDING)

DATE: 18 OCTOBER 2022

ISSUE: Southern Midlands NRM Unit Monthly Report.

DETAIL

- The information brochure for Lake Dulverton has been finalised and has been sent to the printer. 1500 copies being printed. Should be printed by mid-November.
- Helen, Maria and Mary worked with some Lake Dulverton Committee members to clean up and remove some fallen tree limbs at the Flax Mill site on the foreshore of Lake Dulverton. A considerable amount of work was undertaken to tidy up the native tree plantations in the area.
- Helen, Maria and Mary placed logs (Used power poles) on the edge of Mahers Point to prevent traffic from driving on to the point. The poles were donated and transported to the site by Don Fish. This work derived a decision from the recent meeting of the Lake Dulverton & Callington Park Management Committee.
- Maria has been working with Tas Irrigation in regard to the water supply arrangements between Tas Irrigation and Southern Midlands Council.
- Helen and Mary spent quite some working to control boxthorn at the Kempton Recreation Ground. There is probably one more day of work to complete the task.
- Maria continues to be busy with sorting Building and Plumbing approvals for the Mt Pleasant Recreation Ground change room upgrade project. The Bushfire Hazard Management Plan and an Emergency Management Plan has been approved by the Tas Fire Service. The Certificate of Likely Compliance and a suite of other permits have been issued. Work on the change rooms is expected to commence in the next week to ten days.
- Maria has been working with Duo Designs, Council's Heritage Dept, Tas Water and planners in regard to the toilet block proposed for Callington Park.
- Helen completed the changes and update to the Dulverton Walkway brochure. The revised edition is due to go on to the Council web site.
- Maria has been speaking with some community members re concerns over wildlife on the lake foreshore. There has been some concern expressed by the community about wildlife being recently hit by traffic, mainly as a result of speeding motorists.

Weeds Officer Report for the period Tuesday 20th September – Monday 17th October 2022 is as follows:

Enquiries/feedback

2 (Whiteweed)

No feedback from any of the Paterson's curse mailouts.

Site visits

Total = 7

Mounds at the rear of Kempton recreation ground; assisted HG with boxthorn control. One more session should complete boxthorn control. On a separate day, 9 natives were planted (infill) at the southern end. Plantings from earlier in the season are looking good.

Visited three sites in Tunbridge and supplied Whiteweed control/education materials.

Spent some time surveying the Oatlands tip site and made a map of weeds there for future control. Discovered a previously unknown patch of Amsinckia at the top of the rubble pile. This infestation has been entirely hand-pulled and will be monitored for seedling growth going forward.

Spent some time cutting and swabbing broom close to native plants along Des' Bank (Dulverton Track). Helped out with small burns at three spots to clean up branches from previous weed control sessions.

Assisted with the clean up of a number of dead banksias and dead tree limbs at the Flax Mill.

Communication

Received my official Weed Inspector's card from Department of Natural Resources and Environment.

Accepted invitation to attend a meeting of the Weeds Action Fund sub-committee of the Coal River Products Association on 24th October.

A Paterson's curse mailout sent to an address in Dysart, and one regarding Whiteweed to an address in Tunbridge.

Liaising with Adam Muyt (Invasive Grasses Project officer with Biosecurity Tasmania) to tour a number of properties on 8th November looking for and/or at Chilean Needle grass, African lovegrass and Serrated tussock in northern areas of SMC.

Related and extra-curricular activities

Assisted with planting another couple of rows of Blackwoods around the new pool tanks opposite the end of Wellington Street, Oatlands. This planting is now completed and I will be starting weed control (mainly Twitch) next month to give the trees the best chance of survival.

In my own time and with a lot of my own materials, assisted a Tunbridge resident with weed control prior to us planting 19 trees along the boundary of their large block. I grew all the trees and made 9 of the tree guards from wire salvaged from the tip!

Research

Perused the Tasmanian Weeds Facebook page to see what's happening with weed spotters around the state.

Working through a few issues interfacing with the Natural Values Atlas.

Researching White Weed information for distribution to landholders.

Roadside weeds data base

The first suite of roadside data (226 waypoints) has been uploaded into Spectrum Spatial. A further 56 ready to go.

RECOMMENDATION

THAT the NRM Unit Report be received and the information noted.

DECISION								
Councillor	Vote FOR	Vote AGAINST						
Mayor A O Green								
Deputy Mayor E Batt								
Clr A Bantick								
Clr A E Bisdee OAM								
Clr K Dudgeon								
Clr D F Fish								
Clr R McDougall								

Southern Midlands Council

Agenda – 26th October 2022

15.3 Cultural

Strategic Plan Reference 3.3

Ensure that the cultural diversity of the Southern Midlands is maximised.

Nil.

15.4 Regulatory (Development)

Strategic Plan Reference 3.4

A regulatory environment that is supportive of and enables appropriate development.

Nil.

15.5 Regulatory (Public Health)

Strategic Plan Reference 3.5

Monitor and maintain a safe and healthy public environment.

15.6 Regulatory (Animals)

Strategic Plan Reference 3.6

Create an environment where animals are treated with respect and do not create a nuisance for the community

15.6.1 Animal Management Report

AUTHOR: ANIMAL MANAGEMENT OFFICER (RACHEL COLLIS)

DATE: 19 OCTOBER 2022

Enclosure(s):

Animal Management Statement 2022

ISSUE

Consideration of the Animal Management/Compliance Officer's report for October2022

The purpose of the report is twofold:

- 1. To inform Council and the Community of infringements issued by Council Officers in relation to Animal Management for the period October; *and*
- 2. Provide a brief summary of actions and duties undertaken by Council Officers in relation to animal management.

This in turn informs the community of the requirements and expectations of the Council to uphold and enforce the relevant legislation. This reminds Council and the community of the importance of responsible ownership of animals.

The infringements detailed in this report were all issued under the *Dog Control Act 2000*.

Resource Sharing

Southern Midlands Council currently provide Animal Management services to the Central Highlands Council through resource sharing arrangements. Jobs of note are itemised in the enclosed statement.

INFRINGEMENT DETAILS:

3/10/22 - Dog at large, Tunbridge area

12/10/22 - Dog attacking causing serious injury or death, Parattah area

12/10/22 - Dog attacking causing serious injury or death, Bagdad area

19/10/22 - Dog at large, Bagdad area

19/10/22 - Dog at large, Bagdad area

19/10/22 - Dog attacking non-serious injury, Bagdad area

ATTACK DETAILS:

30/9/2022 – Attack on sheep – Dogs euthanised by farmer and infringement issued

6/10/22- Attack on an alpaca – Infringement issued

10/10/22 - Attack on cyclist - Insufficient evidence provided to issue infringements

Dog attacked another dog – follow on from last report, dog has been euthanised and infringement issued

THAT the Animal Management report be received and the information noted.

DECISION							
Councillor	Vote FOR	Vote AGAINST					
Mayor A O Green							
Deputy Mayor E Batt							
Clr A Bantick							
Clr A E Bisdee OAM							
Clr K Dudgeon							
Clr D F Fish							
Clr R McDougall							

ENCLOSURE

Agenda Item 15.6.1

YTD ANIMAL MANAGEMENT STATEMENT

January - October 2022

DOG IMPOUNDS	RECLAIMED	ADOPTED/DOGS HOME	EUTHANISED	OTHER IMPOUNDS
30	22	5	3	5 sheep

JOBS ATTENDED October 2022

DOGS AT LARGE	DOG ATTACKS	DOG BARKING	DOG GENERAL
4	3		11
NEW KENNEL LICENCES	WELFARE	STOCK	OTHER
2 approved	2	4	

REGISTERED DOGS: 1714 Registered

KENNEL LICENCES: 60
INFRINGEMENTS ISSUED: 6

15.7 Environmental Sustainability

Strategic Plan Reference 3.7

Implement strategies to address the issue of environmental sustainability in relation to its impact on Councils corporate functions and on the Community.

16. OPERATIONAL MATTERS ARISING (STRATEGIC THEME - COMMUNITY)

16.1 Community Health and Wellbeing

Strategic Plan Reference 4.1

Support and improve the independence, health and wellbeing of the Community.

Nil.

16.2 Recreation

Strategic Plan Reference 4.2

Provide a range of recreational activities and services that meet the reasonable needs of the community.

Nil.

16.3 Access

Strategic Plan Reference 4.3

Continue to explore transport options for the Southern Midlands community / Continue to meet the requirements of the Disability Discrimination Act.

Nil.

16.4 Volunteers

Strategic Plan Reference 4.4

Encourage community members to volunteer.

Nil.

16.5 Families

Strategic Plan Reference 4.5

Ensure that appropriate childcare services as well as other family related services are facilitated within the community / Increase the retention of young people in the municipality / Improve the ability of seniors to stay in their communities.

Nil.

16.6 Education

Strategic Plan Reference 4.6

Increase the educational and employment opportunities available within the Southern Midlands

16.7 Capacity & Sustainability

Strategic Plan Reference 4.7

Build, maintain and strengthen the capacity of the community to help itself whilst embracing social inclusion to achieve sustainability.

Nil.

16.8 Safety

Strategic Plan Reference 4.8

Increase the level of safety of the community and those visiting or passing through the municipality.

Nil.

16.9 Consultation & Communication

Strategic Plan Reference 4.8

Improve the effectiveness of consultation & communication with the community.

17. OPERATIONAL MATTERS ARISING (STRATEGIC THEME - ORGANISATION)

17.1 Improvement

Strategic Plan Reference 5.1

Improve the level of responsiveness to Community & Developer needs / Improve communication within Council / Improve the accuracy, comprehensiveness and user friendliness of the Council asset management system / Increase the effectiveness, efficiency and use-ability of Council ICT systems / maintain the Business Process Improvement & Continuous Improvement framework

Nil.

17.2 Sustainability

Strategic Plan Reference 5.2

Retain corporate and operational knowledge within Council / Provide a safe and healthy working environment / Ensure that staff and elected members have the training and skills they need to undertake their roles / Increase the cost effectiveness of Council operations through resource sharing with other organisations / Continue to manage and improve the level of statutory compliance of Council operations / Ensure that suitably qualified and sufficient staff are available to meet the Communities need / Work co-operatively with State and Regional organisations / Minimise Councils exposure to risk / Ensure that exceptional customer service continues to be a hallmark of Southern Midlands Council

Nil.

17.2.1 Tabling of Documents

Nil.

17.2.2 Elected Member Statements

An opportunity is provided for elected members to brief fellow Councillors on issues not requiring a decision.

17.2.3 Local Government Shared Services – Quarterly Update – Information Only

AUTHOR: FINANCE OFFICER (MANDY BURBURY)

DATE: 17 OCTOBER 2022

Enclosure(s):

Shared Services Report – Southern Midlands Council – July - September 2022

ISSUE

To inform Council of the Common Services Joint Venture activities for the period July to September 2022.

BACKGROUND

There are seven existing members of the Common Services Joint Venture Agreement, with two other Council's participating as non-members.

Members: Brighton, Central Highlands, Glenorchy, Huon Valley, Sorell, Southern Midlands and Tasman.

Council now include a standard internal report for Council's information on SMC hours on a quarterly basis.

DETAIL

Refer to the enclosed summary of services provided by and provided to the Southern Midlands.

RECOMMENDATION

THAT the information be received.

DECISION							
Councillor	Vote FOR	Vote AGAINST					
Mayor A O Green							
Deputy Mayor E Batt							
Clr A Bantick							
Clr A E Bisdee OAM							
Clr K Dudgeon							
Clr D F Fish							
Clr R McDougall							

ENCLOSURE

Agenda Item 17.2.3

2022/23 Shared Services Report to 30 September 2022

PROVIDED BY SOUTH Council	ERN MIDLANDS COUNCIL Fortnight Ending	Officer	Service Provided	Hours	Total Hour Sept 2022 Quarter
2.1.	Living and a coxed product account was the control of the control	D. Konstan	Discoule Assessing	10.5	50500 F000 505 C
Brighton Council	03.07.22 17.07.22	P Krause P Krause	Planning Compliance	16.5 15.75	
	31.07.22	P Krause	Planning Compliance Planning Compliance	8.25	
	14.08.22	P Krause P Krause	Planning Compliance	16.5	
	28.08.22	P Krause	Planning Compliance	16.5	
	11.09.22	P Krause	Planning Compliance	8.25	
	25.09.22	P Krause	Planning Compliance	16.5	
			•		98.25
Central Highlands	03.07.22	L Brown	Regulatory	10.5	
		D Mackey	Regulatory	19	
		J Tyson	Regulatory	3	
		R Collis	Animal Control	3	
	17.07.22	L Brown	Regulatory	15	
		D Mackey	Regulatory	21	
	31.07.22	L Brown	Regulatory	5.5	
	31.07.22				
		D Mackey	Regulatory	17	
		R Collis	Animal Control	2.5	
		D Dwyer	Animal Control	2.5	
	14.08.22	L Brown	Regulatory	4	
		D Mackey	Regulatory	18	
	28.08.22	L Brown	Regulatory	14	
		D Mackey	Regulatory	11	
	11.09.22	L Brown	Regulatory	18	
		D Mackey	Regulatory	14	
	25.09.22	L Brown	Regulatory	4	
	20.00.22	J Tyson	Regulatory	15	
		D Mackey	Regulatory	27	
		Dividence	regulatory	24	224
Derwent Valley	03.07.22	D Mackey	Regulatory	2	
•	14.08.22	D Mackey	Regulatory	1	
		B Williams	Heritage	2	
CORPOR HADRAIT MAIS BOTT	to Programming States	ACCUPATE STORY OF THE	(ALESS)	500	5
Henorchy	14.08.22	P Krause	Plumbing Surveying	1	
		S Mitchell	Plumbing Surveying	4	
	28.08.22	S Mitchell	Plumbing Surveying	2.5	
	11.09.22	S Mitchell	Plumbing Surveying	4.5	
					12
otal Hours Provided by So	uthern Midlands				339.25
PROVIDED TO SOUTH	ERN MIDLANDS COUNCIL				
Council	Fortnight	Officer	Service Provided	Hours	
Brighton	27.06.22 to 08.07.22	L Wighton	Development Engineering	4	
20 T 10 T 10 T	11.07.22 to 22.07.22	L Wighton	Development Engineering	4.5	
	25.07.22 to 07.08.22	L Wighton	Development Engineering	4.5	
	08.07.22 to 07.08.22	L Wighton	Development Engineering	3.75	
	00.07.22 (0 21.08.22				
		B Duffy	Permit Authority Plumbing	2.5	
	22.08.22 to 04.09.22	L Wighton	Development Engineering	8	
	05.09.22 to 18.09.22	L Wighton	Development Engineering	8.25	
					35.5

17.2.4 SMC External Grant Projects – Quarterly Update

Author: DEPUTY GENERAL MANAGER (ANDREW BENSON)

Date: 19 OCTOBER 2022

Enclosure:

Report to Council on Various SMC Grant Projects as at 30th September 2022

ISSUE

Council have a quite a number of external grants that are in various stages of implementation and it is meaningful to provide Council with a status report in respect of the external grants on a quarterly basis.

BACKGROUND

The application of grants is a major contributor to Council's infrastructure budget. Some grants are fully funded by the Grant body, for example 'election promises realised', others require part funding, i.e. Communities Sport & Recreation (Tasmanian State Government), with a minimum of 50% funding by Council, others require matching funding.

All Council Business Units are focused on bringing in funded projects that meet the objectives of the Strategic Plan and that add value to our Community. That way the budget goes further and we are able meet, to some extent the expectations of the Community.

DETAIL

This update is provided for Councillors information only and will be updated on a quarterly basis.

RECOMMENDATION

THAT Council receive and note the report.

DECISION		
Councillor	Vote FOR	Vote AGAINST
Mayor A O Green		
Deputy Mayor E Batt		
Clr A Bantick		
Clr A E Bisdee OAM		
Clr K Dudgeon		
Clr D F Fish		
Clr R McDougall		

ENCLOSURE

Agenda Item 17.2.4

Report to Council on Grant Funded Projects as at 30th September 2022

Project Title	Brief Description	Grant Body	Project Value Grant Funds	Project Value SMC Funds	Project Manager	Current Project Status (% complete)	Anticipated Completion Date	Remarks
Oatlands Aquatic Centre	Development of the proposed Aquatic Centre in Oatlands	Australian Government Tasmanian Government Station Child Care Centre Loan Funds by SMC	\$2,000,000 \$2,000,000 \$80,350	\$4,365,000	Tim Kirkwood (Project Financials) Andrew Benson (Project Delivery)	Design & Documentation completed, Tender awarded. Construction underway completion shortly	Changed again to the end of October 2022 for Practical Completion	Australian Government Grant Deed – Variation signed to include both \$1.50 million and \$0.5 million. Another Deed of Variation required by the State. VOS Constructions commencement on site 1st Feb 2021. Program monitoring meetings held now every week.
Mt Pleasant Recreation Ground – Change Room Upgrade	New change rooms including shower and unisex toilet facilities.	Department of Communities Tasmania, 2021- 22 Improving the Playing Field Southern Midlands Council Mt Pleasant Football Club Mt Pleasant Cricket Club	\$200,000 \$5,000 \$3,000	\$25,000	Maria Weeding	1%	Early 2023	Project start delayed 2 months due to late advice re a Bushfire Hazard Assessment and Emergency Mgmt Plan required. Both now completed. Building and Plumbing plans assessed. Permits still to be re- issued. Builder will likely start work week of 24 Oct 22, once permits approved.
South Central Sub-region – Workforce Development Coordinator Project	The submission of grant for a workforce coordinator for the Southern Midlands, Central Highlands, Brighton and Derwent Valley to (three year contract). The coordinator works	Tasmanian Community Fund	\$400,000 over three years	\$15,000	Andrew Benson	70%	July 2024	Contract targets of people to be employed are being significantly exceeded, plus working with schools and employers on a range of activities

Page | 1 of 7

Project Title	Brief Description	Grant Body	Project Value Grant Funds	Project Value SMC Funds	Project Manager	Current Project Status (% complete)	Anticipated Completion Date	Remarks
	under the guidance of an Advisory Board. This is a partnership with the three other Councils.							Project funding for a Jobs Hub for \$M1.625 by Tas State Government and the project will run until October 2024
Rejuvenation of the Runnymede Recreation Ground playing surface	Installation of a bore, pumps and 100,000 Itr tank, sprinklers and surface treatment	Major Sport & Rec Grants Program Communities Sport & Recreation (Tas Government Tas Fire Service Contribution SMC Community Small Grants Program	\$35,142 \$1,000	\$40,000 \$ 3,000 (from SMC Community Small Grants Program for Runnymede Cricket Club)	Andrew Benson	100%	December 2020	Acquittal submitted and awaiting State Government sign off
Elderslie Rd / Bluff Rd Junction Improvements	Junction Improvements	Blackspot Roads Program Department of State Growth	\$150,000		Andrew Benson	99%	August 2022	All works completed apart from landscaping and fencing
Southern Midlands Drought Weeds Grant 2020 – Support for Farmers	\$30,000 for on ground works, \$25,000 for wages.	State Government of Tasmania	\$55,000	\$0	Mary Smyth Weeds Officer and Maria Weeding	80%	2023	More on ground work to be planned.
Reeve St / Native Crns Rd Junction plus carpark at Campania	Reeve Street Junction with Climie St plus carpark	Department of State Growth, under the Vulnerable Road User Program	\$200,000.00	\$50,000.00	Andrew Benson	10%	June 2023	Engineering Survey completed, Engineering Design commenced. TIA undertaken. Community consultation undertaken. Light redesign required.
Wombat Woodland Walk	Nature interpretation and adventure trail for	Healthy Tasmania Fund	\$29,250	\$10,000	Graham Green	80%	April 2023	All work complete except for rope bridge.

Project Title	Brief Description	Grant Body	Project Value Grant Funds	Project Value SMC Funds	Project Manager	Current Project Status (% complete)	Anticipated Completion Date	Remarks
	children at Chauncy Vale							
2019-20 Black Summer Bushfire Recovery Grants Program	Support impacted Communities – Refurbishment of the Broadmarsh Hall as a Emergency Management Recovery Centre	National Recovery and Resilience Agency	\$M1.55	Nil (In-kind)	Andrew Benson/ Donna Blackwell Broadmarsh Elderslie Progress Association (BEPA) Wendy Young (Project Finances)	3.5%	2024	SMC will work in partnership with the Broadmarsh/Elderslie Progress Assn Inc on this grant program to maximize the benefits to the Community. Grant Application successful.
2019-20 Black Summer Bushfire Recovery Grants Program	Support impacted Communities – Waste Water Reuse for Fire Services from the Oatlands Aquatic Centre	National Recovery and Resilience Agency	\$290,000	\$85,000 (from 2021/2022 budget)	Andrew Benson	100%	2024	SMC will provide a waste water reuse facility storing firefighting resource of 500,000lts to maximize the benefits and resilience of the Community. One month extension of time due to OAC being behind time. Deed of Variation required Grant Application successful.
Electric Vehicle ChargeSmart Grants – Fast Charging	The proposed charger will be capable of charging two cars simultaneously with up to 100 kW total capacity shared between the two	Tasmanian Climate Change Office - Department of Premier and Cabinet	\$45,000 (EHT to provide balance of approximately \$100,000 and undertake a	Nil The OAC Project had an allowance for the pre- provisioning of conduits for EV Charging	Andrew Benson / Clive Attwater (EHT)	75%	Sept 2022	A strategic alliance with Electric Highway Tasmania. Waiting for carpark to be completed all ready for installation, delay due to OAC behind time.

Page | 3 of 7

Project Title	Brief Description	Grant Body	Project Value Grant Funds	Project Value SMC Funds	Project Manager	Current Project Status (% complete)	Anticipated Completion Date	Remarks
	vehicles. This offers a faster charging rate than typical 50kW. Location at the OAC.		lease with SMC on the two spaces in the OAC)					Grant Application successful.
Premier's Fund for Children and Young People	Equipment for the Oatlands Aquatic Centre	Department of Premier & Cabinet	\$50,000	Nil	Adam Briggs	20% Equipment side of the funding has been delivered, with the program side to be completed in 2023.	October 2023	Letter from the Premier received on 14 th July 2022 advising success
Come on, DIVE into Southern Midlands	An event at the Oatlands Aquatic Centre	Sports Australian	\$6,000	Nil	Adam Briggs	70% All the speakers and packs are organised and the event will take place on the 12th November.	December 2022	13.04.22 - Advised that the Grant has been successful
Encouraging Active Ageing	Ageing members of our community activity program	Foundation for Rural & Regional Renewal	\$10,000	Nil	Wendy Young	50%	June 2023	Letter from the FRRR received on 20th June 2022 advising success

Project Title	Brief Description	Grant Body	Project Value Grant Funds	Project Value SMC Funds	Project Manager	Current Project Status (% complete)	Anticipated Completion Date	Remarks
			COMPLE	TED PROJEC	CTS			
Lake Dulverton Conservation Area Walkway Upgrade Project	New path from High Street along foreshore to stop over area. Upgrade of existing path from Aquatic building to just past school. Total distance 1500M approx	Community Development Grant Australian Government (Election Commitment)	\$ 220,000		Maria Weeding	100%	20 April 2022.	Completed. Letter from Aust Govt – 14 th May 2022 advising that the final report accepted and grant acquitted.
Campania Bush Reserve Shared Pathway	Widening the 650m walking track within the Reserve. Pathway surface is to be upgraded to polymer hardened aggregate gravel.	Community Development Grant Australian Government (Election Commitment) and Southern Midlands Council	\$100,000		Jack Lyall (Helen Geard)	100%	June 2021	Completed.
Kempton Town Development Project	Alteration to Victoria Memorial Hall entrance and landscaping forecourt area. Clock tower – lettering works as required.	Community Development Grant Australian Government (Election Commitment) and Southern Midlands Council	\$75,000	\$25,000	Maria Weeding	100%	1 st October 2021	Completed. Letter from Aust Govt – 5 Jan 2022 advising that the final report accepted and grant acquitted.
Oatlands Destination Playground.	Upgrade of the playground and adjacent ground area (including installation of underground watering system) at Callington Park	Community Development Grant Australian Government (Election Commitment)	\$ 500,000	\$7,400	Maria Weeding	100%	Feb 2021	Completed

Project Title	Brief Description	Grant Body	Project Value Grant Funds	Project Value SMC Funds	Project Manager	Current Project Status (% complete)	Anticipated Completion Date	Remarks
Mt Pleasant Recreation Ground Facilities Upgrade	Addition of a new unisex toilet block to existing club rooms (3 toilets including D/A toilet)	Australian Govt. Dept of Industry, Innovation and Science- Stronger Communities Program Round 5	\$20,000	\$78,000	Maria Weeding	100%	Dec 2020	Completed
Chauncy Vale Wildlife Sanctuary Pedestrian Bridge Project	Design and construction of two (2) pedestrian bridges across the Browns Cave Creek. The bridges allow for a permanent, safe and pleasant crossing of the creek as part of the overall walking track(s).	Community Development Grant Australian Government (Election Commitment)	\$55,000	Nil	Graham Green	100%	Sept 2020	Completed.
Day Dawn Creek Riparian Rehabilitation	Erosion control, bank stabilization and vegetation plantings for improved biodiversity and ground stability in vicinity of the "Day Dawn Creek".	Communities Environment Program (Australian Government)	\$15,000	Nil	Graham Green	100%	June 2021	Completed
Mangalore Recreation Ground Twin Arenas Project	Two new arenas for the pony clubs that call Mangalore Rec Grd home	Major Sport & Rec Grants Program Communities Sport & Recreation (Tas Government	\$36,784		Andrew Benson	100%	Completed	Grant acquitted
Kempton Medical and Community Centre	Conversion of the former Principal's Residence and establishment of car parking	Department of Communities (Tas) Election Commitment	\$75,000	\$25,000	Tim Kirkwood / Andrew Benson	100%	Completed	Grant Acquittal Received from Tas Audit Office

Page | 6 of 7

Project Title	Brief Description	Grant Body	Project Value Grant Funds	Project Value SMC Funds	Project Manager	Current Project Status (% complete)	Anticipated Completion Date	Remarks
Oatlands Underground Power Project	Undergrounding the overhead power cable on the Esplanade and Barrick Street	Community Development Grant Australian Government (Election Commitment)	\$250,000		Andrew Benson	100%	Completed	Acquittal submitted and Australia Government have signed off. Project Completed
Broadmarsh Streetscape Project	Construction of footpath and bridge construction as well as traffic calming within the Broadmarsh Village	Community Development Grant Australian Government (Election Commitment)	\$230,000		Andrew Benson	100%	Completed	Acquittal submitted and Australia Government have signed off. Project Completed
Kempton Skate Park Facility	Green Pond Progress Assn applied for funding with TCF and Council contributed \$5,000	Tasmanian Community Fund	\$50,000 (Administered by the GPPA)	\$5,000	A Benson	100%	June 2022	Construction completed of the Skate Board structure by the Contractor. Project Completed
Tunbridge Community Hall – Repair Works	Repair works following vehicle damage.	DPAC (Local Government Division)	\$17,500	\$12,500	Tim Kirkwood	100%	Dec 2021	Final acquittal of Grant submitted. Project Completed
			UNSUCCESSFU	L GRANTS APPL	LICATIONS			
Improving the Playing Field	New Practice Cricket Nets and upgrading of toilets to comply with DDA requirements at Kempton Rec Grd	Department of Communities (Tas)	\$156,605	\$27,636	Wendy Young	0%	Dec 2023	Covered off in the Master Plan for the Kempton Rec Grd. Grant Application submitted but unsuccessful

17.3 Finances

Strategic Plan Reference 5.3

Community's finances will be managed responsibly to enhance the wellbeing of residents / Council will maintain community wealth to ensure that the wealth enjoyed by today's generation may also be enjoyed by tomorrow's generation / Council's financial position will be robust enough to recover from unanticipated events, and absorb the volatility inherent in revenues and expenses.

17.3.1 Monthly Financial Statement

(Period ending 30 September 2022)

AUTHOR: FINANCE OFFICER (MANDY BURBURY)

DATE: 14 OCTOBER 2022

ISSUE

Provide the Financial Report for the period ending 30th September 2022.

BACKGROUND

The Operating Expenditure Report includes a Year To Date (YTD) Budget Column, with variations (and percentage) based on YTD Budgets.

Note: Depreciation is calculated on an annual basis at the end of the financial year. The budget and expense for depreciation are included in the June period.

DETAIL

The enclosed Report incorporates the following: -

- Statement of Comprehensive Income 1 July 2022 to 30 September 2022.
- Operating Expenditure Report 1 July 2022 to 30 September 2022.
- Capital Expenditure Report 1 July 2022 to 30 September 2022.
- Cash Flow Statement 1 July 2022 to 30 September 2022.
- Rates & Charges as at 17 October 2022.

OPERATING EXPENDITURE (OPERATING BUDGET)

Overall operating expenditure to end of August was \$2,220,045 which represents 96.8% of the Year to Date Budget.

Whilst there are some variations within the individual Program Budgets (refer following comments), expenditure is consistent with the Budget.

Strategic Theme - Infrastructure

Sub-Program – Roads - expenditure to date (\$394,931 – 127.28%). Additional expenditure relates largely to the works program concentrating on general maintenance prior to the start of our roads capital works program, when we anticipate the level of operating expenditure to reduce.

Sub-Program – Buildings (Public Toilets) - expenditure to date (\$25,449 – 112.02%). Expenses are higher than budget due to engaging external contactors to carry our cleaning and maintenance when required. It is a relatively minor budget and will be monitored.

Strategic Theme - Growth

Sub-Program – Business - expenditure to date (\$117,215 – 172.33%). Additional expenditure relates to private works. The additional expense will be offset by an increase in private works income.

Strategic Theme - Landscapes

Nil.

Strategic Theme – Community

Nil.

Strategic Theme – Organisation

Nil.

CAPITAL EXPENDITURE PROGRAM

Capital Expenditure Projects are colour coded to signify the grant program and show the completion deadlines. A legend of the colour coding is as below:

Legend – Completion Deadlines for Grant funded projects

Roads to Recovery	It is the Government's intention that the full allocation is budgeted and spent in the year allocated				
Local Road and Community Infrastructure (LRCI) Phase 3	To be completed by 30 June 2023 (use or lose)				
Other Specific Purpose Grants	Completion date as per grant deed or approved extension date				

RECOMMENDATION

THAT the Financial Report be received and the information noted.

DECISION		
Councillor	Vote FOR	Vote AGAINST
Mayor A O Green		
Deputy Mayor E Batt		
Clr A Bantick		
Clr A E Bisdee OAM		
Clr K Dudgeon		
Clr D F Fish		
Clr R McDougall		

STATEMENT OF COMPREHENSIVE INCOME for the period 1 July 2022 to 30 September 2022

	Annual Budget S	Year to Date as at 30 September \$	%	Comments
Income				
General rates	6,405,004	6,300,299	98.4%	Includes Interest & Penalties on rates
User Fees (refer Note 1)	1,094,687	288,316	26.3%	Includes Private Works
Interest	48,000	55,954	116.6%	
Government Subsidies	69,838	750	1.1%	Heavy Vehicle Licence Fees, Road Rescue MAIB reimbursements & Interest Subsidy
Contract Income	0	0		
Other (refer Note 2)	232,400	103,973	44.7%	Includes TasWater Distributions
Sub-Total	7,849,929	6,749,292	86.0%	
Grants - Operating	3,785,930	356,765	9.4%	
Total Income	11,635,859	7,106,056	61.1%	
Expenses				
Employee benefits	-4,802,251	-1,045,566	21.8%	Less Roads - Resheeting (Capitalised)
Materials and contracts	-3,432,747	-1,101,695	32.1%	Less Roads - Resheeting (Capitalised), Includes Land Tax & Private Works
Depreciation and amortisation	-3,521,000	-885,060	25.1%	Percentage Calculation (based on year-to-date)
Finance costs	-58,919	-3,244	5.5%	Interest
Contributions	-258,156	-64,539	25.0%	Fire Service Levies
Other	-154,951	-37,013	23.9%	Audit Fees and Councillor Allowances
Total expenses	-12,228,024	-3,137,116	25.7%	
Surplus (deficit) from operations	-592,165	3,968,940	-670.2%	
Grants - Capital (refer Note 3)	3,795,990	952,099	25.1%	
Contributions - Natural Disaster Relief Fund	80,000	0		
Sale Proceeds (Plant & Machinery)	0	53,636		
Sale Proceeds (Land)	0	0		
Sale Proceeds (Other Assets)	0	780		Includes used wheelie bins & sale of Mill assets
Net gain / (loss on disposal of non-current assets)	0	0		
Surplus / (Deficit)	3,283,825	4,975,455	151.5%	

STATEMENT OF COMPREHENSIVE INCOME for the period 1 July 2022 to 30 September 2022

	Annual Budget	Year to Date as at 30 September		Comments
	\$	\$	%	
NOTES	1010.0	****		
1. Income - User Fees (Budget \$681,158) includes:				
- All other Programs	795,241	158,565	19.9%	
- Private Works	299,446	77,216	25.8%	
- HBS interest on New Business Funds (since 30.08.2010)	0	52,535		
	1,094,687	288,316	26.3%	
2. Income - Other (Budget \$86,000) includes:				
- Tas Water Distributions	182,400	38,000	20.83%	
- Public Open Space Contributions	50,000	50,000	100.00%	
- "Gardeners of 7120" Donation for seating on High Street	0	2,720		
- Donations to Kempton Recreation Ground	0	210		
- Donations for use of recreation facilities	0	175		Including Blue Gum Rovers
- Worker's Comp. Wage Reimbursement	0	12,868		
=	232,400	103,973	44.7%	
3. Grants - Capital (Budget includes):				
- Roads To Recovery	665,531	35,000	5.26%	
- LRCI - Phase 3 (Total \$1,331,062)	1,088,402	665,531	61.15%	\$1,331,062 Projects to be completed by 30.06.23
- LRCI - Rural & Remote Roads (Total \$5,346,180)	1,069,236	0	0.00%	
- Comm Dev Grant - Oatlands Aquatic Centre (\$500K)	500,000	0	0.00%	
- Dept of Communities Tas (Levelling the Playing Field)	234,000	0	0.00%	
- Aust Govt - Black Summer Bushfire Recovery Grant	238,821	208,968	87.50%	
- ChargeSmart (Second instalment)	0	36,000		
- Mens Shed Grant (Shipping Container)	0	6,600		
_	3,795,990	952,099	25.08%	
4. Grant - Operating (Budget \$3,564,167) includes:				
Operating Grants				
- FAGS 2022/23	3,785,930	304,265	8.0%	
- FAGS 2023/24	0	0		2023/24 Payment in Advance
- Communities for Children - School Holiday Program	0	2,500		
- Dept. Premier & Cabinet - Splash-in Good Fun Program	0	50,000		
_	3,785,930	356,765	9.4%	

SOUTHERN MIDLANDS COUNCIL: OPERATING EXPENDITURE 2022/23 SUMMARY SHEET

PROGRAM	YTD ACTUAL (as at 30 Sept 22)	YTD BUDGET (as at 30 Sept 22)	YTD VARIANCE	YTD %	FULL YEAR BUDGET - REVISED INC. GRANTS & OTHER
INFRASTRUCTURE	esuperpresents	Electronic Section 1	3	\$4000 TO CO CO CO	VIOLENCE MODELS
Roads	394,931	310,277	-84,654	127.28%	3,317,298
Bridges	4,261	5,622	1,361	75.80%	448,063
Walkways	50,034	58,652	8,618	85.31%	239,610
Lighting	13,274	20,377	7,103	65.14%	81,506
Public Toilets	25,449	22,718	-2,731	112.02%	80,478
Sewer/Water	7	1	200	20.023	7.00
Stormwater	1,658	6,987	5,329	23.73%	81,948
Waste	217,985	225,048	7,063	96.86%	1,217,693
Information, Communication				-	-
INFRASTRUCTURE TOTAL:	707,594	649,682	-57,912	108.91%	5,466,596
GROWTH					
Residential	₩.			*	
Tourism	21,534	24,650	3,116	87.36%	42,200
Business	117,215	68,016	-49,199	172.33%	272,063
Industry	- 2				
GROWTH TOTAL:	138,749	92,666	-46,083	149.73%	314,263
LANDSCAPES				\$ 2	
Heritage	93,141	115,981	22,840	80.31%	453,974
Natural	49,620	47,993	-1,627	103.39%	201,271
Cultural	-	4,875	4,875	0.00%	19,500
Regulatory - Development	158,310	240,556	82,246	65.81%	962,224
Regulatory - Public Health	1,654	5,625	3,971	29.41%	22,500
Regulatory - Animals	32,626	30,352	-2,274	107.49%	115,386
Environmental Sustainability		2,500	2,500		10,000
LANDSCAPES TOTAL:	335,351	447,882	112,531	74.87%	1,784,855
COMMUNITY	ĺ				Ĩ.
Community Health & Wellbeing	83,622	84,682	1,061	98.75%	315,178
Recreation	149,886	201,092	51,206	74.54%	954,884
Access				-	-
Volunteers	1,237	3,750	2,514	32.97%	45,000
Families	2,589	6,625	4,036	39.08%	11,500
Education	<u> </u>	12	12	20	**
Capacity & Sustainability	24,646	22,451	-2,194	109.77%	54,405
Safety	3,687	9,925	6,238	37.15%	39,700
Consultation & Communication	2,217	4,325	2,108	51.26%	17,300
LIFESTYLE TOTAL:	267,883	332,850	64,967	80.48%	1,437,967
ORGANISATION					
Improvement	17,770	19,519	1,749	91.04%	72,642
Sustainability	645,646	641,313	-4,332	100.68%	2,809,812
Finances	107,052	109,222	2,170	98.01%	341,888
ORGANISATION TOTAL:	770,468	770,054	-414	100.05%	3,224,342
TOTALS	\$2,220,045	\$2,293,134	\$73,089	96.8%	\$12,228,023

As at 30 Septemb	2022	BUDGET \$	EXPENDITURE \$	BALANCE COMMENTS	COMPLETION DEADLINE
NFRASTRUCTURE			-	*	24 - 10 - 10 - 10 - 10 - 10 - 10 - 10 - 1
ROAD ASSETS					
Resheeting Program	Roads Resheeting	500,000	49,401	450,599	
	Oatlands - Interlaken Road Resheeting 5km	100,000	0	100,000 RTR	30 June 2023
	Mangalore - Black Brush Road Resheeting 3km	50,531	0	50,531 RTR	30 June 2023
	Elderslie - Bluff Road Resheeting 2km	30,000	0	30,000 RTR	30 June 2023
	Bagdad - East Bagdad Road 1.5km	20,000	0	20,000 RTR	30 June 2023
Reseal Program	Roads Reseal Program	270,000	0	270,000	
	Woodsdale - Woodsdale Road Reseal	50,000	0	50,000	
	Parattah - Inglewood Road Reseal	130,000	0	130,000 (RTR \$75K)	30 June 2023
		0			
Reconstruct & Seal	Campania - Native Corners Road (to complete section) Elderslie - Pelham Road (Stabilisation and drainage)	260,000 200,000	82,686 0	177,314 LRCI P3 200,000 LRCI P3	30 June 2023 30 June 2023
	Oatlands - South Parade (including Kerb, Channel and Footpath)	170,000	9,371	160,629 RTR 21/22 c/f WIP \$9,264 (RTR \$150K)	30 June 2022
	Stonor - Stonor Road (stabilise - two sections)	245,000	0	245,000 LRCI P3	30 June 2023
	Woodsdale Road (Whitefoord - four sections)	255,000	0	255,000 RTR	30 June 2023
	York Plains - York Plains Road A (pavement failures) (500 metres)	82,500	0	82,500 LRCI P3 c/f	30 June 2023
	York Plains - York Plains Road B (Starting 5km from Midland Hway)	130,000	0	130,000 LRCI P3	30 June 2023
Construct & Seal	Campania - Hall Street (Seal and stormwater upgrade)	70,000	0	70,000 RTR	30 June 2023
(Unsealed Roads)	Mangalore - Ballyhooly Road (approx. 500 metres)	90,000	0	90,000 LRCI P3 - \$50K	30 June 2023
	Oatlands - Interlaken Road (Year 1/3 - Total contribution \$300K)	1,169,236	0	1,169,236 Remote Roads - \$1,069,236 of \$5,346,1	80 30 June 2026
Minor Seals (New)	Dust Suppressants	40,000	0	40,000	
	Oatlands - Bentwick Street	37,777	0	37,777 LRCI P3 - \$17,777	30 June 2023

78		BUDGET \$	EXPENDITURE \$	BALANCE \$	COMMENTS	COMPLETION DEADLINE
		0		0		
Other	Campania Structure Plan - Town gateway and Streetscape	40,000	0	40,000		
	Campania - Estate Road (vicinity Mallow property)	49,000	13,544	35,456 Budg	get c/f WIP \$13,544	
	Campania - Main Intersection/Carpark Design Concept	50,000	0	50,000 Budg	get c/f	
	Campania - Reeve St / Clime Street (includes Footpath)	70,000	16,209	53,791 Budg	get c/f WIP 30/6/22 \$16,209	
	Campania - Reeve St Junction/footpath/kerb & channel	200,000	8,520	191,480 WIP	\$16,209 Vulnerable Road Users	31 March 2023
	Colebrook - Junction Craigbourne Road and Colebrook Road	24,000	0	24,000		
	Elderslie - Bluff Road Intersection Upgrade	150,000	131,103	18,897 WIP	\$130,674 Black Spot	21 May 2022
	Elderslie - Elderslie Road Widening Investigation & Trial (Sth Blackbrush Rd)	40,000	6,777	33,223 Budg	get c/f WIP \$6,777	
	Elderslie - Pelham Rd / Clifton Vale Rd (junction upgrade)	65,000	0	65,000 RTR		30 June 2023
	Mt Seymour - Junction Blackgate Road and Tunnack Road	24,000	0	24,000		
	Oatlands - Hasting Street Junction	15,000	959	14,041 Budg	get c/f WIP \$959	
	Runnymede quarry - Rehabilitation	20,000	12,045	7,955		
	Tea Tree - Grices Road (Tree removal, set-back of embankment, drainage)	15,000	0	15,000 Budg	get c/f	
	Tunnack - Link Road Landslip	25,000	107	24,893 Budg	get c/f WIP \$107	
	Woodsdale - Woodsdale Road Landslip	0	11,951	-11,951		
	-	4,687,044	342,673	4,344,371		
BRIDGE ASSETS	Interlaken Road (Dulv Rvit - Bridge No 3861) - Widening	42,218	67,095	-24,877 Budg	get c/f WIP \$53525	
	Jones Road Broadmarsh (Jordan River - Bridge 5083) - Flood Damage	80,000	3,302	76,699		
	York Plains Road (Kitty's Rivulet - Bride No 457)	60,000	92,826		get c/f WIP \$69,342	
		182,218	163,223	18,995	and the second s	

As at 00 deptem		BUDGET \$	EXPENDITURE \$	BALANCE \$	COMMENTS	COMPLETION DEADLINE
WALKWAYS	Footpaths - General Streetscapes	98,000	0	98,000 Budge	t \$84K c/f	
	Bagdad - East Bagdad Road	210,000	155,805	54,195 Budge	t c/f WIP \$151,524	
	Bagdad - Midland Highway - Walking Path Upgrade (500 metres)	100,000	0	100,000 Budge	t \$50K c/f	
	Campania - Reeve Street - Footpath through to Hall	30,000	0	30,000 Budge	t c/f	
	Kempton - Midlands Highway/Mood Food	147,565	0	147,565 \$147,5	65 Budget c/f	
	Kempton - Grange Road (Retaining Wall)	30,000	0	30,000		
	Kempton - Streetscape Plan - Footpath Renewal (southern end)	60,000	0	60,000 LRCI	² 3 c/f	30 June 2023
	Kempton - Main St, Sophia to Erskine (145m) - Footpath/kerb & gutter/stormwate	78,032	77,276	756 Budge	t c/f WIP \$58,404 /\$26K from	General Streetscapes
	Kempton - Old Huntinground Road (Footpath / School Crossing etc.)	80,000	8,391	71,609 Budge	t \$27K c/f WIP \$8,391	
	Melton Mowbray - Streetscape Works (Trough / Shelter etc)	30,000	5,318	24,682 Budge	t c/f WIP \$5318	
	Oatlands - Campbell Street (Footpath)	45,000	0	45,000		
	Oatlands - Stanley Street (Footpath -120 metre link)	25,000	0	25,000		
	Tunnack - Streetscape concept Plan	50,000	46,676	3,324 Budge	t c/f WIP \$42,970	
	_	983,597	293,466	690,131		
GHTING	Nil					
	_	0	0	0		
JBLIC TOILETS	Colebrook - History Room Toilets (Tiling etc.)	10,000	0	10,000		
	Campania - Flour Mill Park - Concrete Pathways/drainage/remove pavers	15,000	0	15,000 Budge	t c/f	
	General Public Toilets - Upgrade Program	20,000	0	20,000 Budge	t c/f	
	_	45,000	0	45,000		
RAINAGE	Kempton - Erskine Street - Stormwater Upgrade & Footpath	60,000		60,000		
	_	60,000	0	60,000		
ASTE	Wheelie Bins and Crates	5,000	0	5,000		
	Dysart WTS (Gates)	4,150	4,150	0		
	WTS Safety & Operational Improvements	20,850	0	20,850		
		30,000	4,150	25,850		
	-	00,000	4,100	20,000		

,		BUDGET \$	EXPENDITURE \$	BALANCE \$	COMMENTS	COMPLETION DEADLINE
GROWTH		2	-			
OURISM	Jericho - Memorial Avenue - Plaques (Stage 1 of 2 - \$20K per year)	20,000	0	20,000 Budge	et c/f	
	Kempton - Memorial Avenue Park - Interps (Stage 1 of 2 - \$20K per year)	19,545	155	19,390 Budge	et c/f WIP \$155	
	Oatlands Accommodation Facility	0	41,723	-41,723 WIP \$	40,373 (Offset by Barrack Street	Property)
		39,545	41,878	-2,333		
NDSCAPES						
RITAGE	Heritage Collections Store	10,000	3,700	6,300 Budge	et c/f WIP \$3,700	
	Kempton - Watch House (Heat Pump)	0	3,800	-3,800		
	Oatlands - Commissariat (Boundary Fence)	6,000	0	6,000 Budge	et c/f	
	Oatlands - Commissariat (Toilet Improvements)	0	5,222	-5,222 Contri	bution from Mission Australia	
	Oatlands Court House (Wall Stabilisation)	15,000	0	15,000		
	Oatlands - Gaol Aluminium Temporary Steps (Entrance)	3,500	0	3,500 Budge	et c/f	
	Oatlands Gaolers Residence (Ceiling Reinstatement)	5,000	0	5,000		
	Oatlands Gaolers Residence (Wingwall)	23,000	0	23,000 Budge	et \$15K c/f	
	Oatlands - Barrack Street Police House (Year 2/2 Budget of \$110K)	55,000	0	55,000 Budge	et c/f	
	Oatlands - Roche Hall Forecourt (Interps - Planning Condition of Approval)	40,000	0	40,000 Budge	et c/f	
	Oatlands Swimming Pool (Staged demolition)	200,000	0	200,000		
	Parattah - Railway Station -Shed for Gangers Trolley	2,000	0	2,000 Budge	et c/f	
		359,500	12,722	346,778		
TURAL	Chauncy Vale - Wombat Walk	39,250	27,278	11,972 Includ	es \$29,250 grant WIP 3\$24,547.	59 31 Dec 2022
	Chauncy Vale - Day Dawn Cottage Improvements	12,000	0	12,000		
	Municipal Area - Preventing Roadkill (Signs)	5,000	7,703	-2,703 Budge	et c/f WIP \$1,980	
		56,250	34,981	21,269		
LTURAL	Nil	0	0	0_		
		0	0	0_		
EGULATORY	Kempton Council Chambers - Clock Restoration Works	10,672	1,204	9,468 Budge	et c/fwd WIP \$726.5	
DEVELOPMENT	Kempton Council Chambers - Office Furniture & Equipment	5,000	6,666	-1,666		

N		BUDGET \$	EXPENDITURE \$	BALANCE \$	COMMENTS	COMPLETION DEADLINE
		15,672	7,870	7,802		
REGULATORY	Water Bottle Refill Stations	7,980	0	7,980	Budget c/f	
- PUBLIC HEALTH		7,980	0	7,980		
REGULATORY	Nil	3)				
- ANIMAL CONTROL		0	0	0		
ENVIRONMENTAL	Oatlands Aquatic Centre - Electric Vehicle Charge Station	40,500	40,500	0	ChargeSmart Grant	
SUSTAINABILITY		40,500	40,500	0		
COMMUNITY						
COMMUNITY HEALTH	Nil	Y <u>w</u>			i	
& WELLBEING		0	0	0		

, to at ou depten		BUDGET \$	EXPENDITURE \$	BALANCE \$	COMMENTS	COMPLETION DEADLINE
RECREATION	Recreation Committee	20,791	0	20,791		
	Bagdad - Bagdad Community Club (Precinct Plan)	25,000	16,860	8,140 Budg	get c/f WIP \$14,160	
	Bagdad - Bagdad Community Club (Repair of Oval)	20,000	17,042	2,958		
	Bagdad - Iden Road Park Development	75,000	0	75,000		
	Campania - Recreation Ground Drainage	25,000	36,904	-11,904		
	Campania - Public Open Space dev (Justitia Park)	6,375	0	6,375 Budg	get c/f	
	Kempton - Off-lead Dog Park	60,331	4,609	55,722 LRCI	Phase 3 \$43,125 WIP \$3,915	30 June 2023
	Kempton - Recreation Ground (Hot Water System)	4,209	4,209	0 From	Committee Budget	
	Kempton - Recreation Ground (Lighting)	16,000	0	16,000 Budg	get c/f	
	Kempton - Recreation Ground (Site Dev and Play Equipment)	24,250	0	24,250 Budg	get c/f	
	Kempton - Recreation Ground (Irrigation)	60,000	0	60,000		
	Kempton - Skate Park (Council Commitment)	5,000	13,667	-8,667 WIP	\$11,364.23	
	Mt Pleasant Rec Ground - Building Improvements	259,000	4,640	254,360 Depa	artment of Communities Grant	31 December 2023
	Oatlands - Aquatic Centre (New Pool) - WIP prior to 2020/21	941,987	941,987	0 WIP	\$941,987	
	Oatlands - Aquatic Centre (New Pool) - Construction	9,678,126	8,250,752	1,427,374 WIP	\$6,519,656	
	Oatlands - Aquatic Centre (Gymnasium Equipment)	15,000	592.35	14,408		
	Oatlands - Callington Park (Lighting & Surveillance)	14,000	0	14,000		
	Oatlands - Callington Park Toilet	140,000	0	140,000		
	Oatlands - Community Hall (Maintenance Program)	51,300	0	51,300 Budg	get c/f	
	Oatlands - Midlands Community Centre (External Painting - Front of Building)	5,000	0	5,000		
	Oatlands - Midlands Community Centre (Roof & Insulation)	39,000	10,783	28,217 Budg	get c/f WIP \$468	
	Tunbridge - Park Gates	3,040	3,040	0 Budg	get c/fwd	
	4	11,441,369	9,305,085	2,150,107		
ACCESS	All Buildings (Priority Approach)	50,000	0	50,000 Budg	get c/f	
	Tunbridge Community Club (SMC Contribution Accessible Toilets)	20,000	200	19,800 Budg	get c/f WIP \$200	
		70,000	200	69,800		

		BUDGET \$	EXPENDITURE \$	BALANCE \$	COMMENTS	COMPLETION DEADLINE
CAPACITY &	Campania - Bush Reserve / Cemetery	300,000	23,765	276,235 WIP \$	14,817	
BUSTAINABLILITY	Kempton - Carriage Shed - Toilets	15,000	0	15,000		
	Oatlands - Community Shed (Shipping Container)	6,600	6,602	-2 Men's	Shed Grant	
	Oatlands - Church Street Sub-Division	0	34,911	-34,911 WIP \$	32,471 (Offset by sale of properties)
	Oatlands - Stanley Street Master Plan	20,000	0	20,000 Budge	et c/f	
	Oatlands - Structure Plan	25,000	34,155	-9,155 \$25K	Budget c/fwd WIP \$23,203	
		366,600	99,433	267,167		
SAFETY	SMC Flood Mapping Project (subject to external Grant Funding)	40,000	Ō	40,000		
		40,000	0	40,000		
RGANISATION						
USTAINABILITY	Oatlands - Council Chambers - Internal Toilets Upgrade	100,000	1,537	98,463 Budge	et c/fwd WIP \$1538	
	Oatlands - Council Chambers - Damp Issues & Stonemasonry	15,000	0	15,000 Budge	et c/fwd	
	Oatlands - Council Chambers - Works Office (floor coverings)	5,000	0	5,000 Budge	et c/fwd	
	Oatlands - Town Hall (General - Incl. Office Equip/Furniture)	5,000	1,250	3,750		
	Computer System (Hardware / Software) - includes CISCO 3 yrs	50,000	1,565	48,435		
	Ipads (2) (Animal & Building Control)	4,000	0	4,000		
	New Server - New Domain Controller/Main Server	20,000	13,786	6,214		
	Municipal Revaluation	0	40,250	-40,250 \$64,40	00 paid in 2021-22	
		199,000	58,387	140,613		

		BUDGET \$	EXPENDITURE \$	BALANCE \$	COMMENTS	COMPLETION DEADLINE
VORKS	Kempton Depot - Perimeter Fencing	25,000	0	25,000		
	Kempton Depot - Property Purchase (Year 4/4 Budget of \$180K)	45,000	45,000	0 Total F	Project Cost - to be funded ov	er 4 yrs (Yr 4 - \$45K)
	Kempton Depot - Storage Lockers	2,000	0	2,000 Budge	t c/fwd	
	Oatlands Depot - General repairs & alterations	28,000	0	28,000 Budge	t c/fwd	
	Minor Plant Purchases	9,500	1,735	7,765		
	Second Hand MISU Screening Bucket	0	12,000	-12,000		
	Radio System	3,000	0	3,000		
	Plant Replacement Program					
	Heavy Vehicles	714,199	144,167	570,032		
	Light Vehicles	354,086	76,763	277,323		
	(Trade Allowance - \$218K & \$229)	_				
		1,180,785	279,666	901,119		
	GRAND TOTALS	19,805,060	10,684,234	9,134,649		

CASH FLOW 2022/2023	INFLOWS (OUTFLOWS) Jul 2022 \$	INFLOWS (OUTFLOWS) Aug 2022 \$	INFLOWS (OUTFLOWS) Sept 2022 \$	INFLOWS (OUTFLOWS) (Year to Date) \$
Cash flows from operating activities				
Payments		7004-0400-04049-7	989 SECON SECONO	199 2000 WEST
Employee costs	(280,887)	(470,851)	(307,392)	(1,059,130)
Materials and contracts	(372,338)	(282,093)	(259,278)	(913,709)
Interest	(3,244)	0	0	(3,244)
Other	(48,103)	(68,139)	(128,628)	(244,870)
	(704,572)	(821,083)	(695,298)	(2,220,953)
Receipts	00.404	4 757 504	4 470 704	0.004.740
Rates	90,401	1,757,594	1,473,724	3,321,719
User charges	94,343	417,276	1,595,316	2,106,935
Interest received	2,867	78,065	27,557	108,489
Subsidies	0	0	0	0
Other revenue grants	0	304,265	52,500	356,765
GST Refunds from ATO	0	0	0	0
Other	(36,958)	(97,132)	80,168	(53,922)
<u></u>	150,654	2,460,067	3,229,265	5,839,986
Net cash from operating activities	(553,918)	1,638,984	2,533,967	3,619,033
Cash flows from investing activities Payments for property, plant & equipment	(198,831)	(1,065,572)	(1,103,032)	(2,367,436)
Proceeds from sale of property, plant &	134	64.050	33	0 54,416
equipment Proceeds from Capital grants	208.968	54,250 77,600	665,531	952.099
Proceeds from Investments		77,600		952,099
Repayment of Investments	0	200,000	0	200,000
Net cash used in investing activities	10,270	(733,722)	(437,469)	(1,160,921)
Cash flows from financing activities Repayment of borrowings Proceeds from borrowings	(7,965)	0	0	(7,965) 0
Net cash from (used in) financing				
activities	(7,965)	0	0	(7,965)
Net increase/(decrease) in cash held	(551,613)	905,262	2,096,498	2,450,148
Cash at beginning of reporting period	14,355,848	13,804,235	14,709,497	14,355,848
Cash at end of reporting period	13,804,235	14,709,497	16,805,995	16,805,995

SOUTHERN MIDLANDS COUNCIL SUMMARY OF RATES AND CHARGES LEVIED, REMITTED AND COLLECTED							
	This Financial Year 11th October 2022		Last Financial Year 11th October 2021				
Arrears brought forward as at July 1		\$	414,040.53		\$	434,414.30	
ADD current rates and charges levied ADD current interest and penalty		\$	6,292,984.13 21,834.83		\$	5,946,701.12 22,112.62	
TOTAL rates and charges demanded	100.00%	\$	6,728,859.49	100.00%	\$	6,403,228.04	
LESS rates and charges collected LESS pensioner remissions LESS other remissions and refunds LESS discounts	46.52% 3.97% -0.09% 0.53%	\$ -\$	3,130,325.51 267,033.07 5,752.00 35,964.33	45.77% 3.89% 0.00% 0.54%	\$	2,931,039.20 249,025.97 151.34 34,713.15	
TOTAL rates and charges collected and remitted	50.94%	\$	3,427,570.91	50.21%	\$	3,214,929.66	
UNPAID RATES AND CHARGES	49.06%	\$	3,301,288.58	49.79%	\$	3,188,298.38	

17.3.2 Monthly Oatlands Aquatic Centre Capital Expenditure Report

(Period ending 30 September 2022)

AUTHOR: FINANCE OFFICER (MANDY BURBURY)

DATE: 17 OCTOBER 2022

ISSUE

Provide the capital expenditure report for the Oatlands Aquatic Centre to 30th September 2022.

DETAIL

The enclosed Report includes all capital expenditure relating to the Oatlands Aquatic Centre prior to 2020/2021, and budget and expenditure for 2020/2021 and 2021/2022.

RECOMMENDATION

THAT the Financial Report be received and the information noted.

DECISION		
Councillor	Vote FOR	Vote AGAINST
Mayor A O Green		
Deputy Mayor E Batt		
Clr A Bantick		
Clr A E Bisdee OAM		
Clr K Dudgeon		
Clr D F Fish		
Clr R McDougall		

OATLANDS AQUATIC CENTRE CAPITAL EXPENDITURE RECONCILIATION AS AT 30 SEPTEMBER 2022

——————————————————————————————————————	BUDGET \$	EXPENDITURE \$	BALANCE \$	COMMENTS
Total Expenditure to 30 September 2022		9,359,646		
Council Labour & On-costs		5,255		
Materials - Council		195		
External Plant Hire - Council		6,217		
SMC Planing / Building Permits		6,495		
SMC Planing / Building Permits - June 2020		6,868		
SMC - Other Contractor Costs		901		
August 2012 - Purchase of 70 High Street, Oatlands		166,908		Total Cost (includes legals etc.) Gov't Land Value - \$23,000
Bzowy Architecture & Other Consultants				
2016/17		27,056		Best described as Project Revival
Contract No 1 (part of \$107,660)		16,227		
2017/18				
Contract No 1 (part of \$107,660)		92,471		Includes Disbursements of \$1,038
Other Costs - Variations & Redesign		63,579		Additional Floor / Redesign etc.
Bio-Energy (review & assessment)		24,867		
Appeal Costs		140,153		Various
2018/19				
Bzowy - Other Costs - Variations & Redesign		108,611		Includes Survey & Legal
Engagement Agreements		21,470		
Formal Contract - Tenders / Design etc (part of \$379,960)		265,905		

2019/20 Bzowy - Other Costs - Variations & Redesign Bzowy - Formal Contract - Tenders / Design etc (part of \$379,960) Building Surveying Communications (Nylander) Legal (BMB)				96,779 39,921 350 180 18,488			Includes Survey & Legal
Construction Phase (to date) - July 2020 - to 30	Septembe	r 2022					
Legal (BMB)		0		15,996		-15,996	
Construction Contract (Vos) Consultants Fees (SMG) Furniture, Fittings and Equipment (SMG) Principal Supplied Goods (SMG) Principal Works (SMC) Contingency Sum (SMG) Demolishion of CT Fish Building Construction of Waste Water Holding Facility		7,783,604 581,712 50,000 62,284 300,000 400,000 10,000 490,526		6,962,833 567,373 22,627 2,284 285,957 13,777 24,673 355,232		820,771 14,339 27,373 60,000 14,043 386,223 -14,673 135,294	12 progress claims (work to 12.08.22) Budget includes Grant (\$298,526)
Construction Budget and Expenditure	\$	9,678,126	\$	8,250,752	\$	1,427,374	
Total Expenditure to 30 September 2022			\$	9,359,646			
Reconciliation to Capital Expenditure Report Work in Progress (expenses 2020/21 expenditure 2021/22 expenditure 2022/23 expenditure Expenditure as per Capital E add purchase of 70 High Str	xpenditure	400000000000000000000000000000000000000	1,741,641 4,810,340 1,698,770	941,987 8,250,752 166,908	1 2		
add pulchase of 70 mgh still	561		\$	9,359,646			

17.3.3 University of Tasmania (UTAS) – 16 Church Street, Oatlands (Council Owned Property - Long-Term Property Lease with UTAS)

Author: GENERAL MANAGER (TIM KIRKWOOD)

Date: 21 OCTOBER 2022

ISSUE

Council to approve a refund/remission of General Rates paid by the University of Tasmania on the Council owned property at 16 Church Street, Oatlands.

BACKGROUND

16 Church Street, Oatlands is a Council owned property.

In September 2003, Council entered into a long-term lease (25 years) with the University of Tasmania as part of establishing a Rural Health Teaching Site at Oatlands. The planned use of the property was to accommodate UTAS students with a focus on increasing the number of medical and allied health professionals practising in rural areas.

In terms of rental, a bulk sum was paid upon execution of the Lease in September 2003.

DETAIL

Whilst the Lease stipulates that the University must pay all assessments, charges, levies, outgoings, rates and taxes charged upon the land, Council resolved that it would consider a request to remit the General Rate each year upon receipt of a written request and confirmation that the property was being used for the planned purpose.

A remission of the General Rate was granted for the period commencing 2004/2005 and this continued through to 2017/2018.

In following years, due to a change in personnel at UTAS, the total Rates and Chares have been paid on the property without submitting a request for a remission of the General Rate component.

This matter has arisen due to recent discussions regarding the proposed development of two Accommodation Units at the rear of 16 Church Street, Oatlands.

Note: UTAS has confirmed that the property has continued to be used for the planned purpose (i.e. accommodation of students) in the period 2018/19 to date.

Human Resources & Financial Implications – The following details the General Rate component for the respective years:

General Rate	Financial Year
2018/19	\$805.13
2019/20	\$852.67
2020/21	\$852.67
2021/22	\$879.45
2022/23	\$813.69
Total	\$4203.61

Community Consultation & Public Relations Implications – N/A.

Priority - Implementation Time Frame – Policy position.

RECOMMENDATION

THAT, in accordance with the Lease Agreement, and recognising that the University of Tasmania has confirmed that the property has (and is) being used to accommodate UTAS students based at the Midlands Multi-Purpose Health Centre, Council approve a remission of the General Rate levied for the years 2018/19 through to 2022/23 (as detailed above – total of \$4,203.61.

DECISION

DECISION		
Councillor	Vote FOR	Vote AGAINST
Mayor A O Green		
Deputy Mayor E Batt		
Clr A Bantick		
Clr A E Bisdee OAM		
Clr K Dudgeon		
Clr D F Fish		
Clr R McDougall		

18. MUNICIPAL SEAL

18.1 Municipal Seal – Formal Signing/Sealing of the Deed of Variation for the Oatlands Aquatic Centre Grant Funds from the State Government

AUTHOR: DEPUTY GENERAL MANAGER (ANDREW BENSON)

DATE: 19 OCTOBER 2022

Attachment(s):

Grant Deed of Variation - Oatlands Aquatic Centre Construction

ISSUE

Signing and Sealing the Deed of Variation, being the extension of time for the project completion and acquittal of the State Government's \$2 million dollar contribution to the construction of the Oatlands Aquatic Centre project.

BACKGROUND

The delay in completion of the project is an issue that has been significantly impacted upon by the COVID-19 outbreak. The Contractor, Vos Constructions Pty Ltd have had to deal with major supply chain and labour supply issues, in part complicated by the heavy investment that both the Australian Government and the Tasmanian Governments made during that time to stimulate the construction industry to support the regrowth of the economy. Added to that is the relatively remote position of Oatlands as the construction location. It has been a constant challenge for the Contractor and for the project management in general.

DETAIL

The Grant Deed between the Crown in Right Tasmania (represented by the Department of Premier and Cabinet) and Southern Midlands Council for \$2 million dollars towards the construction of the Oatlands Aquatic Centre.

Following discussions with Sport and Recreation the Grant Deed has been varied by this Deed of Variation to vary the date of completion of the Approved Purpose to the 31st March 2023, with the final report and associated acquittal for the grant being now due on 31st May 2023

The following is specific to the project:

Grant Body

Department of Premier and Cabinet

Program

Communities Sport & Recreation Tasmania

Approved Purpose

Construction of an indoor Aquatic Centre

Grant Amount

The grant amount is for \$2 million

SMC Project Manager

Andrew Benson

Previous Grant Variations

- The First Deed of Variation between the Grantor and the recipient was dated 29 June 2018.
- The Second Deed of Variation between the Grantor and the recipient was dated 16 December 2019.

The Third Deed of Variation Requirements (this Agreement):

1. The Date for the completion of the Approved Purpose referred to in Item 9 (clause 4.5 – Completion Date) is deleted and replaced with:

"31 March 2023"

2. The reporting requirements referred to in Item 11 (Clause 7.2) of the Grant Deed is deleted and replaced with:

"Final report: a report due no later than 31 May 2023 including:

- A final report that details completion towards carrying out of the Approved Purpose;
- An income and expenditure statement with respect to the Approved Purpose;
- · A signed acquittal declaration; and
- A copy of the organisation's audited financials including an audited statement against the Grant Funds."

Human Resources & Financial Implications

As detailed within the Grant Deed. The extension of time by the Contractor and the financial implications are under discussion and a final position will be agreed following Practical Completion of the project. Until that time matters remain fluid.

RECOMMENDATION

THAT Council Sign and Seal the Grant Deed of Variation for the Oatlands Aquatic Centre construction funding grant, between the Crown (Department of Premier and Cabinet) and Southern Midlands Council.

DECISION		
Councillor	Vote FOR	Vote AGAINST
Mayor A O Green		
Deputy Mayor E Batt		
Clr A Bantick		
Clr A E Bisdee OAM		
Clr K Dudgeon		
Clr D F Fish		
Clr R McDougall		

19. CONSIDERATION OF SUPPLEMENTARY ITEMS TO THE AGENDA

RECOMMENDATION

THAT in accordance with Regulation 15 of the Local Government (Meeting Procedures) Regulations 2015, the following items are to be dealt with in Closed Session.

Matter	Local Government (Meeting Procedures) Regulations 2015 Reference
Closed Council Minutes - Confirmation	15(2)
Applications for Leave of Absence	15(2)(h)
Audit Panel Minutes	15(2)
Tender – Annual Road Stabilisation Program	15(2)(b)
Medical Services - Property Matter	15(2)(e)(ii)

DECISION		
Councillor	Vote FOR	Vote AGAINST
Mayor A O Green		
Deputy Mayor E Batt		
Clr A Bantick		
Clr A E Bisdee OAM		
Clr K Dudgeon		
Clr D F Fish		
Clr R McDougall		

RECOMMENDATION

THAT in accordance with Regulation 15(2) of the *Local Government (Meeting Procedures) Regulations 2015*, Council move into Closed Session and the meeting be closed to members of the public.

DECISION (MUST BE BY ABSOLUTE MAJORITY)							
Councillor	Vote FOR	Vote AGAINST					
Mayor A O Green							
Deputy Mayor E Batt							
Clr A Bantick							
Clr A E Bisdee OAM							
Clr K Dudgeon							
Clr D F Fish							
Clr R McDougall							

CLOSED COUNCIL AGENDA

20.	BUSINESS IN "CLOSED SESSION"
20.1	Closed Council Minutes - Confirmation
20.2	Applications for Leave of Absence
20.3	Audit Panel Minutes
20.3.1	Receipt of Minutes
20.3.2	Endorsement of Recommendations
20.4	Tender – Annual Road Stabilisation Program

Medical Services – Property Matter

RECOMMENDATION

20.5

THAT Council move out of "Closed Session".

DECISION			
Councillor	Vote FOR	Vote AGAINST	
Mayor A O Green			
Deputy Mayor E Batt			
Clr A Bantick			
CIr A E Bisdee OAM			
Clr K Dudgeon			
Clr D F Fish			
Clr R McDougall			

OPEN COUNCIL AGENDA

21. CLOSURE